Fiscal Year 2019

A Current Look at Georgia Public Libraries and GPLS



June 2021

Contents

•	Introduction from State Librarian	3
•	Georgia Library Laws	4
•	Value of Public Library Services	5
•	State Funding for Georgia Public Libraries	6-10
•	Local Funding for Georgia Public Libraries	11-14
•	Local and State Funding Ratios	15-16
•	State and Local Funding for Library Facilities	17-18
•	Library Cards and Circulation	19-25
•	Resource Sharing – Interlibrary Loans and Courier Service	26-27
•	Public Access Computers in Georgia Public Libraries	28-32
•	Public Service Hours	23-35
•	Library Collections and Expenditures	36-45
•	Expenditures of Georgia Public Libraries	46-52
•	GPLS and Key Services for Georgia Public Libraries	53-54
•	GPLS Expenditures and Staffing	55
•	GPLS Recent Benchmarks and Milestones	56-59
•	Data Sources	60



Georgia's 62 Public Library Systems



In FY2019, Fitzgerald-Ben Hill County Public Library joined the Coastal Plain Regional System (with the state going from 63 to 62 systems), and Atlanta-Fulton County Public Library was renamed the Fulton County Library System.



The 2019 edition of "A Current Look at Georgia's Public Libraries and GPLS" is now available, offering a detailed examination of the statistical data that describes the operations, funding, and usage of the over 400 public library facilities throughout our state. This report highlights the value of each of these libraries and the services and programs they offer in every county in Georgia through what is now 62 public library systems as Fitzgerald-Ben Hill County Public Library joined the Coastal Plain Regional System during FY2019. Also of note is that the Atlanta-Fulton County Public Library name was changed to the Fulton County Library System.

This report offers statistical data and analysis of Fiscal Year 2019, which began July 1, 2018, and ended June 30, 2019. Each of the 62 public library systems submits an annual report to GPLS; these annual reports provide the data utilized in the preparation of "A Current Look." Our aggregate data was submitted, as required, to the federal Institute for Museum and Library Services (IMLS) in spring 2020 for inclusion in the national Public Libraries Survey, which provides a national view of public library facilities, services, and funding.

"A Current Look" provides data in ways we hope are useful to those who fund, support, and use public libraries in Georgia. Georgia libraries are valuable to the community, evidenced by the over 26 million in-person visits to the libraries during the year, over 67 million library website visits, and the 2.5 million in attendance at library programs. For the third year in a row, over 40% of Georgians own library cards! Despite ranking 49th in total per capita funding nationally, Georgia's libraries continue to offer an impressive array of programs and services that support education at all levels, economic and workforce development, and the informational and recreational needs of Georgians across the state.

We offer sincere appreciation to the community leaders, trustees, administrators, and funders at the state and local level. Your support makes possible the services Georgia's public libraries deliver to every community.

This report and previous editions of "A Current Look" may be accessed on our website at www.georgialibraries.org/statistics/.

Julie Walker

State Librarian | Associate Vice Chancellor for Libraries

Georgia Public Library Service | University System of Georgia 2872 Woodcock Boulevard, Suite 250 | Atlanta GA 30341 (404) 406-4519 | jwalker@georgiallibraries.org

Empowering libraries to improve the lives of all Georgians



Georgia Library Laws

- By statutory authority, Georgia Public Library Service, as a unit of the Board of Regents of the University System of Georgia, gives aid, counsel and advice to all libraries in Georgia and works in a limited supervisory capacity with the 62 public library systems.
- OCGA § 20-5-2 (a) states that the agency "... shall give aid, advice and counsel to all libraries" and "shall exercise supervision over all public libraries and endeavor to improve libraries already established."
- OCGA § 20-2-305 (a) states that the agency "... shall annually determine and request of the General Assembly the amount of funds needed for county and regional public libraries" and that "Public Library funds shall be apportioned to county and regional public libraries in proportion to the area and population to be served by such libraries . .."
- Public library systems in Georgia are either single-county or multiple-county, based on the individual participating agreements. There
 are currently 34 multiple-county (regional) public library systems and 28 single-county public library systems. OCGA § 20-5-41 places
 authority of single-county library systems with the county board of trustees and places authority of multiple-county library systems with
 the regional board of trustees.
- While GPLS strongly supports efficiency and economy in the operation of public library systems, it realizes that local preferences, history and political realities drive the decisions of how public libraries are configured and aligned. It is the role of GPLS to advocate for strong, fiscally sound and viable public libraries.
- Georgia statutes related to public libraries may be found at www.georgialibraries.org/library-laws/



Value of Public Library Services

If a **family of four** borrows two hardcover books, two e-books, and two DVDs each month, attends one program per quarter, and annually takes advantage of the museum and attraction passes available at every public library in the state, that family would **save more than \$1,885 every year** over the cost of buying those materials and tickets individually. *In addition, there is the value of public-access Internet, job skills training, homework help, and dozens of other services that Georgia libraries routinely provide free of charge!*

- 2 hardcover books per month for a year
 - The average book costs \$26.00.
 - This saved the family of four a total of \$624.
- 2 e-books per month for a year
 - The average eBook consumer cost is \$12.77.
 - This saved the family of four a total of \$306.
- 2 DVDs per month for a year
 - The average DVD costs \$15.00.
 - This saved the family of four a total of \$360.
- 1 library program per quarter
 - The average cost of a movie ticket is \$9.16.
 - This saved the family of four a total of \$147.
- 1 time per year using the Passes from the Breman Museum, Center for Puppetry Arts, Chattahoochee Nature Center, Georgia State Parks and Historic Sites, Go Fish Education Center, Macon Museums, and the Michael C. Carlos Museum. This saved the family of four a total of \$448.

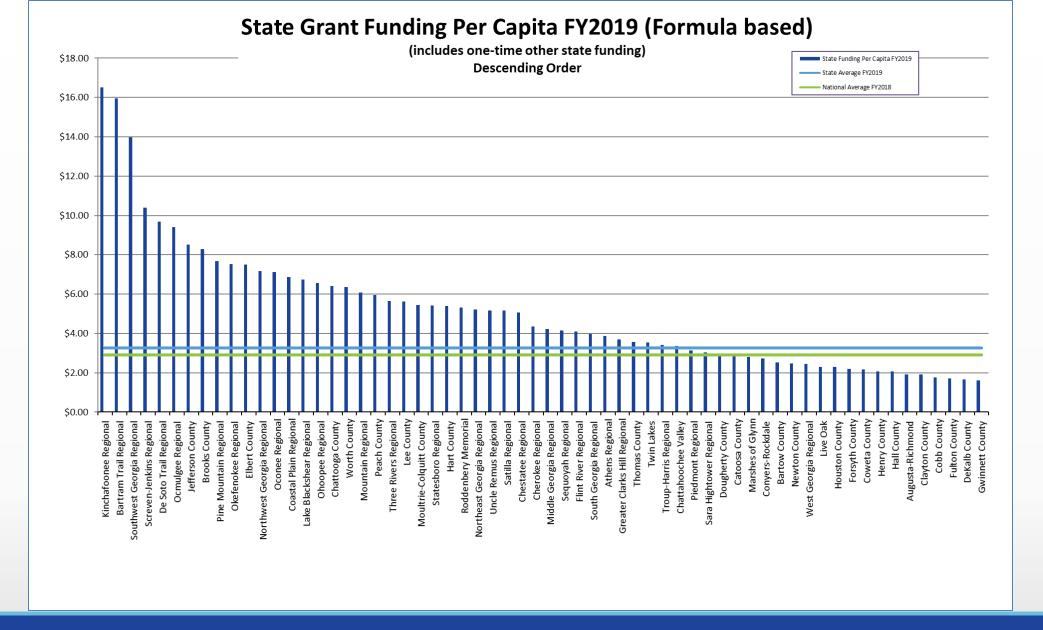
In 2019, the value of public library services is more than \$1885 for just these services!



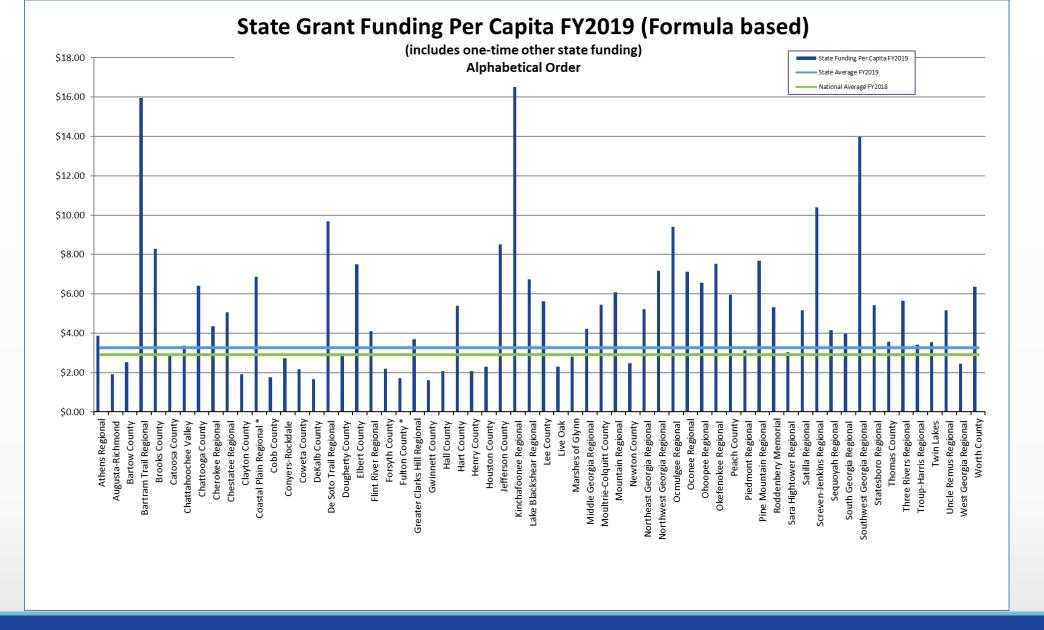
State Grant Funding for Public Libraries

- By state law OCGA § 20-5-3, state grant funding is apportioned by formula to the library systems on the basis of population and geography (http://www.georgialibraries.org/lib/library_laws/OCGA - 20-5-3.pdf).
- State grant funding is provided for professional salaries, library materials, operational support, libraries for the blind and physically handicapped, and, by grant award, for capital improvement.
- Georgia is the only state that provides grants that are specifically designated for the salaries of professional librarians, thus ensuring that each system is administered and led by licensed librarians.
- In FY2018, Georgia ranked 10th in the nation in terms of state funding per capita for public libraries, at \$3.12 while the national average was \$2.90.
- Even with the significant funding provided by the state, in FY2018, Georgia ranked 49th among the states in terms of **total** per capita funding of public libraries at \$18.85. The national average for **total** per capita funding was \$40.75. Note that FY2018 is the most recent year for which IMLS has published national data tables.
- In FY2019, Georgia's per capita state funding was \$3.26.











State Grant Funding per Capita

(Formula based) **System Detail FY2017-19**

		2017			2018			2019	
Library System	Population	Total State Funding	Per Capita	Population	Total State Funding	Per Capita		Total State Funding	Per Capita
Athens Regional	228,317		\$ 4.14	230,417		\$ 4.41	232,589	\$ 901,180	\$ 3.8
Augusta-Richmond	205,246	521,323	2.54	206,057	489,951	2.38	206,620	396,428	1.3
Bartow County	105,603	259,272	2.46	106,686	267,862	2.51	107,725	270,822	2.
Bartram Trail Regional	33,464	333,615	9.97	33,510	383,014	11.43	33,522	534,838	15.9
Brooks County	15,413		7.97	15,387	152,689	9.92	15,337	127,103	8.
Catoosa County	67,733	183,849	2.71	68,338	192,864	2.82	68,911	194,557	2.8
Chattahoochee Valley	236,833	726,793	3.07	238,497	759,662	3.19	239,915	803,879	3.
Chattooga County	25,204		5.31	25,220		5.58	25,222	161,543	6.
Cherokee Regional	85,839		3.78	86,122		5.00	86,315	376,761	4.
Chestatee Regional	56,899		4.77	57,723	269,850	4.67	58,557	295,796	5.
Clayton County	275,079		2.00	277,793	554,338	2.00	280,140	536,152	1.
Coastal Plain Regional *	95,314		6.65	95,652	681,466	7.12	113,957	783,039	6.
Cobb County	754,461		1.64	763,778		1.70	772,544	1,359,732	1.
Conyers-Rockdale	91,679		2.60	92,869	244,763	2.64	94,077	257,253	2.
Coweta County	144,098		2.09	146,828		2.15	149,702	325,345	2.
DeKalb County	739,002		1.51	745,417	1,252,547	1.68	750,778	1,249,332	1.
De Soto Trail Regional	36,690		10.21	36,630	347,772	9.49	36,541	353,928	9.
Dougherty County	93,315		2.61	93,401	254,178	2.72	93,393	267,189	2.
Elbert County	19,474		6.53	19,443	140,475	7.22	19,393	145,481	7.
Fitzgerald-Ben Hill County	17,868		6.92	17,956	131,836	7.34	070		
Flint River Regional	266,576		3.79	268,647	1,016,471	3.78	270,709	1,112,491	4.
Forsyth County*	222,640		1.88	229,449		2.08	237,439	521,154	2.
Fulton County	1,052,908		1.56	1,070,062	1,747,051	1.63	1,087,425	1,864,668	1.
Greater Clarks Hill Regional	185,410		3.43	188,851	681,078	3.61	192,599	713,573	3.1
Gwinnett County	930,553		1.51	948,365	1,462,920	1.54	966,881	1,555,453	1.0
Hall County Hart County	200,560		1.97	203,764		2.14 5.27	207,116	426,503	2.0
Henry County	25,809 228,179		5.57 2.08	25,900 232,442		1.95	25,967 237,005	140,365 488,296	2.0
Houston County	156,768		2.08	159,046		2.48	161,245	368,858	2.0
Jefferson County	16,251		7.55	16,234	169,240	10.43	16,212	138,089	8.9
Kinchafoonee Regional	30,161		14.26	29,983	417,539	13.93	29,784	491,482	16.5
Lake Blackshear Regional	73,833		6.78	73,768		6.70	73,643	496,607	6.7
Lee County	31,155		4.46	31,676		4.76	32,226	181,413	5.6
Live Oak	419,173		2.03	424,710		2.27	429,993	987,190	2.3
Marshes of Glynn	85,202		2.70	86,126		3.42	87,023	244,409	2.5
	229,977		4.02	230,542		4.15		977,489	4.3
Middle Georgia Regional Moultrie-Colquitt County	48,195		3.31	48,675	957,010 169,444	3.48	230,861 49,120	266,881	5.
Mountain Regional	57,399		6.26	57,725	334,896	5.80	58,034	353,068	6.
Newton County	110,493		2.38	112,505		2.40	114,680	282,648	2.4
Northeast Georgia Regional	116,091		4.73	116,860	572,950	4.90	117,638	613,448	5.3
Northwest Georgia Regional	203,860		3.03	205,333	655,130	3.19	206,617	1,482,859	7.
Ocmulgee Regional	79,044		8.78	79,057	666,978	8.44	79,035	742,439	9.3
Oconee Regional	89,431		6.79	89,725	637,758	7.11	89,970	639,683	7.
Ohoopee Regional	78,863		6.30	79,373		6.60	79,829	523,960	6.5
Okefenokee Regional	93,448		8.02	94,036		6.85	94,603	711,120	7.
Peach County	27,413		4.39	27,513		5.18	27,562	163,886	5.9
Piedmont Regional	164,982		3.05	168,500	518,931	3.08	172,304	541,036	3.
Pine Mountain Regional	62,378		7.38	62,293	478,196	7.68	62,140	476,446	7.
Roddenbery Memorial	26,110		4.77	26,318		5.75	26,509	141,152	5.
Sara Hightower Regional	139,835		2.94	140,543	402,857	2.87	141,132	427,132	3.
Satilla Regional	52.984		4.94	53,352	270,214	5.06	53,699	277,064	5.
Screven-Jenkins Regional	23,609		9.60	23,634	240,616	10.18	23,633	245,582	10.
Sequoyah Regional	307,437		2.44	313,479	790,312	2.52	320,017	1,330,797	4.
South Georgia Regional	134,269		3.57	135,991	498,270	3.66	137,666	546,719	3.
Southwest Georgia Regional	42,653		10.65	42,757	523,966	12.25	42,818	597,849	13.
Statesboro Regional	158,190		5.29	160,486	856,997	5.34	162,951	881,457	5.
Thomas County	46,166		3.39	46,490		3.59	46,779	166,616	3.
Three Rivers Regional	149,121		5.39	150,468		5.57	151,750	857,679	5.
Troup-Harris Regional	106,324		3.27	107,476		3.39	108,684	371,302	3.
Twin Lakes	46,875		3.38	47,084		4.78	47,285	167,444	3.
Uncle Remus Regional	171,443		6.28	173,377	949,150	5.47	175,404	905,683	5.
West Georgia Regional	467,577		2.56	475,537	1,593,101	3.35	483,794	1,189,886	2.
Worth County	21,181		6.07	21,153	136,529	6.45	21,104	134,349	6.
Georgia State Totals	10,508,057			10,637,029		\$ 3.12	10,766,121		\$ 3.2

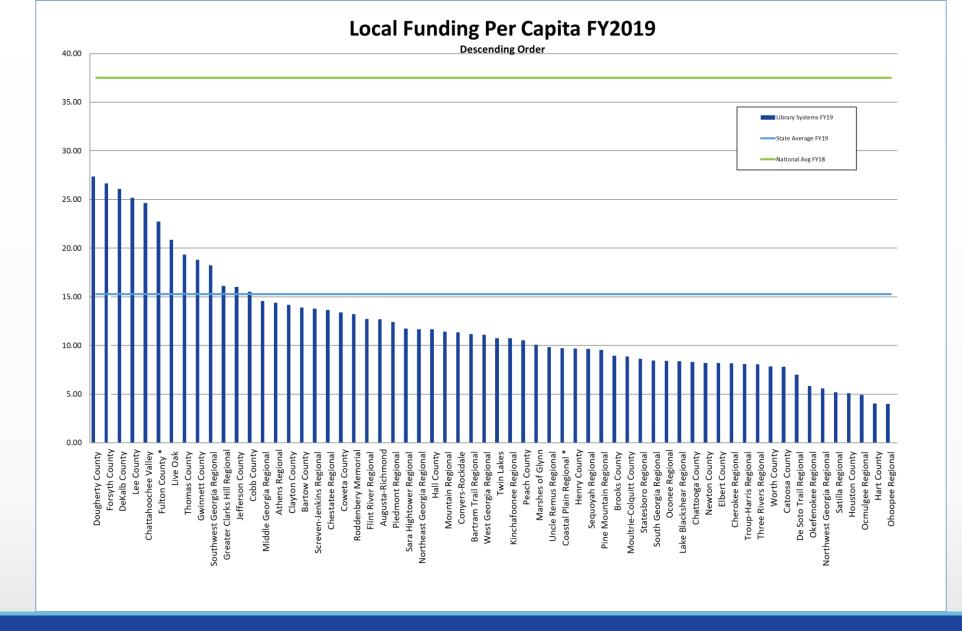
State Grant
Funding by
Category
(Formula based)
System Detail
FY2017-19

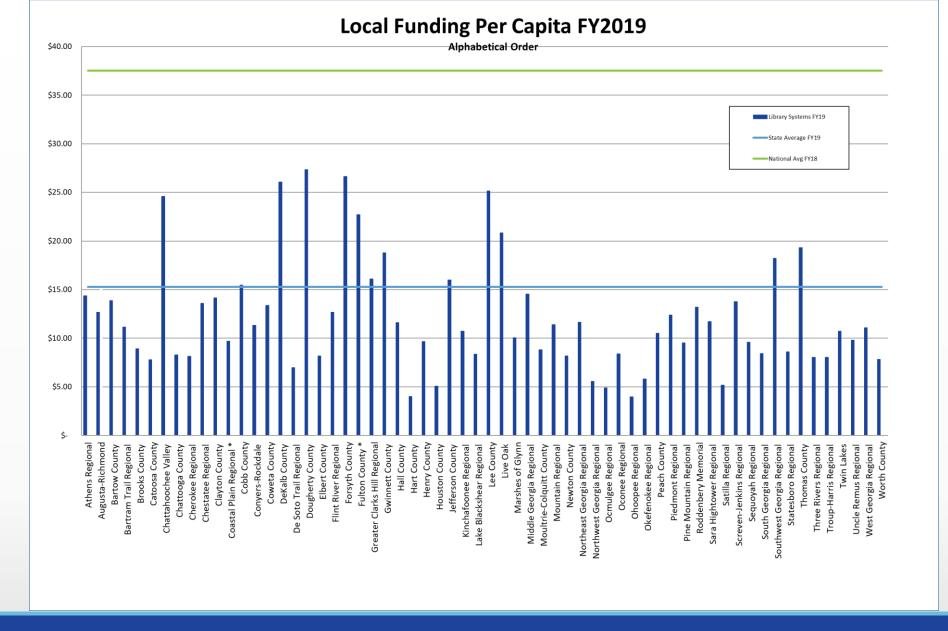
State Funds Used State Funds	ds Used for State Funds Used for Other Regular Operating Costs \$57,604 \$145,168 \$1,011,574 \$1,514 \$-\$1,514 \$-\$1,514 \$-\$1,514 \$-\$1,514 \$-\$1,514 \$-\$1,514 \$-\$1,514 \$-\$1,514 \$-\$1,514 \$-\$1,514 \$-\$1,514 \$-\$1,514 \$-\$1,514 \$-\$1,514 \$-\$1,514 \$-\$1,514 \$-\$1,514 \$-\$1,514 \$-\$1,514 \$-\$1,514 \$-\$1,514 \$-\$1,514 \$-\$1,514 \$-\$1,514 \$-\$1,514 \$-\$1,514 \$-\$1,514 \$-\$1,514 \$-\$1,514 \$-\$1,514 \$-\$1,514 \$-\$1,514 \$-\$1,514 \$-\$1,514 \$-\$1,514 \$-\$1,514 \$-\$1,514 \$-\$1,514 \$-\$1,514 \$-\$1,514 \$-\$1,514 \$-\$1,514 \$-\$1,514 \$-\$1,514 \$-\$1,514 \$-\$1,514 \$-\$1,514 \$-\$1,514 \$-\$1,514 \$-\$1,514 \$-\$1,514 \$-\$1,514 \$-\$1,514 \$-\$1,514 \$-\$1,514 \$-\$1,514 \$-\$1,514 \$-\$1,514 \$-\$1,514 \$-\$1,514 \$-\$1,514 \$-\$1,514 \$-\$1,514 \$-\$1,514 \$-\$1,514 \$-\$1,514 \$-\$1,514 \$-\$1,514 \$-\$1,514 \$-\$1,514 \$-\$1,514 \$-\$1,514 \$-\$1,514 \$-\$1,514 \$-\$1,514 \$-\$1,514 \$-\$1,514 \$-\$1,514 \$-\$1,514 \$-\$1,514 \$-\$1,514 \$-\$1,514 \$-\$1,514 \$-\$1,514 \$-\$1,514 \$-\$1,514 \$-\$1,514 \$-\$1,514 \$-\$1,514 \$-\$1,514 \$-\$1,514 \$-\$1,514 \$-\$1,514 \$-\$1,514 \$-\$1,514 \$-\$1,514 \$-\$1,514 \$-\$1,514 \$-\$1,514 \$-\$1,514 \$-\$1,514 \$-\$1,514 \$-\$1,514 \$-\$1,514 \$-\$1,514 \$-\$1,514 \$-\$1,514 \$-\$1,514 \$-\$1,514 \$-\$1,514 \$-\$1,514 \$-\$1,514 \$-\$1,514 \$-\$1,514 \$-\$1,514 \$-\$1,514 \$-\$1,514 \$-\$1,514 \$-\$1,514 \$-\$1,514 \$-\$1,514 \$-\$1,514 \$-\$1,514 \$-\$1,514 \$-\$1,514 \$-\$1,514 \$-\$1,514 \$-\$1,514 \$-\$1,514 \$-\$1,514 \$-\$1,514 \$-\$1,514 \$-\$1,514 \$-\$1,514 \$-\$1,514 \$-\$1,514 \$-\$1,514 \$-\$1,514 \$-\$1,514 \$-\$1,514 \$-\$1,514 \$-\$1,514 \$-\$1,514 \$-\$1,514 \$-\$1,514 \$-\$1,514 \$-\$1,514 \$-\$1,514 \$-\$1,514 \$-\$1,514 \$-\$1,514 \$-\$1,514 \$-\$1,514 \$-\$1,514 \$-\$1,514 \$-\$1,514 \$-\$1,514 \$-\$1,514 \$-\$1,514 \$-\$1,514 \$-\$1,514 \$-\$1,514 \$-\$1,514 \$-\$1,514 \$-\$1,514 \$-\$1,514 \$-\$1,514 \$-\$1,514 \$-\$1,514 \$-\$1,514 \$-\$1,514 \$-\$1,514 \$-\$1,514 \$-\$1,514 \$-\$1,514 \$-\$1,514 \$-\$1,514 \$-\$1,514 \$-\$1,514 \$-\$1,514 \$-\$1,514 \$-\$1,514 \$-\$1,514 \$-\$1,514 \$-\$1,514 \$-\$1,514 \$-\$1,514 \$-\$1,514 \$-\$1,514 \$-\$1,514 \$-\$1,514 \$-\$1,514 \$-\$1,514 \$-\$1,514 \$-\$1,514 \$-\$1,514 \$-\$1,514 \$-\$1,514 \$-\$1,514 \$-\$1,514 \$-\$1,514 \$-\$1,514 \$-\$1,514 \$-\$1,514 \$-\$1,514 \$-\$1,514 \$-\$1,514 \$-\$1,514 \$-\$1,514 \$-\$1,514 \$-\$1,514 \$-\$1,514 \$-\$1,514 \$-\$1,514 \$-\$1,514 \$-\$1,514 \$-\$1	unds Used for Ses of Books for Materials	State Funds Used Pr					2011									
Processor Proc	s of Books details for Other Regular Operating Costs S57,604 \$145,168 \$1,011,574 \$15,1514 - 379,795	ses of Books for Materials	State Funds Used Pr			State Funds Used	State Funds Used State Funds Used for State Funds Use										
State September Wage W	aterials Operating Costs Operations W \$57,604 \$145,168 \$1,011,574 51,514 - 379,795	Materials (
Attention Regions 900.246 \$191.644 \$57.811 \$22.06 \$80.070 \$890.020 \$27.240 \$27.040 \$27.040 \$27.040 \$27.040 \$27.040 \$27.040 \$27.040 \$27.040 \$27.040 \$27.040 \$27.040 \$27.040 \$27.040 \$27.040 \$27.040 \$27.040 \$27.040 \$27.040 \$27.040 \$27.040 \$27.040 \$27.040 \$27.040 \$27.040 \$27.040 \$27.040 \$27.040 \$27.040 \$27.040 \$27.040 \$27.040 \$27.040 \$27.040 \$27.040 \$27.040 \$27.040 \$27.040 \$27.040 \$27.040 \$27.040 \$27.040 \$27.040 \$27.040 \$27.040 \$27.040 \$27.040 \$27.040 \$27.040 \$27.040 \$27.040 \$27.040 \$27.040 \$27.040 \$27.040 \$27.040 \$27.040 \$27.040 \$27.040 \$27.040 \$27.040 \$27.040 \$27.040 \$27.040 \$27.040 \$27.040 \$27.040 \$27.040 \$27.040 \$27.040 \$27.040 \$27.040 \$27.040 \$27.040 \$27.040 \$27.040 \$27.040 \$27.040 \$27.040 \$27.040 \$27.040 \$27.040 \$27.040 \$27.040 \$27.040 \$27.040 \$27.040 \$27.040 \$27.040 \$27.040 \$27.040 \$27.040 \$27.040 \$27.040 \$27.040 \$27.040 \$27.040 \$27.040 \$27.040 \$27.040 \$27.040 \$27.040 \$27.040 \$27.040 \$27.040 \$27.040 \$27.040 \$27.040 \$27.040 \$27.040 \$27.040 \$27.040 \$27.040 \$27.040 \$27.040 \$27.040 \$27.040 \$27.040 \$27.040 \$27.040 \$27.040 \$27.040 \$27.040 \$27.040 \$27.040 \$27.040 \$27.040 \$27.040 \$27.040 \$27.040 \$27.040 \$27.040 \$27.040 \$27.040 \$27.040 \$27.040 \$27.040 \$27.040 \$27.040 \$27.040 \$27.040 \$27.040 \$27.040 \$27.040 \$27.040 \$27.040 \$27.040 \$27.040 \$27.040 \$27.040 \$27.040 \$27.040 \$27.040 \$27.040 \$27.040 \$27.040 \$27.040 \$27.040 \$27.040 \$27.040 \$27.040 \$27.040 \$27.040 \$27.040 \$27.040 \$27.040 \$27.040 \$27.040 \$27.040 \$27.040 \$27.040 \$27.040 \$27.040 \$27.040 \$27.040 \$27.040 \$27.040 \$27.040 \$27.040 \$27.040 \$27.040 \$27.040 \$27.040 \$27.040 \$27.040 \$27.040 \$27.040 \$27.040 \$27.040 \$27.040 \$27.040 \$27.040 \$27.040 \$27.040 \$27.040 \$27.040 \$27	\$57,604 \$145,168 \$1,011,574 51,514 - 379,795																
Figure Scriptor 196,000 196,000 196,000 196,000 196,000 196,000 196,000 196,000 196,000 196,000 196,000 196,000 196,000 196,000 196,000 196,000 196,000 196,000 196,000 196,000 196,000 196,000 196,000 196,000 196,000 196,000 196,000 196,000 196,000 196,000 196,000 196,000 196,000 196,000 196,000 196,000 196,000 196,000 196,000 196,000 196,000 196,000 196,000 196,000 196,000 196,000 196,000 196,000 196,000 196,000 196,000 196,000 196,000 196,000 196,000 196,000 196,000 196,000 196,000 196,000 196,000 196,000 196,000 196,000 196,000 196,000 196,000 196,000 196,000 196,000 196,000 196,000 196,000 196,000 196,000 196,000 196,000 196,000 196,000 196,000 196,000 196,000 196,000 196,000 196,000 196,000 196,000 196,000 196,000 196,000 196,000 196,000 196,000 196,000 196,000 196,000 196,000 196,000 196,000 196,000 196,000 196,000 196,000 196,000 196,000 196,000 196,000 196,000 196,000 196,000 196,000 196,000 196,000 196,000 196,000 196,000 196,000 196,000 196,000 196,000 196,000 196,000 196,000 196,000 196,000 196,000 196,000 196,000 196,000 196,000 196,000 196,000 196,000 196,000 196,000 196,000 196,000 196,000 196,000 196,000 196,000 196,000 196,000 196,000 196,000 196,000 196,000 196,000 196,000 196,000 196,000 196,000 196,000 196,000 196,000 196,000 196,000 196,000 196,000 196,000 196,000 196,000 196,000 196,000 196,000 196,000 196,000 196,000 196,000 196,000 196,000 196,000 196,000 196,000 196,000 196,000 196,000 196,000 196,000 196,000 196,000 196,000 196,000 196,000 196,000 196,000 196,000 196,000 196,000 196,000 196,000 196,000 196,000 196,000 196,000 196,000 196,000 196,000 196,000 196,000 196,000 196,000 196,	51,514 - 379,795																
Septem County						\$22,999											
Product Scale Product	26,671 51,549 267,862					31456											
Cancel Control (Control Milley)																	
Charlanges Sport																	
Charless (Courty 70,666 25,056 9,751 29302 133,868 72,460 26,002 7,346 34,127 147,728 72,088 22,211 Charless (Courty 270,000 27,000 27,000 27,000 27,000 27,000 27,000 27,000 27,000 27,000 27,000 27,000 27,000 27,000 27,000 27,000 27,000 27,000 27,000 27,000 27,000 27,000 27,000 27,000 27,000 27,000 27,000 27,000 27,000 27,000 27,000 27,000 27,000 27,000 27,000 27,000 27,000 27,000 27,000 27,000 27,000 27,000 27,000 27,000 27,000 27,000 27,000 27,000 27,000 27,000 27,000 27,000 27,000 27,000 27,000 27,000 27,000 27,000 27,000 27,000 27,000 27,000 27,000 27,000 27,000 27,000 27,000 27,000 27,000 27,000 27,000 27,000 27,000 27,000 27,000 27,000 27,000 27,000 27,000 27,000 27,000 27,000 27,000 27,000 27,000 27,000 27,000 27,000 27,000 27,000 27,000 27,000 27,000 27,000 27,000 27,000 27,000 27,000 27,000 27,000 27,000 27,000 27,000 27,000 27,000 27,000 27,000 27,000 27,000 27,000 27,000 27,000 27,000 27,000 27,000 27,000 27,000 27,000 27,000 27,000 27,000 27,000 27,000 27,000 27,000 27,000 27,000 27,000 27,000 27,000 27,000 27,000 27,000 27,000 27,000 27,000 27,000 27,000 27,000 27,000 27,000 27,000 27,000 27,000 27,000 27,000 27,000 27,000 27,000 27,000 27,000 27,000 27,000 27,000 27,000 27,000 27,000 27,000 27,000 27,000 27,000 27,000 27,000 27,000 27,000 27,000 27,000 27,000 27,000 27,000 27,000 27,000 27,000 27,000 27,000 27,000 27,000 27,000 27,000 27,000 27,000 27,000 27,000 27,000 27,000 27,000 27,000 27,000 27,000 27,000 27,000 27,000 27,000 27,000 27,000 27,000 27,000 27,000 27,000 27,000 27,000 27,000 27,000 27,000 27,000 27,000 27,000 27,000 27,000 27,000 27,000																	
Chemister Regional 201 919 68,246 22,318 32022 334.716 188,042 78,866 21,714 141,719 430,311 204,413 60,221 Chemister Regional 178,860 55,502 14,651 60,265 60,265 60,265 60,265 60,265 60,265 60,265 60,265 60,265 60,265 60,265 60,265 60,265 60,265 60,265 60,265 60,265 60,265 60,265 60,265 60,265 60,265 60,265 60,265 60,265 60,265 60,265 60,265 60,265 60,265 60,265 60,265 60,265 60,265 60,265 60,265 60,265 60,265 60,265 60,265 60,265 60,265 60,265 60,265 60,265 60,265 60,265 60,265 60,265 60,265 60,265 60,265 60,265 60,265 60,265 60,265 60,265 60,265 60,265 60,265 60,265 60,265 60,265 60,265 60,265 60,265 60,265 60,265 60,265 60,265 60,265 60,265 60,265 60,265 60,265 60,265 60,265 60,265 60,265 60,265 60,265 60,265 60,265 60,265 60,265 60,265 60,265 60,265 60,265 60,265 60,265 60,265 60,265 60,265 60,265 60,265 60,265 60,265 60,265 60,265 60,265 60,265 60,265 60,265 60,265 60,265 60,265 60,265 60,265 60,265 60,265 60,265 60,265 60,265 60,265 60,265 60,265 60,265 60,265 60,265 60,265 60,265 60,265 60,265 60,265 60,265 60,265 60,265 60,265 60,265 60,265 60,265 60,265 60,265 60,265 60,265 60,265 60,265 60,265 60,265 60,265 60,265 60,265 60,265 60,265 60,265 60,265 60,265 60,265 60,265 60,265 60,265 60,265 60,265 60,265 60,265 60,265 60,265 60,265 60,265 60,265 60,265 60,265 60,265 60,265 60,265 60,265 60,265 60,265 60,265 60,265 60,265 60,265 60,265 60,265 60,265 60,265 60,265 60,265 60,265 60,265 60,265 60,265 60,265 60,265 60,265 60,265 60,265 60,265 60,265 60,265 60,265 60,265 60,265 60,265 60,265 60,265 60,265 60,265 60,265 60,265 60,265 60,265 60,265 60,265 60,265 60,265																	
Copyon	21,714 141,719 430,331	21,714	78,856	188,042			22,318	68,246	201,919	Cherokee Regional							
Content Flanch Regional 937,867 155,528 25,132 55640 634,175 393,967 157,340 22,913 106,246 681,465 474,038 197,196 Content-Accordia 117,144 436,654 374,065 482,464 118,071 183,071 190,044 11,851 12,061 190,071 123,371 190,074 11,851 12,061 190,071 123,371 190,074 123,371 190,074 123,371 190,074 123,371 190,074 123,371 190,074 123,371 190,074 123,371 190,074 123,371 190,074 123,371 190,074 123,371 190,074 123,371 190,074 123,371 190,074 123,371 190,074 123,371 190,074 123,371 190,074 190,074 190,074 190,074 190,074 190,074 190,074 190,074 190,074 190,074 190,074 190,074 190,074 190,074 190,074 190,074 190,074 190,074 190,074 190,074 190,074 190,074 190,074 190,074 190,074 190,074 190,074 190,074 190,074 190,074 190,074 190,074 190,074 190,074 190,074 190,074 190,074 190,074 190,074 190,074 190,074 190,074 190,074 190,074 190,074 190,074 190,074 190,074 190,074 190,074 190,074 190,074 190,074 190,074 190,074 190,074 190,074 190,074 190,074 190,074 190,074 190,074 190,074 190,074 190,074 190,074 190,074 190,074 190,074 190,074 190,074 190,074 190,074 190,074 190,074 190,074 190,074 190,074 190,074 190,074 190,074 190,074 190,074 190,074 190,074 190,074 190,074 190,074 190,074 190,074 190,074 190,074 190,074 190,074 190,074 190,074 190,074 190,074 190,074 190,074 190,074 190,074 190,074 190,074 190,074 190,074 190,074 190,074 190,074 190,074 190,074 190,074 190,074 190,074 190,074 190,074 190,074 190,074 190,074 190,074 190,074 190,074 190,074 190,074 190,074 190,074 190,074 190,074 190,074 190,074 190,074 190,074 190,074 190,074 190,074 190,074 190,074 190,074 190,074 190,074 190,074 190,074 190,074 190,074 190,074						0											
Code County																	
Compare Rocksdes																	
Decksth County 138,649 46,378 37,023 61647 281,977 198,041 - - - - -							-										
De Son Trail Regional 216,985 53,170 9,577 32108 311790 200,055 78,422 9,158 31,511 330,777 22,118 63,616 Dougherty County 133,447 49,483 69,000 0 243,839 156,117 73,000 243,000 243,000 243,000 243,000 243,000 243,000 243,000 243,000 243,000 243,000 243,000 243,000 243,000 243,000 243,000 243,000 243,000 243,000 243,000 243,000 243,000 243,000 243,000 243,000 243,000 243,000 243,000 243,000 243,000 243,000 243,000 243,000 243,000 243,000 243,000 243,000 243,000 243,000 243,000 243,000 243,000 243,000 243,000 243,000 243,000 243,000 243,000 243,000 243,000 243,000 243,000 243,000 243,000 243,000 243,000 243,000 243,000 243,000 243,000 243,000 243,000 243,000 243,000 243,000 243,000 243,000 243,000 243,000 243,000 243,000 243,000 243,000 243,000 243,000 243,000 243,000 243,000 243,000 243,000 243,000 243,000 243,000 243,000 243,000 243,000 243,000 243,000 243,000 243,000 243,000 243,000 243,000 243,000 243,000 243,000 243,000 243,000 243,000 243,000 243,000 243,000 243,000 243,000 243,000 243,000 243,000 243,000 243,000 243,000 243,000 243,000 243,000 243,000 243,000 243,000 243,000 243,000 243,000 243,000 243,000 243,000 243,000 243,000 243,000 243,000 243,000 243,000 243,000 243,000 243,000 243,000 243,000 243,000 243,000 243,000 243,000 243,000 243,000 243,000 243,000 243,000 243,000 243,000 243,000 243,000 243,000 243,000 243,000 243,000 243,000 243,000 243,000 243,000 243,000 243,000 243,000 243,000 243,000 243,000 243,000 243,000 243,000 243,000 243,000 243,000 243,000 243,000 243,000 243,000 243,000 243,000 243,000 243,000 243,000 243,000 243,000 243,000 243,000 243,000 243,000 243,000 243,000 243,000 243,00			-					46,378		Coweta County							
Doughet County								-									
Ebert County						32108											
Fitzgenick-Ben Hill County '						15											
Fine New Regional																	
Fulino County** 899,392 330,358 1257,774 151635 1,639,159 1986,437 1375,816 267,516 70,001 1,649,830 1,392,278 1,505 1,508,999 1,105,299 1,508,290 1,105,299 1,105,299 1,105,299 1,105,299 1,105,299 1,105,299 1,105,299 1,105,299 1,105,299 1,105,299 1,105,299 1,105,299 1,105,299 1,105,299 1,105,299 1,105,299 1,105,299 1,105,299 1,105,299 1,105,299 1,105,299 1,105,299 1,105,299 1,105,299 1,105,299 1,105,299 1,105,299 1,105,299 1,105,299 1,105,299 1,105,299 1,105,299 1,105,299 1,105,299 1,105,299 1,105,299 1,105,299 1,105,299 1,105,299 1,105,299 1,105,299 1,105,299 1,105,299 1,105,299 1,105,299 1,105,299 1,105,299 1,105,299 1,105,299 1,105,299 1,105,299 1,105,299 1,105,299 1,105,299 1,105,299 1,105,299 1,105,299 1,105,299 1,105,299 1,105,299 1,105,299 1,105,299 1,105,299 1,105,299 1,105,299 1,105,299 1,105,299 1,105,299 1,105,299 1,105,299 1,105,299 1,105,299 1,105,299 1,105,299 1,105,299 1,105,299 1,105,299 1,105,299 1,105,299 1,105,299 1,105,299 1,105,299 1,105,299 1,105,299 1,105,299 1,105,299 1,105,299 1,105,299 1,105,299 1,105,299 1,105,299 1,105,299 1,105,299 1,105,299 1,105,299 1,105,299 1,105,299 1,105,299 1,105,299 1,105,299 1,105,299 1,105,299 1,105,299 1,105,299 1,105,299 1,105,299 1,105,299 1,105,299 1,105,299 1,105,299 1,105,299 1,105,299 1,105,299 1,105,299 1,105,299 1,105,299 1,105,299 1,105,299 1,105,299 1,105,299 1,105,299 1,105,299 1,105,299 1,105,299 1,105,299 1,105,299 1,105,299 1,105,299 1,105,299 1,105,299 1,105,299 1,105,299 1,105,299 1,105,299 1,105,299 1,105,299 1,105,299 1,105,299 1,105,299 1,105,299 1,105,299 1,105,299 1,105,299 1,105,299 1,105,299 1,105,299 1,105,299 1,105,299 1,105,299 1,105,299 1,105,299 1,105,299 1,105,299 1,105,299 1,105,299 1,105,299 1,105,299 1,105,299 1,105,299 1,105,299 1,105,299 1,105,299 1,105,299 1,105,299 1,105,299 1,105,299 1,105,299 1,105,299 1,105,299 1,105,299 1,105,299 1,105,299 1,105,299 1,105,299 1,105,299 1,105,299 1,105,299 1,105,299 1,105,299 1,105,299 1,105,299 1,105,299 1,105,299 1,105,299 1,105,299 1,105,299 1,105,299 1,105,299 1,105,299 1,105,29							68,950			Flint River Regional							
Greater Clarks Hill Regional 320,364 130,920 44,388 95,958 591,045 35,230 152,869 47,213 78,630 631,942 403,912 113,905																	
Second County 869,942 313,273 233,624 2909 1,405,230 845,819 338,404 237,091 41,606 1,462,920 845,818 362,036 2,4181 20,4192 20,5291 64,874 20,5291 64,874 20,5291 64,874 20,5291 64,874 20,5291 20,5291 64,875 20,5291 20,5291 20,5291 20,5291 20,5291 20,5291 20,5291 20,5291 20,5291 20,5291 20,5291 20,5291 20,5291 20,5291 20,5291 20,5291 20,5291 20,5291 20,5291 20,5291 20,5291 20,5291 20,5291 20,5291 20,5291 20,5291 20,5291 20,5291 20,5291 20,5291 20,5291 20,5291 20,5291 20,5291 20,5291 20,5291 20,5291 20,5291 20,5291 20,5291 20,5291 20,5291 20,5291 20,5291 20,5291 20,5291 20,5291 20,5291 20,5291 20,5291 20,5291 20,5291 20,5291 20,5291 20,5291 20,5291 20,5291 20,5291 20,5291 20,5291 20,5291 20,5291 20,5291 20,5291 20,5291 20,5291 20,5291 20,5291 20,5291 20,5291 20,5291 20,5291 20,5291 20,5291 20,5291 20,5291 20,5291 20,5291 20,5291 20,5291 20,5291 20,5291 20,5291 20,5291 20,5291 20,5291 20,5291 20,5291 20,5291 20,5291 20,5291 20,5291 20,5291 20,5291 20,5291 20,5291 20,5291 20,5291 20,5291 20,5291 20,5291 20,5291 20,5291 20,5291 20,5291 20,5291 20,5291 20,5291 20,5291 20,5291 20,5291 20,5291 20,5291 20,5291 20,5291 20,5291 20,5291 20,5291 20,5291 20,5291 20,5291 20,5291 20,5291 20,5291 20,5291 20,5291 20,5291 20,5291 20,5291 20,5291 20,5291 20,5291 20,5291 20,5291 20,5291 20,5291 20,5291 20,5291 20,5291 20,5291 20,5291 20,5291 20,5291 20,5291 20,5291 20,5291 20,5291 20,5291 20,5291 20,5291 20,5291 20,5291 20,5291 20,5291 20,5291 20,5291 20,5291 20,5291 20,5291 20,5291 20,5291 20,5291 20,5291 20,5291 20,5291 20,5291 20,5291 20,5291 20,5291 20,5291 20,5291 20,5291 20,5291 20,5291 20,5291 20,5291 20,5291 20,5291 20,5																	
Half County 9 65.66 21.021 6.4874 51,571 73083 394,819 209,396 70,663 50,941 104,796 435,786 209,396 76,338 Half County 9 65.666 21.021 6.4800 19588 176,952 202,62 6.475 30,215 135,676 29,396 76,338 Henry County 273,882 83,518 61,311 17072 435,783 239,206 93,212 56,110 36,955 427,455 269,832 108,114 Houston County 211,166 58,999 39,388 2745 11,335,894 212,012 68,036 40,396 25,761 346,189 211,633 74,101 Jefferson County 7,5636 20,031 4,347 14669 114,883 78,109 22,112 4,058 45,455 149,704 77,129 24,180 Kinchalcone Regional 254,457 99,308 17,999 58465 40,202 251,896 108,451 12,888 34,176 417,484 261,041 116,006 Lake Blackshear Regional 320,285 128,142 11,876 32606 503,152 325,485 108,439 16,442 41,900 449,296 322,278 119,105 Lake Blackshear Regional 30,208 128,142 11,876 32606 503,152 325,485 108,439 16,442 41,900 449,296 322,278 119,105 Lake Blackshear Regional 30,208 11,814 11,814 11,814 11,814 11,814 11,814 11,814 11,814 11,814 11,814 11,814 11,814 11,814 11,814 11,814 11,814 11,814 11,814 11,814 11,814 11,814 11,814 11,814 11,814 11,814 11,814 11,814 11,814 11,814 11,814 11,814 11,814 11,814 11,814 11,814 11,814 11,814 11,814 11,814 11,814 11,814 11,814 11,814 11,814 11,814 11,814 11,814 11,814 11,814 11,814 11,814 11,814 11,814 11,814 11,814 11,814 11,814 11,814 11,814 11,814 11,814 11,814 11,814 11,814 11,814 11,814 11,814 11,814 11,814 11,814 11,814 11,814 11,814 11,814 11,814 11,814 11,814 11,814 11,814 11,814 11,814 11,814 11,814 11,814 11,814 11,814 11,814 11,814 11,814 11,814 11,814 11,814 11,814 11,814 11,814 11,814 11,814 11,814 11,814 11,814 11,814 11,814 11,814 11,814 11,814 11,814 11,814 11,814 11,814 11,814 11,814 11,814 11,814 11,814 11,814 11,814 11,814 11,814 11,814 11,814 11,814 11,814 11,814 11,814 11,814 11,814 11,814 11,814 11,814 11,814 11,814 11,814 11,814 11,814 11,814 11,814 11,814 11,814 11,814 11,814 11,814 11,814 11,814 11,814 11,814 11,814 11,814 11,814 11,814 11,814 11,814 11,814 11,814 11,814 11,814 11,814 11,814 11,814 11,814 11,814 11,814 11,814 11,814 11,814 11,814 11,814 11,81																	
Henry County 273,882 83,518 61,311 17072 435,783 299,206 93,212 58,110 36,925 427,453 269,832 108,114 Houston County 211,166 58,999 33,888 27451 336,894 212,012 68,036 40,380 25,761 346,189 211,633 74,101 Jefferson County 75,538 20,031 43,47 14669 114,683 78,109 22,112 4,058 45,425 149,704 77,129 24,180 Kinchalcone Regional 254,457 99,338 17,989 58465 430,220 261,969 108,451 12,888 34,176 417,484 261,041 116,905 Lake Blackshear Regional 320,288 128,142 19,876 32606 50,912 325,496 108,439 18,442 41,920 494,296 322,278 119,019 Lee County 770,193 25,502 103,13 32826 138,843 71,597 27,628 10,407 24,761 134,393 71,597 30,838 Live Oak 550,259 160,468 137,698 0 848,625 587,390 144,751 148,940 - 881,081 670,442 68,649 1 Middle Georgia Regional 503,043 165,997 59,760 136376 865,176 548,267 202,856 57,636 148,251 957,010 538,037 232,465 Moultine-County 70,193 25,502 12,172 51774 159,417 71,597 27,629 12,169 158,050 169,445 71,597 30,0557 Mountain Regional 227,864 67,211 14,794 24995 33,864 216,703 64,074 14,431 49,688 344,866 Newton County 132,524 50,406 12,844 5116 626,333 49,64 216,703 64,074 14,431 49,688 344,866 Newton County 132,524 50,406 32,846 5116 626,332 134,140 7 84,594 136,300 29,215 37,327 526,116 332,399 144,561 Northwest Georgia Regional 396,541 120,739 55,900 109631 808,033 43,956 160,440 34,335 45,490 800,373 422,486 Northwest Georgia Regional 310,094 104,643 20,542 21405 465,685 319,863 127,974 19,843 16,816 484,496 322,299 144,561 Northwest Georgia Regional 310,094 104,643 20,542 21405 465,685 319,863 127,974 19,843 16,816 484,496 332,399 144,561 Northwest Georgia Regional 310,094 104,643 20,542 21405 465,685 319,863 127,974 19,843 16,816 484,496 332,399 144,561 Northwest Georgia Regional 310,094 104,643 20,542 21405 456,685 319,863 127,974 19,843 16,816 484,496 332,399 144,561 Northwest Georgia Regional 310,094 104,643 20,542 21405 465,685 319,863 127,974 19,843 16,816 484,496 332,299 144,539 168,299 Northwest Georgia Regional 310,094 104,643 20,542 21405 465,686 31																	
Housin County 211,166 59,99 39,388 27451 339,984 212,012 68,038 40,380 25,761 346,189 211,633 74,101 Jefferson County 75,636 20,931 4,347 14661 14683 78,109 22,112 4,058 45,425 149,704 77,129 24,180 Kinchafonee Regional 254,457 99,306 17,989 58465 430,220 261,989 108,451 12,888 34,176 417,484 261,041 116,905 Lake Blackhear Regional 30,288 128,442 19,876 3606 500,912 325,495 108,439 184,42 41,920 449,296 32,2278 119,019 Lee County 70,193 25,502 10,313 32826 138,834 71,597 27,628 10,407 24,761 134,393 71,597 30,838 Lie County 16,968 50,529 160,468 137,888 0 48,625 587,390 144,751 148,940 - 881,081 670,442 68,648 17,898 10,843 11,842 11,842 11,843 11,843 11,844 11,844 11,844 11,844 11,844 11,844 11,844 11,844 11,844 11,844 11,844 11,844 11,844 11,844 11,844 11,844 11,844 11,844 11,844 11,844 11,844 11,844 11,844 11,844 11,844 11,844 11,844 11,844 11,844 11,844 11,844 11,844 11,844 11,844 11,844 11,844 11,844 11,844 11,844 11,844 11,844 11,844 11,844 11,844 11,844 11,844 11,844 11,844 11,844 11,844 11,844 11,844 11,844 11,844 11,844 11,844 11,844 11,844 11,844 11,844 11,844 11,844 11,844 11,844 11,844 11,844 11,844 11,844 11,844 11,844 11,844 11,844 11,844 11,844 11,844 11,844 11,844 11,844 11,844 11,844 11,844 11,844 11,844 11,844 11,844 11,844 11,844 11,844 11,844 11,844 11,844 11,844 11,844 11,844 11,844 11,844 11,844 11,844 11,844 11,844 11,844 11,844 11,844 11,844 11,844 11,844 11,844 11,844 11,844 11,844 11,844 11,844 11,844 11,844 11,844 11,844 11,844 11,844 11,844 11,844 11,844 11,844 11,844 11,844 11,844 11,844 11,844 11,844 11,844 11,844 11,844 11,844 11,844 11,844 11,844 11,844 11,844 11,844 11,844 11,844 11,844 11,844 11,844 11,844 11,844 11,844 11,844 11,844 11,844 11,844 11,844 11,844 11,844 11,844 11,844 11,844 11,844 11,844 11,844 11,844 11,844 11,844 11,844 11,844 11,844 11,844 11,844 11,844 11,844 11,844 11,844 11,844 11,844 11,844 11,844 11,844 11,844 11,844 11,844 11,844 11,844 11,844 11,844 11,844 11,844 11,844 11,844 11,844 11,844 11,844 11,844 11,844 11,844 11,844 11,844 11,844 11,844 11,844																	
Leferson County 75,638 20,031 4,347 14669 114,683 78,109 22,112 4,058 45,425 149,704 77,129 24,180																	
Kinchafonne Regional 254.457 99.308 17.989 58465 430.220 261.989 108.451 12.888 34.176 417.484 261.041 116.905 12.848 128.142 19.876 32605 509.12 325.495 108.439 184.839 184.921 19.019 12.848 19.019 12.848 19.019 12.848 19.019 12.848 19.019 12.848 19.019 12.848 19.019 12.848 19.019 12.848 19.019 12.848 19.019 12.848 19.019 12.848 19.019 12.848 19.019 12.848 19.019 12.848 19.019 12.848 19.019 12.848 19.019 12.848 19.019 12.848 19.019 12.848 19.019 12.848 19.019 12.848 19.019 12.848 19.019 12.848 19.019 12.848 19.019 12.848 19.019 12.848 19.019 12.848 19.019 12.848 19.019 12.848 19.019 12.848 19.019 12.848 19.019 12.848 19.019 12.848 19.019 12.848 19.019 12.848 19.019 12.848 19.019 12.848 19.019 12.848 19.019 12.848 19.019 12.848 19.019 12.848 19.019 12.848 19.019 12.848 19.019 12.848 19.019 12.848 19.019 12.848 19.019 12.848 19.019 12.848 19.019 12.848 19.019 12.848 19.019 12.848 19.019 12.848 19.019 12.848 19.019 12.848 19.019 12.848 19.019 12.848 19.019 12.848 19.019 12.848 19.019 12.848 19.019 12.848 19.019 12.848 19.019 12.848 19.019 12.848 19.019 12.848 19.019 12.848 19.019 12.848 19.019 12.848 19.019 12.848 19.019 12.848 19.019 12.848 19.019 12.848 19.019 12.848 19.019 12.848 19.019 12.848 19.019 12.848 19.019 12.848 19.019 12.848 19.019 12.848 19.019 12.848 19.019 12.848 19.019 12.848 19.019 12.848 19.019 12.848 19.019 12.848 19.019 12.848 19.019 12.848 19.019 12.848 19.019 12.848 19.019 12.848 19.019 12.848 19.019 12.848 19.019 12.848 19.019 12.848 19.019 12.848 19.019 12.848 19.019 12.848 19.019 12.848 19.019 12.848 19.019 12.848 19.019 12.848 19.019 12.848 19.0							39,368										
Lee County 70,193 25,502 10,313 32826 138,834 71,597 27,628 10,407 24,761 134,333 71,597 30,838 Live Oak 550,259 160,486 137,898 0 848,625 587,390 144,751 148,940 - 81,081 670,422 68,648 1 Marshes of Glynn 137,280 31,501 21,392 23061 213,234 137,073 43,620 21,531 18,520 22,744 144,431 44,091 Middle Georgia Regional 503,043 165,997 59,760 136,76 865,176 548,267 202,866 57,636 148,251 957,010 538,037 232,465 Moultrie-Collegit County 70,193 25,502 12,172 51774 159,641 71,597 27,629 12,169 58,650 189,45 71,597 30,557 Mountain Regional 227,864 67,211 14,794 24995 334,864 216,703 64,074 14,431 49,658 344,866 Northwest Georgia Regional 312,328 128,780 30,012 41518 512,637 320,974 138,600 29,215 37,327 526,116 322,369 141,561 Northeast Georgia Regional 312,328 128,780 30,012 41518 512,637 320,974 138,600 29,215 37,327 526,116 322,369 141,561 Northeast Georgia Regional 396,813 120,739 55,900 108631 683,083 439,508 160,440 34,935 45,490 680,373 422,458 155,272 Conce Regional 325,5415 120,602 77,893 8425 607,550 359,042 128,861 67,531 181,334 637,588 367,582 159,483 100,600 177,893 8425 607,550 359,042 128,861 67,531 181,334 637,768 367,562 159,483 100,600 177,893 125,502 77,687 259,44 10,643 20,542 1405 456,685 319,863 177,974 19,843 16,816 44,966 44,965 42,965 42,965 42,966 42,966 42,966 42,966 42,966 42,966 42,966 42,966 42,966 42,966 42,966 42,966 42,966 42,966 42,966 42,966 42,966 42,966 42,966 42,966 42,966 42,966 42,966 42,966 42,966 42,966 42,966 42,966 42,966 42,966 42,966 42,966 42,966 42,966 42,966 42,966 42,966 42,966 42,966 42,966 42,966 42,966 42,966 42,966 42,966 42,966 42,966 42,966 42,966 42,966 42,966 42,966 42,966 42,967 44,966 42,967 44,966 42,967 44,966 42,967 44,966 42,967 44,966 42,967 44,966 42,967 44,966 42,967 44,966 42,967 44,966 42,967 44,966 42,967 44,967 44,967 44,967 44,967 44,967 44,967 44,967 44,967 44,967 44,967 44,967 44,967 44,967 44,967 44,967 44,967 44,967 44,967 44,967 44,967 44,967 44,967 44,967 44,967 44,967 44,967 44,967 44,967 44,967 44,967 44,967 44,967 44,967 44,967 44,967 44,9																	
Live Oak 550,259 160,468 137,898 0 848,625 587,390 144,751 148,940 - 881,081 670,442 68,648 1 Marshes of Glynn 137,280 31,501 21,392 23061 213,234 137,073 43,620 21,531 18,520 220,744 149,431 44,091 Middle Georgia Regional 503,043 165,997 59,760 136376 865,176 548,267 202,856 57,636 148,251 957,010 538,037 232,465 Moultain Regional 227,864 67,211 14,794 24995 334,664 216,703 64,074 144,311 49,665 344,666																	
Marshes of Glynn 137,280 31,501 21,392 23061 21,324 137,073 43,620 21,531 18,520 220,744 149,431 44,091 Middle Georgia Regional 503,043 165,997 50,760 138376 865,176 548,267 202,866 57,636 148,251 957,010 538,037 22,465 Moultrie-Colquitt County 70,193 25,502 12,172 51774 159,641 71,597 27,629 12,169 58,050 169,445 71,597 30,557 Mountain Regional 227,864 67,211 14,794 24995 334,864 216,703 64,074 14,431 49,658 344,866 -44,868 -44,868 -44,868 -44,868 -44,868 -44,868 -44,868 -44,868 -44,868 -44,868 -44,868 -44,868 -44,868 -44,868 -44,868 -44,868 -44,868 -44,868 -44,868 -44,868 -44,818 -44,918 -44,968 -44,818 -44,918 -44,968 -44,818 -44,918						32826											
Moultrip-Colquit County 70,193 25,502 12,172 51774 159,641 71,597 27,629 12,169 58,050 169,445 71,597 30,557 30,557 30,557 30,557 30,557 30,557 30,557 30,557 30,557 30,557 30,557 30,557 30,557 30,557 30,557 30,557 30,557 30,557 30,557 30,557 30,557 30,557 30,557 30,557 30,557 30,557 30,557 30,557 30,557 30,557 30,557 30,557 30,557 30,557 30,557 30,557 30,557 30,557 30,557 30,557 30,557 30,557 30,557 30,557 30,557 30,557 30,557 30,557 30,557 30,557 30,557 30,557 30,557 30,557 30,557 30,557 30,557 30,557 30,557 30,557 30,557 30,557 30,557 30,557 30,557 30,557 30,557 30,557 30,557 30,557 30,557 30,557 30,557 30,557 30,557 30,557 30,557 30,557 30,557 30,557 30,557 30,557 30,557 30,557 30,557 30,557 30,557 30,557 30,557 30,557 30,557 30,557 30,557 30,557 30,557 30,557 30,557 30,557 30,557 30,557 30,557 30,557 30,557 30,557 30,557 30,557 30,557 30,557 30,557 30,557 30,557 30,557 30,557 30,557 30,557 30,557 30,557 30,557 30,557 30,557 30,557 30,557 30,557 30,557 30,557 30,557 30,557 30,557 30,557 30,557 30,557 30,557 30,557 30,557 30,557 30,557 30,557 30,557 30,557 30,557 30,557 30,557 30,557 30,557 30,557 30,557 30,557 30,557 30,557 30,557 30,557 30,557 30,557 30,557 30,557 30,557 30,557 30,557 30,557 30,557 30,557 30,557 30,557 30,557 30,557 30,557 30,557 30,557 30,557 30,557 30,557 30,557 30,557 30,557 30,557 30,557 30,557 30,557 30,557 30,557 30,557 30,557 30,557 30,557 30,557 30,557 30,557 30,557 30,557 30,557 30,557 30,557 30,557 30,557 30,557 30,557 30,557 30,557 30,557 30,557 30,557 30,557 30,557 30,557 30,557 30,557 30,557 30,557 30,557 30,557 30,557 30,557 30,557 3						23061											
Moultrie-Colquitt County 70,193 25,502 12,172 51774 159,641 71,597 27,629 12,189 58,050 169,445 71,597 30,557																	
Newton County 132,524 50,406 28,846 51156 262,932 141,047 48,594 28,126 52,719 270,486 139,211 54,311 Northeast Georgia Regional 312,328 128,780 30,012 4158 512,637 320,974 138,600 29,215 37,327 526,116 322,369 141,561 322,369 141,561 325,361 141,892 53,114 0 550,421 354,751 153,740 51,333 - 559,824 358,494 160,369 369,841 120,739 55,900 109831 683,083 439,508 160,440 34,935 45,490 680,373 422,458 155,272 360,000 20,000 20,000 20,000 20,000 20,000 20,000 20,000 20,000 20,000 20,000 20,000 20,000 20,000 20,000 20,000 20,000 20,000 20,000 20,000 20,000 20,000 20,000 20,000 20,000 20,000 20,000 20,000 20,000 20,000 20,000 20,000 20,000 20,000 20,000 20,000 20,000 20,000 20,000 20,000 20,000 20,000 20,000 20,000 20,000 20,000 20,000 20,000 20,000 20,000 20,000 20,000 20,000 20,000 20,000 20,000 20,000 20,000 20,000 20,000 20,000 20,000 20,000 20,000 20,000 20,000 20,000 20,000 20,000 20,000 20,000 20,000 20,000 20,000 20,000 20,000 20,000 20,000 20,000 20,000 20,000 20,000 20,000 20,000 20,000 20,000 20,000 20,000 20,000 20,000 20,000 20,000 20,000 20,000 20,000 20,000 20,000 20,000 20,000 20,000 20,000 20,000 20,000 20,000 20,000 20,000 20,000 20,000 20,000 20,000 20,000 20,000 20,000 20,000 20,000 20,000 20,000 20,000 20,000 20,000 20,000 20,000 20,000 20,000 20,000 20,000 20,000 20,000 20,000 20,000 20,000 20,000 20,000 20,000 20,000 20,000 20,000 20,000 20,000 20,000 20,000 20,000 20,000 20,000 20,000 20,000 20,000 20,000 20,000 20,000 20,000 20,000 20,000 20,000 20,000 20,000 20,000 20,000 20,000 20,000 20,000 20,000 20,000 20,000 20,000 20,000 20,000 20,000 20,000 20,000 20,000 20,000 20,000 20,000 20,000 20,000 20,000 20,000 20,000 20,000 20,000 20,000 20,000 20,000 20,000 20,000 20,000 20,000 20,000 20,000 20,000 20,000 20,000 20,000 20,000 20,000 20,000 20,000 20,000 20,000 20,000 20,000 20,000 20,000 20,000 20,000 20,000 20,000 20,000 20,000 20,000 20,000 20,000 20,000 20,000 20,000 20,000 20,000 20,000 20,000 20,000 20,000 20,000 20,000 20,000 20,000 20,000 20,000 20,000 20,000 20,000 20,000 20,000 20,00	12,169 58,050 169,445	12,169	27,629	71,597	159,641	51774	12,172	25,502	70,193								
Northeast Georgia Regional 312,328 128,780 30,012 41518 512,637 320,974 138,600 29,215 37,327 526,116 322,369 141,561 Northwest Georgia Regional 355,415 141,892 53,114 0 550,421 354,751 153,740 51,333 - 559,824 358,494 160,369 0 0 0 0 0 0 0 0 0 0 0 0 0 0 0 0 0 0 0																	
Northwest Georgia Regional 355,415 141,892 55,114 0 550,421 354,751 153,740 51,333 559,824 358,494 160,369 Ocnulgee Regional 396,813 120,799 55,900 109631 683,083 439,508 160,440 34,935 45,490 680,373 422,458 155,272 0cnoer Regional 325,031 120,602 77,893 84025 607,550 359,042 129,861 67,551 81,324 637,756 367,562 159,483 0hoopee Regional 310,094 104,643 20,542 21405 456,685 319,863 127,974 19,843 16,816 484,496 323,269 140,536 0kstenokee Regional 372,976 156,337 24,078 20,527 573,918 379,175 169,264 23,509 19,244 591,192 383,139 168,219 Peach County 70,193 25,502 7,687 25934 129,316 71,598 27,629 6,878 36,475 142,580 71,596 29,714 Pledmort Regional 314,913 129,722 42,368 16421 503,424 353,068 107,623 42,125 15,915 518,931 304,953 128,623 128,623 128,621 128,621 128,621 128,621 128,621 128,621 128,621 128,621 128,621 128,621 128,621 128,621 128,621 128,621 128,621 128,621 128,621 128,621 128,621 128,621 128,621 128,621 128,621 128,621 128,621 128,621 128,621 128,621 128,621 128,621 128,621 128,621 128,621 128,621 128,621 128,621 128,621 128,621 128,621 128,621 128,621 128,621 128,621 128,621 128,621 128,621 128,621 128,621 128,621 128,621 128,621 128,621 128,621 128,621 128,621 128,621 128,621 128,621 128,621 128,621 128,621 128,621 128,621 128,621 128,621 128,621 128,621 128,621 128,621 128,621 128,621 128,621 128,621 128,621 128,621 128,621 128,621 128,621 128,621 128,621 128,621 128,621 128,621 128,621 128,621 128,621 128,621 128,621 128,621 128,621 128,621 128,621 128,621 128,621 128,621 128,621 128,621 128,621 128,621 128,621 128,621 128,621 128,621 128,621 128,621 128,621 128,621 128,621 128,621 128,621 128,621 128,621 128,621 128,621 128,621 128,621 128,621 128,621 128,621 128,621 128,621 128,621 128,621 128,621 128,621 128,621 128,621 128,621 128,621 128,621 128,621 128,621 128,621 128,621 128,621 128,621 128,621 128,621 128,621 128,621 128,621 128,621 128,621 128,621 128,621 128,621 128,621 128,621 128,621 128,621 128,621 128,621 128,621 128,621 128,621 128,621 128,621 128,621 128,621 128,621 128,621 1																	
Ocmulgee Regional 396,813 120,739 55,900 109631 683,083 439,508 160,440 34,935 45,490 680,373 422,458 155,272 Ocnoee Regional 325,031 120,602 77,883 84025 607,550 359,042 129,861 67,531 81,324 637,758 367,622 159,483 Ohoopee Regional 310,094 104,643 20,542 21405 456,685 319,863 127,974 19,843 16,816 484,496 323,269 140,536 Oksferlokee Regional 372,976 156,337 24,078 20527 573,918 379,175 169,264 23,509 19,244 591,192 383,139 168,219 Peach County 70,193 25,502 7,687 25934 129,316 71,598 27,629 6,878 36,475 142,580 71,596 29,714 Piedmont Regional 314,913 129,722 42,388 16421 503,424 355,068 107,823 42,125 15,915 518,931 304,953 <td></td> <td></td> <td></td> <td></td> <td></td> <td>41318</td> <td></td> <td></td> <td></td> <td></td>						41318											
Ohoopee Regional 310,094 104,643 20,542 21405 456,685 319,863 127,974 19,843 16,816 484,496 323,269 140,536 Okefenokee Regional 372,976 156,337 24,078 20527 573,918 379,175 169,264 23,509 19,244 591,192 383,139 168,219 Peach County 70,193 25,502 7,687 25934 129,316 71,596 29,714 12,914 12,914 12,829 12,823 12,914 12,914 12,914 12,914 12,914 12,914 12,914 12,914 12,914 12,914 12,914 12,914 12,914 12,914 12,914 12,914 12,914 12,914 12,914 12,914 12,914 12,914 12,914 12,914 12,914 12,914 12,914 12,914 12,914 12,914 12,914 12,914 12,914 12,914 12,914 12,914 12,914 12,914 12,914 12,914 12,914 12,914 12,914 <td< td=""><td>34,935 45,490 680,373</td><td>34,935</td><td>160,440</td><td>439,508</td><td>683,083</td><td></td><td>55,900</td><td>120,739</td><td>396,813</td><td></td></td<>	34,935 45,490 680,373	34,935	160,440	439,508	683,083		55,900	120,739	396,813								
Okefenokee Regional 372,976 156,337 24,078 20527 573,918 379,175 169,264 23,509 19,244 591,192 383,139 168,219 Peach County 70,193 25,502 7,687 25934 129,316 71,598 27,629 6,878 36,475 142,580 71,596 29,714 Piedmont Regional 314,913 129,722 42,368 16421 503,424 353,068 107,823 42,125 15,915 518,931 304,953 128,823 Pine Mountain Regional 293,476 99,912 16,367 19226 428,981 287,444 102,646 15,573 33,972 439,635 263,560 101,141 Roddenbery Memorial 96,664 21,189 6,568 0 124,421 97,915 23,951 6,580 - 128,446 96,6362 27,752 Sara Hightower Regional 203,786 76,569 35,843 94724 410,922 213,645 68,921 35,136 52,788 370,490 200,534																	
Peach County 70,193 25,502 7,687 25934 129,316 71,598 27,629 6,878 36,475 142,580 71,596 29,714 Piedmont Regional 314,913 129,722 42,368 16421 503,424 353,068 107,823 42,125 15,915 518,931 304,953 128,823 Pine Mountain Regional 293,476 99,912 16,367 19226 428,981 287,444 102,646 15,573 33,972 439,635 263,560 101,141 Roddenbery Memorial 96,664 21,189 6,568 0 124,421 97,915 23,951 6,560 - 128,446 96,362 27,752 Sara Hightower Regional 203,786 76,569 35,843 94724 410,922 213,645 68,921 35,136 52,788 370,490 20,534 85,200 Satilla Regional 140,299 42,631 13,643 46024 242,597 144,592 45,050 13,338 67,234 270,214 155,034 <t< td=""><td></td><td></td><td></td><td></td><td></td><td></td><td></td><td></td><td></td><td></td></t<>																	
Fiedmont Regional 314,913 129,722 42,368 16421 503,424 353,068 107,823 42,125 15,915 518,931 304,953 128,823 Pine Mountain Regional 293,476 99,912 16,367 1926 428,981 287,444 102,646 15,573 33,972 439,635 263,560 101,141 Roddenbery Memorial 96,664 21,189 6,568 0 124,421 97,915 23,951 6,580 - 128,446 96,362 27,752 Sara Hightower Regional 203,786 76,569 35,843 94724 410,922 213,645 68,921 35,136 52,788 370,490 200,534 85,200 Satilla Regional 140,299 42,631 13,643 46024 242,597 144,592 45,050 13,338 67,234 270,214 155,034 38,488 Screven-Jenkins Regional 149,036 43,660 5,818 9862 208,376 149,436 47,432 5,918 37,830 240,616 151,189 61,463 Sequoyah Regional 447,718 131,387 76,976 54384 750,465 489,621 157,031 78,370 65,290 79,0312 501,489 153,093																	
Pine Mountain Regional 293,476 99,912 16,367 19226 428,991 287,444 102,646 15,573 33,972 439,635 263,560 101,141 Roddenbery Memorial 96,664 21,189 6,568 0 124,421 97,915 23,951 6,580 - 128,446 96,362 27,752 27,752 27,752 27,752 27,752 27,752 27,752 27,752 27,752 27,752 27,752 27,752 27,752 27,752 27,752 27,752 27,752 27,752 27,752 27,752 27,752 27,752 27,752 27,752 27,752 27,752 27,752 27,752 27,752 27,752 27,752 27,752 27,752 27,752 27,752 27,752 27,752 27,752 27,752 27,752 27,752 27,752 27,752 27,752 27,752 27,752 27,752 27,752 27,752 27,752 27,752 27,752 27,752 27,752 27,752 27,752 27,752 27,752 27,752 27,752 27,752 27,752 27,752 27,752 27,752 27,752 27,752 27,752 27,752 27,752 27,752 27,752 27,752 27,752 27,752 27,752 27,752 27,752 27,752 27,752 27,752 27,752 27,752 27,752 27,752 27,752 27,752 27,752 27,752 27,752 27,752 27,752 27,752 27,752 27,752 27,752 27,752 27,752 27,752 27,752 27,752 27,752 27,752 27,752 27,752 27,752 27,752 27,752 27,752 27,752 27,752 27,752 27,752 27,752 27,752 27,752 27,752 27,752 27,752 27,752 27,752 27,752 27,752 27,752 27,752 27,752 27,752 27,752 27,752 27,752 27,752 27,752 27,752 27,752 27,752 27,752 27,752 27,752 27,752 27,752 27,752 27,752 27,752 27,752 27,752 27,752 27,752 27,752 27,752 27,752 27,752 27,752 27,752 27,752 27,752 27,752 27,752 27,752 27,752 27,752 27,752 27,752 27,752 27,752 27,752 27,752 27,752 27,752 27,752 27,752 27,752 27,752 27,752 27,752 27,752 27,752 27,752 27,752 27,752 27,752 27,752 27,752 27,752 27,752 27,752 27,752 27,752 27,752 27,752 27,752 27,752 27,752 27,752 27,752 27,752 27,752 27,752 27,752 27,752 27,75																	
Sara Hightower Regional 203,786 76,569 35,843 94724 410,922 213,645 68,921 35,136 52,788 370,490 200,534 85,200 Satilla Regional 140,299 42,631 13,643 46024 242,597 144,592 45,050 13,338 67,234 270,214 155,034 38,488 Screven-Jenkins Regional 149,036 43,660 5,818 9862 208,376 149,436 47,432 5,918 37,830 240,616 151,189 61,463 Sequoyah Regional 487,718 131,387 76,976 54384 750,465 489,621 157,031 78,370 65,290 79,312 501,489 153,093	15,573 33,972 439,635	15,573	102,646	287,444	428,981		16,367	99,912	293,476	Pine Mountain Regional							
Satilla Regional 140,299 42,631 13,643 46024 242,597 144,592 45,050 13,338 67,234 270,214 155,034 38,488 Screven-Jenkins Regional 149,036 43,660 5,818 9862 208,376 149,436 47,432 5,918 37,830 240,616 151,189 61,463 Sequoyah Regional 487,718 131,387 76,976 54384 750,465 489,621 157,031 78,370 65,290 799,312 501,489 153,093						0											
Screven-Jenkins Regional 149,036 43,660 5,818 9862 208,376 149,436 47,432 5,918 37,830 240,616 151,189 61,463 Sequoyah Regional 487,718 131,387 76,976 54384 750,465 489,621 157,031 78,370 65,290 790,312 501,489 153,093																	
Sequoyah Regional 487,718 131,387 76,976 54384 750,465 489,621 157,031 78,370 65,290 790,312 501,489 153,093																	
	33,998 27,640 456,941	33,998	111,233	284,070	447,222	26928	35,000	109,817	275,477	South Georgia Regional							
Southwest Georgia Regional 262,551 113,844 12,992 60765 450,152 267,288 119,937 12,008 122,797 522,030 271,995 128,931																	
Statesboro Regional 479,364 149,368 40,353 166993 836,078 470,174 152,878 40,122 193,822 856,996 482,589 169,430 Thomas County 92,002 41,536 11,498 11542 156,578 98,473 40,746 11,623 15,928 166,770 100,185 41,367																	
Horitas Courty 32,002 41,505 11,496 11,625 50,475 40,746 11,623 15,926 100,770 100,165 41,507 17,916 17,926 17,927 17,916 17,927 17,916 17,927 17,916 17,917 17,916 17,917 17,917 17,917 17,917 17,917 17,917 17,917 17,917 17,917 17,917 17,917 17,917 17,917 17,917 17,917 17,917 17,917 17,917 17,917 17,917 17,917 17,917 17,917 17,917 17,917 17,917 17,917 17,917 17,917 17,917 17,917 17,917 17,917 17,917 17,917 17,917 17,917 17,917 17,917 17,917 17,917 17,917 17,917 17,917 17,917 17,917 17,917 17,917 17,917 17,917 17,917 17,917 17,917 17,917 17,917 17,917 17,917 17,917 17,917 17,917 17,917 17,917 17,917 17,917 17,917 17,917 17,917 17,917 17,917 17,917 17,917 17,917 17,917 17,917 17,917 17,917 17,917 17,917 17,917 17,917 17,917 17,917 17,917 17,917 17,917 17,917 17,917 17,917 17,917 17,917 17,917 17,917 17,917 17,917 17,917 17,917 17,917 17,917 17,917 17,917 17,917 17,917 17,917 17,917 17,917 17,917 17,917 17,917 17,917 17,917 17,917 17,917 17,917 17,917 17,917 17,917 17,917 17,917 17,917 17,917 17,917 17,917 17,917 17,917 17,917 17,917 17,917 17,917 17,917 17,917 17,917 17,917 17,917 17,917 17,917 17,917 17,917 17,917 17,917 17,917 17,917 17,917 17,917 17,917 17,917 17,917 17,917 17,917 17,917 17,917 17,917 17,917 17,917 17,917 17,917 17,917 17,917 17,917 17,917 17,917 17,917 17,917 17,917 17,917 17,917 17,917 17,917 17,917 17,917 17,917 17,917 17,917 17,917 17,917 17,917 17,917 17,917 17,917 17,917 17,917 17,917 17,917 17,917 17,917 17,917 17,917 17,917 17,917 17,917 17,917 17,917 17,917 17,917 17,917 17,917 17,917 17,917 17,917 17,917 17,917 17,917 17,917 17,917 17,917																	
Troup-Harris Regional 196,700 73,465 34,451 20167 324,783 200,635 79,423 26,869 27,938 334,865 205,898 79,835	26,869 27,938 334,865	26,869	79,423					73,465									
Twin Lakes 78,490 17,205 12,041 40622 148,358 79,725 19,500 11,771 40,504 151,500 80,870 20,440						40622				Twin Lakes							
Uncle Remus Regional 523,152 205,719 44,180 0 773,051 532,441 219,810 43,344 - 795,595 532,358 233,668						0											
West Georgia Regional 671,817 296,246 121,451 28197 1,117,711 725,881 279,339 118,884 21,968 1,146,072 668,030 291,423 1 Worth County 74,153 22,215 5,587 28523 130,478 75,837 23,388 5,288 32,016 136,529 75,792 25,518																	
Worth County 74,153 22,215 5,587 28523 130,478 75,837 23,388 5,288 32,016 136,529 75,792 25,518 Georgia State Totals \$ 17,996,659 \$ 5,934,808 \$ 2,882,999 \$ 2,809,996 \$ 29,624,462 \$ 18,835,513 \$ 6,436,105 \$ 2,809,710 \$ 3,017,829 \$ 31,099,157 \$ 19,049,628 \$ 6,332,119 \$ 3,343																	
Georgia State Totals 9 17,350,000 9 2,002,339 9 2,003,390 9 23,027,100 9 10,003,310 9 0,450,100 9 2,003,710 9 3,017,029 9 15,003,710 9 3,003,000 9 3,004,000 9 0,002,110 9 3,004,000 9 0,002,110 9 3,004,000 9 0,002,110 9 0,002,110 9 0,003,110 9 0,003,110 9 0,003,110 9 0,003,110 9 0,003,110 9 0,003,110 9 0,003,110 9 0,003,110 9 0,003,110 9 0,003,110 9 0,003,110 9 0,003,110 9 0,003,110 9 0,003,110 9 0,003,110 9 0,003,110 9 0,003,110 9 0,003,110 9 0,003,110 9 0,003,110 9 0,003,110 9 0,003,110 9 0,003,110 9 0,003,110 9 0,003,110 9 0,003,110 9 0,003,110 9 0,003,110 9 0,003,110 9 0,003,110 9 0,003,110 9 0,003,110 9 0,003,110 9 0,003,110 9 0,003,110 9 0,003,110 9 0,003,110 9 0,003,110 9 0,003,110 9 0,003,110 9 0,003,110 9 0,003,110 9 0,003,110 9 0,003,110 9 0,003,110 9 0,003,110 9 0,003,110 9 0,003,110 9 0,003,110 9 0,003,110 9 0,003,110 9 0,003,110 9 0,003,110 9 0,003,110 9 0,003,110 9 0,003,110 9 0,003,110 9 0,003,110 9 0,003,110 9 0,003,110 9 0,003,110 9 0,003,110 9 0,003,110 9 0,003,110 9 0,003,110 9 0,003,110 9 0,003,110 9 0,003,110 9 0,003,110 9 0,003,110 9 0,003,110 9 0,003,110 9 0,003,110 9 0,003,110 9 0,003,110 9 0,003,110 9 0,003,110 9 0,003,110 9 0,003,110 9 0,003,110 9 0,003,110 9 0,003,110 9 0,003,110 9 0,003,110 9 0,003,110 9 0,003,110 9 0,003,110 9 0,003,110 9 0,003,110 9 0,003,110 9 0,003,110 9 0,003,110 9 0,003,110 9 0,003,110 9 0,003,110 9 0,003,110 9 0,003,110 9 0,003,110 9 0,003,110 9 0,003,110 9 0,003,110 9 0,003,110 9 0,003,110 9 0,003,110 9 0,003,110 9 0,003,110 9 0,003,110 9 0,003,110 9 0,003,110 9 0,003,110 9 0,003,110 9 0,003,110 9 0,003,110 9 0,003,110 9 0,003,110 9 0,003,110 9 0,003,110 9 0,003,110 9 0,003,110 9 0,003,110 9 0,003,110 9 0,003,110 9 0,003,110 9 0,003,110 9 0,003,110 9 0,003,110 9 0,003,110 9 0,003,110 9 0,003,110 9 0,003,110 9 0,003,110 9 0,003,110 9 0,003,110 9 0,003,110 9 0,003,110 9 0,003,110 9 0,003,110 9 0,003,110 9 0,003,110 9 0,003,110 9 0,003,110 9 0,003,110 9 0,003,110 9 0,003,110 9 0,003,110 9 0,003,110 9 0,003,110 9 0,003,110 9 0,003,110 9 0,003,110 9 0,003,110 9 0,0		Σ,000,710 φ	ψ 0, 700, 100 ψ	.0,000,013			2,002,999	5,554,500	¥ 17,550,059								
	, , , , , , , , , , , , , , , , , , , ,			·	,,	,											



Local Funding for Public Libraries

- By statutory authority, Georgia Public Library Service, as a unit of the Board of Regents of the University System of Georgia, gives aid, counsel and advice to all libraries in Georgia and works in a limited supervisory capacity with the 62 public library systems.
- Local funding (including one-time funding but not capital funding) for Georgia's public libraries varied widely across the state in FY2019, from \$3.98 per capita per capita at Ohoopee Regional to \$27.33 at Dougherty County.
- The majority of the public library systems in Georgia (over 81%) received local funding that was below the statewide average of \$15.28.
- For FY2019, local funding for **all** 62 of Georgia's library systems was below the FY2018 national average of \$37.51.
- Georgia ranked 47th in the nation in local funding per capita for public libraries in FY2018.
- Eight public library systems (Bartow County Public Library, De Soto Trail Regional Library, Hart County Public Library, Kinchafoonee Regional Library System, Northwest Georgia Regional Library System, Ocmulgee Regional Library System, Ohoopee Regional Library System, and Okefenokee Regional Library System) received more state funding than local funding.
- When looking at the amount of funding provided to all Georgia libraries by state and local sources, 18% came from the state while 82% came from local sources.





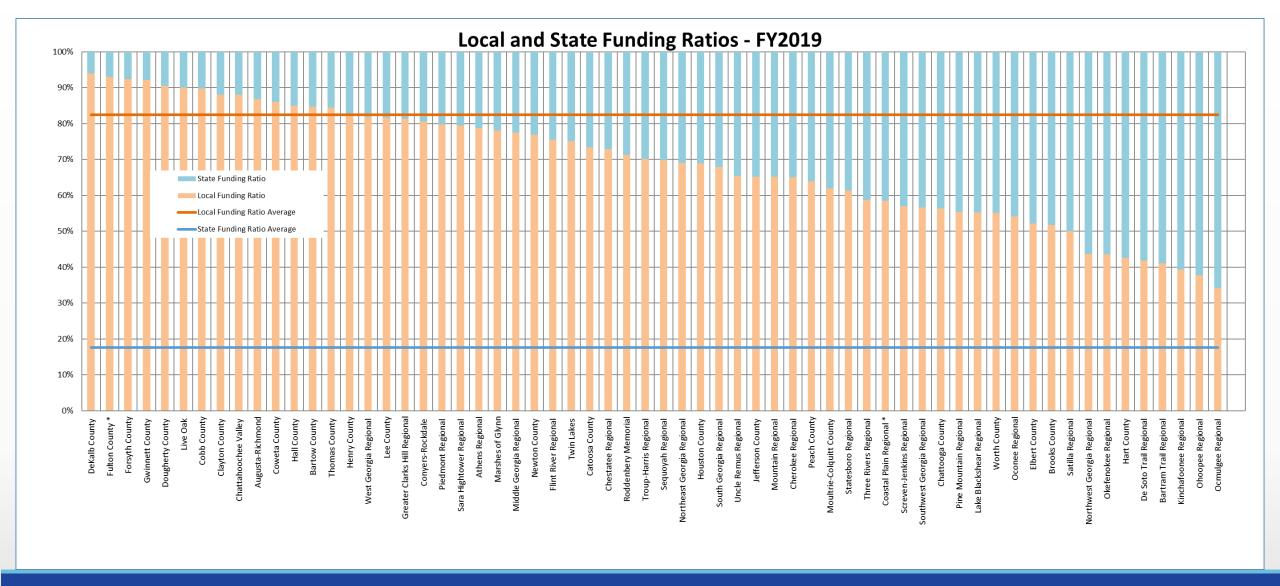


Local Funding per Capita System Detail FY2017-19

		2017			2018			2019	
Library System		Total Local Funding		Population	Total Local Funding		Population	Total Local Funding	
Athens Regional	228,317		\$ 15.85	230,417	\$ 3,653,748	\$ 15.86	232,589		\$ 14.36
Augusta-Richmond	205,246 105,603	2,688,285 1,564,748	13.10 14.82	206,057 106,686	2,649,595 1,581,698	12.86 14.83	206,620 107,725		12.66 13.85
Bartow County Bartram Trail Regional	33,464	442,495	13.22	33,510	517,446	15.44	33,522		11.15
Brooks County	15,413	140.344	9.11	15,387	136,665	8.88	15,337		8.90
Catoosa County	67,733	543,564	8.03	68,338	580,836	8.50	68,911		7.77
Chattahoochee Valley	236,833	6,775,313	28.61	238,497	7,324,567	30.71	239,915		24.59
Chattooga County	25,204	246,138	9.77	25,220	237,371	9.41	25,222		8.27
Cherokee Regional	85,839	755,293	8.80	86,122	796,143	9.24	86,315	702,221	8.14
Chestatee Regional	56,899	830,593	14.60	57,723	858,516	14.87	58,557		13.60
Clayton County	275,079	3,922,575	14.26	277,793	4,012,624	14.44	280,140		14.16
Coastal Plain Regional *	95,314	1,016,803	10.67	95,652	1,046,950	10.95	113,957		9.69
Cobb County	754,461	10,591,938	14.04	763,778	12,032,018	15.75	772,544		15.47
Conyers-Rockdale	91,679	975,713	10.64	92,869	1,114,485	12.00	94,077		11.32
Coweta County	144,098	2,162,991	15.01	146,828	2,147,026	14.62	149,702		13.36
DeKalb County De Soto Trail Regional	739,002 36,690	18,330,672 257,157	24.80 7.01	745,417 36,630	20,265,652 300.189	27.19 8.20	750,778		26.05 6.97
Dougherty County	93,315	2,474,921	26.52	93,401	2,546,027	27.26	36,541 93,393		27.33
Elbert County	19,474	188,671	9.69	19,443	187,069	9.62	19,393		8.17
Fitzgerald-Ben Hill County	17,868	281,975	15.78	17,956	281,107	15.66	10,090	150,420	0.17
Flint River Regional	266,576	3,718,797	13.95	268,647	3,560,677	13.25	270,709	3,431,390	12.68
Forsyth County	222,640	6,348,700	28.52	229,449	6,109,735	26.63	237,439		26.61
Fulton County *	1,052,908	25,457,188	24.18	1,070,062	26,843,758	25.09	1,087,425		22.70
Greater Clarks Hill Regional	185,410	2,262,350	12.20	188,851	3,120,217	16.52	192,599		16.09
Gwinnett County	930,553	18,514,952	19.90	948,365	18,016,006	19.00	966,881		18.78
Hall County	200,560	2,587,016	12.90	203,764	2,547,820	12.50	207,116		11.62
Hart County	25,809	130,196	5.04	25,900	152,752	5.90	25,967		4.00
Henry County	228,179	2,624,983	11.50	232,442	2,698,084	11.61	237,005		9.65
Houston County	156,768	919,598	5.87	159,046	947,469	5.96	161,245		5.07
Jefferson County	16,251	303,156	18.65	16,234	287,244	17.69	16,212		15.98
Kinchafoonee Regional	30,161 73,833	483,609	16.03 9.94	29,983 73,768	436,739	14.57 9.11	29,784 73,643		10.71
Lake Blackshear Regional Lee County	31,155	733,721 901,151	28.92	31,676	672,061 916,310	28.93	32,226		8.34 25.15
Live Oak	419,173	9,401,599	22.43	424,710	9,258,644	21.80	429,993	8,958,088	20.83
Marshes of Glynn	85,202	814,552	9.56	86,126	862,493	10.01	87,023		10.04
Middle Georgia Regional	229,977	3,382,811	14.71	230,542	3,619,700	15.70	230,861		14.53
Moultrie-Colquitt County	48,195	562,355	11.67	48,675	589,953	12.12	49,120		8.82
Mountain Regional	57,399	762,852	13.29	57,725	793,101	13.74	58,034	660,945	11.39
Newton County	110,493	1,075,970	9.74	112,505	1,037,881	9.23	114,680		8.18
Northeast Georgia Regional	116,091	1,281,983	11.04	116,860	1,475,434	12.63	117,638		11.64
Northwest Georgia Regional	203,860	1,307,746	6.41	205,333	1,289,982	6.28	206,617		5.56
Ocmulgee Regional	79,044	469,655	5.94	79,057	449,739	5.69	79,035		4.87
Oconee Regional	89,431	907,167	10.14	89,725	900,625	10.04	89,970		8.39
Ohoopee Regional	78,863 93,448	361,899 792,901	4.59 8.48	79,373 94,036	375,224	4.73 6.08	79,829 94,603		3.98 5.80
Okefenokee Regional Peach County	27,413	317,313	11.58	27,513	571,814 315,824	11.48	27,562		10.52
Piedmont Regional	164,982	2,304,499	13.97	168,500	2,011,025	11.48	172,304		12.37
Pine Mountain Regional	62,378	582,031	9.33	62,293	623,156	10.00	62,140	590,633	9.50
Roddenbery Memorial	26,110	411,314	15.75	26,318	402,834	15.31	26,509	349,358	13.18
Sara Hightower Regional	139,835	1,763,603	12.61	140,543	1,871,088	13.31	141,132	1,651,200	11.70
Satilla Regional	52,984	298,061	5.63	53,352	299,341	5.61	53,699	277,893	5.18
Screven-Jenkins Regional	23,609	412,380	17.47	23,634	385,499	16.31	23,633	325,360	13.77
Sequoyah Regional	307,437	3,626,858	11.80	313,479	3,875,460	12.36	320,017	3,072,786	9.60
South Georgia Regional	134,269	1,282,370	9.55	135,991	1,266,747	9.31	137,666	1,160,010	8.43
Southwest Georgia Regional	42,653	825,638	19.36	42,757	864,422	20.22	42,818	779,766	18.21
Statesboro Regional	158,190	1,608,830	10.17	160,486	1,609,783	10.03	162,951	1,400,691	8.60
Thomas County	46,166	1,034,707	22.41	46,490	1,100,543	23.67	46,779	903,612	19.32
Three Rivers Regional	149,121	1,403,479	9.41	150,468	1,358,598	9.03	151,750	1,220,512	8.04
Troup-Harris Regional Twin Lakes	106,324 46,875	882,977 531,070	8.30 11.33	107,476 47,084	924,570 551,430	8.60 11.71	108,684 47,285	874,897 506,769	8.05 10.72
Uncle Remus Regional	171,443	2,064,237	12.04	173,377	2,102,028	11.71	175,404	1,717,685	9.79
West Georgia Regional	467,577	4,666,844	9.98	475,537	5,023,213	10.56	483,794	5,354,757	11.07
Worth County	21,181	200,214	9.45	21,153	204,915	9.69	21,104	165,000	7.82
Georgia State Totals	10,508,057			10,637,029		\$ 16.41	10,766,121		\$ 15.28

Local Funding Per Capita for Georgia Public Libraries - FY2017-2019







Local and State Governmental Funding Ratios System Detail FY2019

Local an	d State Governmenta	I Funding Rat	ios for Georgia Pul	olic Libraries	- FY2019	
Library System	Total Local Funding	% Local	Total State Funding	% State	Local + State Funding	% Sum
Athens Regional	\$ 3,340,005	78.8%	\$ 901,180	21.2%	\$ 4,241,185	100%
Augusta-Richmond	2,616,100	86.8%	396,428	13.2%	\$ 3,012,528	100%
Bartow County	1,492,310	84.6%	270,822	15.4%	\$ 1,763,132	100%
Bartram Trail Regional	373,612	41.1%	534,838	58.9%	\$ 908,450	100%
Brooks County	136,527	51.8%	127,103	48.2%	\$ 263,630	100%
Catoosa County	535,463	73.3%	194,557	26.7%	\$ 730,020	100%
Chattahoochee Valley	5,899,246	88.0%	803,879	12.0%	\$ 6,703,125	100%
Chattooga County	208,482	56.3%	161,543	43.7%	\$ 370,025	100%
Cherokee Regional	702,221	65.1%	376,761	34.9%	\$ 1,078,982	100%
Chestatee Regional	796,360	72.9%	295,796	27.1%	\$ 1,092,156	100%
Clayton County	3,965,529	88.1%	536,152	11.9%	\$ 4,501,681	100%
Coastal Plain Regional *	1,104,687	58.5%	783,039	41.5%	\$ 1,887,726	100%
Cobb County	11,950,162	89.8%	1,359,732	10.2%	\$ 13,309,894	100%
Conyers-Rockdale	1,065,246	80.5%	257,253	19.5%	\$ 1,322,499	100%
Coweta County	1,999,969	86.0%	325,345	14.0%	\$ 2,325,314	100%
DeKalb County	19,560,195	94.0%	1,249,332	6.0%	\$ 20,809,527	100%
De Soto Trail Regional	254,540	41.8%	353,928	58.2%	\$ 608,468	100%
Oougherty County	2,552,741	90.5%	267,189	9.5%	\$ 2,819,930	100%
Elbert County	158,428	52.1%	145,481	47.9%	\$ 303,909	100%
lint River Regional	3,431,390	75.5%	1,112,491	24.5%	\$ 4,543,881	100%
orsyth County	6,318,629	92.4%	521,154	7.6%	\$ 6,839,783	100%
Fulton County *	24,682,325	93.0%	1,864,668	7.0%	\$ 26,546,993	100%
Greater Clarks Hill Regional	3,099,698	81.3%	713,573	18.7%	\$ 26,546,993	100%
Gwinnett County	18,155,865	92.1%	1,555,453	7.9%	\$ 3,813,271	100%
Hall County		92.1% 84.9%		7.9% 15.1%		100%
	2,406,097		426,503			
Hart County	103,800	42.5%	140,365	57.5%	\$ 244,165	100%
lenry County	2,286,246	82.4%	488,296	17.6%	\$ 2,774,542	100%
louston County	817,200	68.9%	368,858	31.1%	\$ 1,186,058	100%
efferson County	259,097	65.2%	138,089	34.8%	\$ 397,186	100%
(inchafoonee Regional	318,863	39.3%	491,482	60.7%	\$ 810,345	100%
ake Blackshear Regional	614,213	55.3%	496,607	44.7%	\$ 1,110,820	100%
ee County	810,351	81.7%	181,413	18.3%	\$ 991,764	100%
ive Oak	8,958,088	90.1%	987,190	9.9%	\$ 9,945,278	100%
Marshes of Glynn	874,105	78.1%	244,409	21.9%	\$ 1,118,514	100%
/liddle Georgia Regional	3,353,974	77.4%	977,489	22.6%	\$ 4,331,463	100%
Moultrie-Colquitt County	433,386	61.9%	266,881	38.1%	\$ 700,267	100%
Nountain Regional	660,945	65.2%	353,068	34.8%	\$ 1,014,013	100%
Newton County	938,452	76.9%	282,648	23.1%	\$ 1,221,100	100%
lortheast Georgia Regional	1,369,517	69.1%	613,448	30.9%	\$ 1,982,965	100%
lorthwest Georgia Regional	1,148,887	43.7%	1,482,859	56.3%	\$ 2,631,746	100%
Ocmulgee Regional	385,284	34.2%	742,439	65.8%	\$ 1,127,723	100%
Oconee Regional	754,711	54.1%	639,683	45.9%	\$ 1,394,394	100%
Dhoopee Regional	317,588	37.7%	523,960	62.3%	\$ 841,548	100%
Okefenokee Regional	548,998	43.6%	711,120	56.4%	\$ 1,260,118	100%
Peach County	289,860	63.9%	163,886	36.1%	\$ 453,746	100%
Piedmont Regional	2,131,097	79.8%	541,036	20.2%	\$ 2,672,133	100%
Pine Mountain Regional	590,633	55.4%	476,446	44.6%	\$ 1,067,079	100%
Roddenbery Memorial	349,358	71.2%	141,152	28.8%	\$ 490,510	100%
Bara Hightower Regional	1,651,200	71.2%	427,132	20.6%	\$ 2,078,332	100%
sara Hightower Regional Satilla Regional	277,893	50.1%	277,064	49.9%	\$ 2,078,332	100%
		50.1%				
Screven-Jenkins Regional	325,360		245,582	43.0%	\$ 570,942	100%
Sequoyah Regional	3,072,786	69.8%	1,330,797	30.2%	\$ 4,403,583	100%
outh Georgia Regional	1,160,010	68.0%	546,719	32.0%	\$ 1,706,729	100%
outhwest Georgia Regional	779,766	56.6%	597,849	43.4%	\$ 1,377,615	100%
Statesboro Regional	1,400,691	61.4%	881,457	38.6%	\$ 2,282,148	100%
homas County	903,612	84.4%	166,616	15.6%	\$ 1,070,228	100%
hree Rivers Regional	1,220,512	58.7%	857,679	41.3%	\$ 2,078,191	100%
roup-Harris Regional	874,897	70.2%	371,302	29.8%	\$ 1,246,199	100%
win Lakes	506,769	75.2%	167,444	24.8%	\$ 674,213	100%
Incle Remus Regional	1,717,685	65.5%	905,683	34.5%	\$ 2,623,368	100%
Vest Georgia Regional	5,354,757	81.8%	1,189,886	18.2%	\$ 6,544,643	100%
Vorth County	165,000	55.1%	134,349	44.9%	\$ 299,349	100%
Georgia Totals	\$ 164,531,418	82.4%	\$ 35,086,583	17.6%	\$ 199,618,001	100%



State and Local Funding for Library Facilities

Georgia's Public Library Planning and Construction Program

- A match program assisting in new library construction as well as renovations and additions sponsored by Georgia State Financing and Investment Commission in funding for construction of public libraries and implementation of capital outlay programs
- Funded or completed over 77 projects in 57 counties since FY2005 with 22 projects in the planning process, awaiting awards
 - 22 central libraries and 55 branch libraries
 - 35 new libraries and 42 additions and/or renovated libraries
- Total grant funding between FY2005 and FY2019 has been approximately \$117 million
- Total local match funding between FY2005 and FY2019 has been approximately \$152 million
- Total project costs have been over \$269 million funded and completed

Maintenance Repair and Renovation (MR&R) Program


- FY2019 Granted \$3.75 million matched with \$2.1 million in local contributions, currently assisting over 42 libraries
 45 individual projects in 36 counties
- FY2018 Granted \$4.0 million matched with \$1.9 million in local contributions, currently assisting over 44 libraries
 54 individual projects in 38 counties
- FY2017 Granted \$2.0 million matched with \$1.2 million in local contributions, currently assisting over 50 libraries
 - 54 individual projects in 33 counties



Library Planning and Construction Detail

Libra	ry Planning and Construction FY2	015-2019							
FY	Library System	Project Name	C=Central B=Branch	N=New A=Add.	City	County	State Share	Local Share	Total Project Cost
2015	Flint River Regional Library	Barnesville-Lamar County Library	В	Α	Barnesville	Lamar	\$1,385,000	\$583,000	\$1,968,000
2015	Mountain Regional	Mountain Regional Library	С	Α	Young Harris	Towns	\$900,000	\$100,000	\$1,000,000
2015	Troup Harris Regional	Hogansville Public Library	В	N	Hogansville	Troup	\$2,000,000	\$1,215,000	\$3,215,000
2015	West Georgia Regional	Villa Rica Library	В	N	Villa Rica	Carroll	\$500,000	\$1,215,000	\$1,715,000
2016	Cobb County Public	East Marietta Branch	В	N	Marietta	Cobb	\$2,000,000	\$6,640,000	\$8,640,000
2016	Forsyth County Public	Sharon Forks Public Library	В	Α	Cumming	Forsyth	\$2,000,000	\$3,477,000	\$5,477,000
2016	Greater Clarks-Hill	Harlem Public Library	В	N	Harlem	Columbia	\$2,000,000	\$1,750,000	\$3,750,000
2016	Three Rivers Regional	Charlton County Public Library	В	Α	Folkston	Charlton	\$565,000	\$107,000	\$672,000
2016	Troup Harris Regional	Harris County Public Library	В	N	Hamilton	Harris	\$2,000,000	\$2,825,000	\$4,825,000
2016	West Georgia Regional	Villa Rica Library	В	N	Villa Rica	Carroll	\$1,500,000	\$1,215,000	\$2,715,000
2017	Athens Regional	Bogart Public	В	Α	Bogart	Oconee	\$1,800,000	\$950,000	\$2,750,000
2017	Dougherty County Public	Northwest Public Library	В	Α	Albany	Dougherty	\$2,000,000	\$4,610,000	\$6,610,000
2017	South Georgia Regional	South Georgia Regional Library	С	Α	Valdosta	Lowndes	\$2,000,000	\$1,100,000	\$3,100,000
2017	West Georgia Regional	Neva Lomason Memorial Library	С	Α	Carrollton	Carroll	\$2,000,000	\$1,500,000	\$3,500,000
	Marshes of Glynn Libraries	Brunswick Central Library	С	Α	Brunswick	Glynn	\$2,000,000	\$2,400,000	\$4,400,000
2018	Middle Georgia Regional Library	Jones County Public Library	В	Α	Gray	Jones	\$1,300,000	\$450,000	\$1,750,000
2018	Moultrie-Colquitt County Library	Moultrie-Colquitt County Library	С	Α	Moultrie	Colquitt	\$1,386,000	\$585,000	\$1,971,000
2018	Roddenbery Memorial Library	Roddenbery Memorial Library	С	Α	Cairo	Grady	\$2,000,000	\$960,000	\$2,960,000
2019	Chestatee Regional	Lumpkin County Library	С	N	Dahlonega	Lumpkin	\$2,000,000	\$1,750,000	\$3,750,000
2019	Cobb County Public	Switzer Library	С	Α	Marietta	Cobb	\$2,000,000	\$6,000,000	\$8,000,000
2019	Hall County Library System	Hall County Library	С	Α	Gainesville	Hall	\$2,000,000	\$1,558,000	\$3,558,000
2019	Newton County	Covington Public Library	С	Α	Covington	Newton	\$900,000	\$100,000	\$1,000,000
2019	Uncle Remus Regional	WH Stanton Memorial	В	Α	Social Circle	Walton	\$1,640,000	\$840,000	\$2,480,000
					Projects Funded	FY2015-19	\$37,876,000	\$41,930,000	\$79,806,000
					Projects Funded	FY2005-19	\$117,514,647	\$151,778,160	\$269,292,807

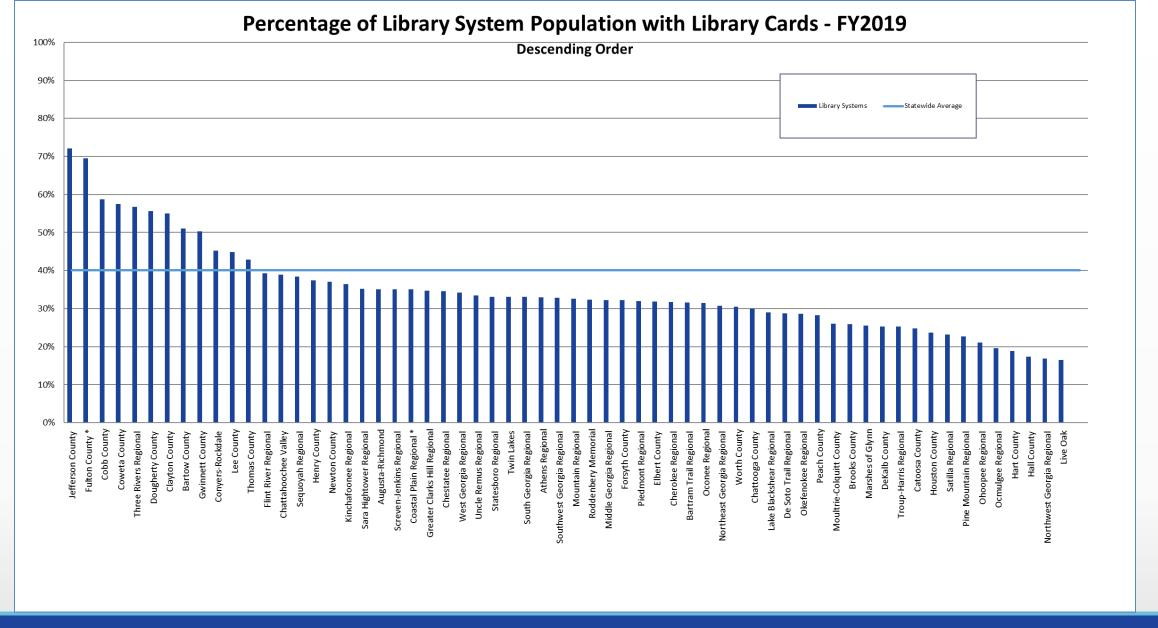
Projects completed or t	funded after June 30, 2005
	2019
Projects	77
Systems	36
Counties	57
Centrals	22
Branches	55
News	35
Adds	42
Local Share Total	\$151,778,160
State Share Total	\$117,514,647
Total Project Cost	\$269,292,807

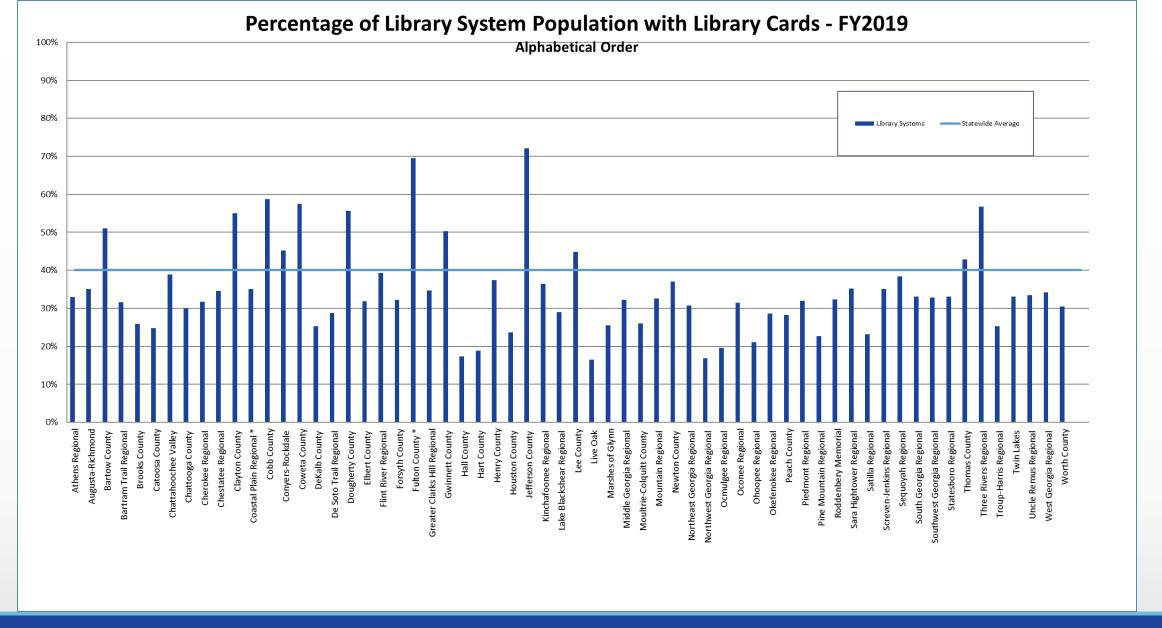


Library Cards and Circulation

- In FY2019, 4,309,531 individuals in Georgia held public library cards, a less than 1% increase over FY2018. The latest Georgia QuickFacts from the U.S. Census (2015-2019) reported a total of 3,758,798 Georgia households, resulting in an average of 1.15 registered public library patrons per Georgia household.
- 40% of all Georgians are registered public library patrons, a number which has been holding steady.
- Library systems that participate in Georgia Public Library Service's PINES automation and lending network counted 1,944,436 active PINES library cards as of June 30, 2019. PINES circulation was 15,774,409 for FY2019.
- More than half of all registered public library patrons in Georgia live in a county that is part of a library system that participates in PINES.
- Georgia libraries circulated just slightly less than 36 million library items or 3.34 items per capita in FY2019, which is a small decrease of 2% from FY2018. Several library systems had large increases and several had large decreases which mostly offset each other. Some systems are now able to provide more accurate circulation statistics which also accounts for the decrease.
- Georgia ranked 49th among states in circulation per capita in FY2018. The national average for FY2018 was 6.87.





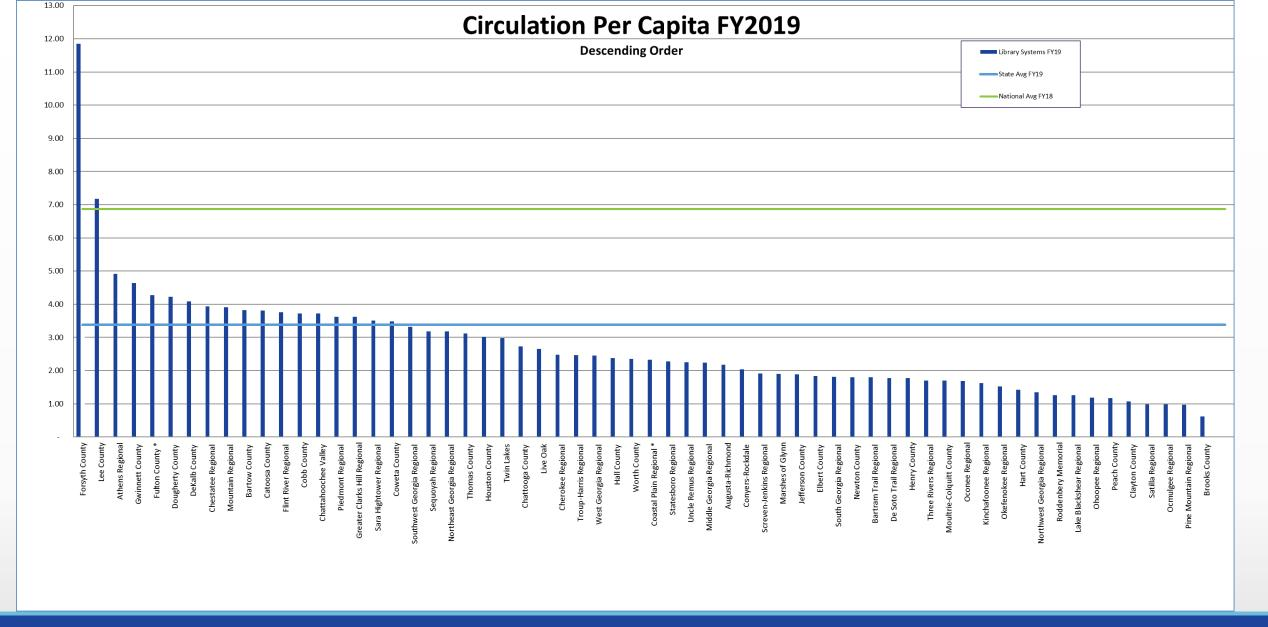




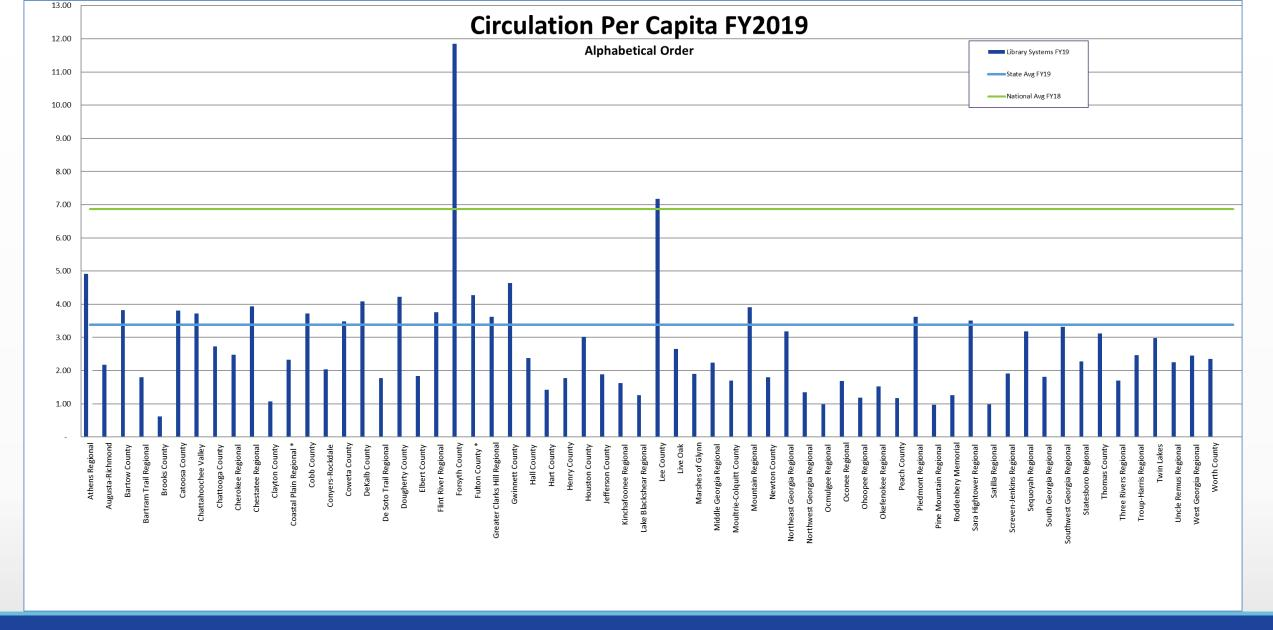
Population with Library Cards System Detail FY2017-19

ibrary System thens Regional ugusta-Richmond sartow County sartram Trail Regional trooks County actoosa County	Card Holders 73,234	2017 Population			2018			2019		Percentage Chan
Athens Regional Augusta-Richmond Bartow County Sartram Trail Regional Brooks County	73,234	Population								
Athens Regional Augusta-Richmond Bartow County Sartram Trail Regional Brooks County	73,234	Population								in Card Holders
Augusta-Richmond Bartow County Bartram Trail Regional Brooks County				Card Holders	Population		Card Holders			from 2018 to 201
Bartow County Bartram Trail Regional Brooks County	75 400	228,317	32%	75,099	230,417	33%	76,710	232,589		2%
Bartram Trail Regional Brooks County	75,188	205,246	37%	73,832	206,057	36%	72,426	206,620	35%	-2%
Bartram Trail Regional Brooks County	60,706	105,603	57%	63,622	106,686	60%	54,965	107,725	51%	-14%
Brooks County	10,931	33,464	33%	10,764	33,510	32%	10,598	33,522	32%	-2%
	4,182	15,413	27%	4,128	15,387	27%	3,968	15,337	26%	-4%
	15,515	67,733	23%	16,253	68,338	24%	17,065	68,911		5%
Chattahoochee Valley	146,996	236,833	62%	130,686	238,497	55%	93,254	239,915		-29%
			29%					259,910	3976	
Chattooga County	7,345	25,204		7,462	25,220	30%	7,577	25,222	30%	2%
Cherokee Regional	24,917	85,839	29%	26,071	86,122	30%	27,394	86,315		5%
Chestatee Regional	19,650	56,899	35%	20,136	57,723	35%	20,248	58,557		1%
Clayton County	151,253	275,079	55%	150,765	277,793	54%	154,009	280,140		2%
Coastal Plain Regional *	33,199	95,314	35%	32,842	95,652	34%	39,908	113,957	35%	22%
Cobb County	327,918	754,461	43%	453,787	763,778	59%	454,015	772,544	59%	0%
Conyers-Rockdale	42,825	91,679	47%	43,018	92,869	46%	42,505	94,077	45%	-1%
Coweta County	86,361	144,098	60%	86,484	146,828	59%	85,978	149,702	57%	-1%
DeKalb County	200,806	739,002	27%	195,711	745,417	26%	189,912	750,778		-3%
De Soto Trail Regional	10,705	36,690	29%		36,630	29%	10,516	36,541		-1%
Novaborty County				10,673						-1%
Oougherty County	51,822	93,315	56%	52,192	93,401	56%	51,972	93,393	56%	
Ibert County	6,293	19,474	32%	6,206	19,443	32%	6,176	19,393	32%	0%
itzgerald-Ben Hill County	7,610	17,868	43%	7,582	17,956	42%				
lint River Regional	104,859	266,576	39%	105,074	268,647	39%	106,282	270,709		1%
orsyth County	78,662	222,640	35%	70,934	229,449	31%	76,460	237,439		8%
ulton County *	626,650	1,052,908	60%	648,128	1,070,062	61%	755,588	1,087,425	69%	17%
Greater Clarks Hill Regional	65,595	185,410	35%	66,372	188,851	35%	66,835	192,599	35%	1%
Swinnett County	493,881	930,553	53%	470,770	948,365	50%	486,859	966,881		3%
Hall County	49,533	200,560	25%	48,753	203,764	24%	35,904	207,116		-26%
Hart County	4,879	25,809	19%	4,879	25,900	19%	4,886	25,967	19%	0%
lenry County	71,548	228,179		85,287	232,442	37%	88,609	237,005		4%
louston County	45,634	156,768	29%	45,278	159,046	28%	38,099	161,245		-16%
efferson County	11,272	16,251	69%	11,520	16,234	71%	11,680	16,212		1%
Kinchafoonee Regional	11,483	30,161	38%	11,144	29,983	37%	10,845	29,784		-3%
ake Blackshear Regional	22,046	73,833	30%	21,653	73,768	29%	21,398	73,643		-1%
ee County	13,963	31,155	45%	14,311	31,676	45%	14,471	32,226	45%	1%
ive Oak	214,673	419,173	51%	106,695	424,710	25%	70,948	429,993	16%	-34%
Marshes of Glynn	22,703	85,202	27%	22,567	86,126	26%	22,167	87,023	25%	-2%
Middle Georgia Regional	83,304	229,977	36%	75,832	230,542	33%	74,395	230,861	32%	-2%
Moultrie-Colquitt County	13,245	48,195	27%	12,931	48,675	27%	12,783	49,120		-1%
Nountain Regional	18,690	57,399	33%	19,339	57,725	34%	18,888	58,034		-2%
lewton County		110,493	40%			39%	42,491			-3%
	43,992			43,710	112,505			114,680		
lortheast Georgia Regional	35,774	116,091	31%	35,821	116,860	31%	36,174	117,638		1%
lorthwest Georgia Regional	31,298	203,860	15%	33,126	205,333	16%	34,800	206,617	17%	5%
Ocmulgee Regional	16,417	79,044	21%	15,979	79,057	20%	15,460	79,035		-3%
Oconee Regional	28,635	89,431	32%	28,508	89,725	32%	28,310	89,970	31%	-1%
Dhoopee Regional	17,278	78,863	22%	17,168	79,373	22%	16,825	79,829	21%	-2%
Okefenokee Regional	25,820	93,448	28%	27,122	94,036	29%	27,041	94,603	29%	0%
each County	8,111	27,413	30%	8,035	27,513	29%	7,794	27,562		-3%
Piedmont Regional	51,917	164,982	31%	53,224	168,500	32%	55,069	172,304		3%
Pine Mountain Regional	14,640	62,378	23%	14,364	62,293	23%	14,074	62,140	23%	-2%
Roddenbery Memorial	9,046	26,110	35%	8,797	26,318	33%	8,560	26,509	32%	-3%
Sara Hightower Regional	51,172	139,835	37%	49,654	140,543	35%	49,606	141,132	35%	-3% 0%
Satilla Regional	12,639	52,984	24%	12,763	53,352	24%	12,415	53,699	23%	-3%
Screven-Jenkins Regional	8,642	23,609	37%	8,496	23,634	36%	8,278	23,633	35%	-3%
Sequoyah Regional	110,976	307,437	36%	119,326	313,479	38%	122,974	320,017	38%	3%
South Georgia Regional	45,282	134,269	34%	44,771	135,991	33%	45,518	137,666	33%	2%
Southwest Georgia Regional	15,498	42,653	36%	14,736	42,757	34%	14,041	42,818	33%	-5%
Statesboro Regional	52,714	158,190	33%	54,287	160,486	34%	53,990	162,951	33%	-1%
homas County	20,313	46,166	44%	20,154	46,490	43%	20,063	46,779	43%	0%
Three Rivers Regional	88,762	149,121	60%	85,765	150,468	57%	86,065	151,750	57%	0%
roup-Harris Regional	27,058	106,324	25%	27,127	107,476	25%	27,413	108,684	25%	1%
win Lakes	15,122	46,875	32%	15,809	47,084	34%	15,666	47,285	33%	-1%
Incle Remus Regional	58,672	171,443	34%	58,831	173,377	34%	58,604	175,404	33%	0%
Vest Georgia Regional	162,486	467,577	35%	163,774	475,537	34%	165,576	483,794	34%	1%
Vorth County	6,545	21,181	31%	6,468	21,153	31%	6,431	21,104	30%	-1%
Statewide	4,268,885	10,508,057	41%	4,276,595	10,637,029	40%	4,309,531	10,766,121	40%	1%











Circulation per Capita System Detail FY2017-19

		2017			2018			2019	
Library System	Circulation	System Population	Per Capita	Circulation	System Population	Per Capita	Circulation	System Population	Per Capita
Athens Regional	1,196,025	228,317	5.24	1,187,749	230,417	5.15	1,142,835	232,589	4.9
Augusta-Richmond	452,092	205,246	2.20	442,307	206,057	2.15	450,606	206,620	2.1
Bartow County	422,308	105,603	4.00	419,599	106,686	3.93	411,665	107,725	3.8
Bartram Trail Regional	123,807	33,464	3.70	65,881	33,510	1.97	60,242	33,522	1.8
Brooks County	16,128	15,413	1.05	21,839	15,387	1.42	9,525	15,337	0.6
Catoosa County	260,764	67,733	3.85	257,818	68,338	3.77	262,552	68,911	3.8
Chattahoochee Valley	860,687	236,833	3.63	876,552	238,497	3.68	893,061	239,915	3.7
Chattooga County	86,322	25,204	3.42	72,174	25,220	2.86	68,918	25,222	2.7
Cherokee Regional	209,999	85,839	2.45	211,330	86,122	2.45	214,028	86,315	2.4
Chestatee Regional	230,103		4.04	227,826	57,723	3.95	230,708	58,557	3.9
Clayton County	454,004	275,079	1.65	347,430	277,793	1.25	299,635	280,140	1.0
Coastal Plain Regional *	275,882	95,314	2.89	256,895	95,652	2.69	265,415	113,957	2.3
Cobb County	2,924,985	754,461	3.88	2,763,003	763,778	3.62	2,876,778	772,544	3.7
Conyers-Rockdale	388,087	91,679	4.23	241,232	92,869	2.60	191,591	94,077	2.0
Coweta County	507,131	144,098	3.52	504,464	146,828	3.44	521,704	149,702	3.4
DeKalb County	2,700,268	739,002	3.65	2,738,730	745,417	3.67	3,071,715	750,778	4.0
De Soto Trail Regional	78,919	36,690	2.15	76,462	36,630	2.09	65,012	36,541	1.7
Dougherty County	428,135	93,315		422,859	93,401	4.53	394,875	93,393	4.2
Elbert County	39,159	19,474		43,924	19,443	2.26	35,562	19,393	1.8
Fitzgerald-Ben Hill County	54,358	17,868		46,064	17,956	2.57			
Flint River Regional	1,013,370			1,038,111	268,647	3.86	1,017,267	270,709	3.
Forsyth County	2,436,854	222,640	10.95	2,439,727	229,449	10.63	2,812,746	237,439	11.8
Fulton County *	2,977,441	1,052,908		3,681,185	1,070,062	3.44	4,652,606	1,087,425	4.2
Greater Clarks Hill Regional	677,871	185,410		680,715	188,851	3.60	696,089	192,599	3.0
Gwinnett County	4,679,154	930,553	5.03	4,426,409	948,365	4.67	4,479,371	966,881	4.0
Hall County	524,867	200,560		626,911	203,764	3.08	491,179	207,116	2.3
Hart County	34,828	25,809		36,195	25,900	1.40	36,838	25,967	1.4
Henry County	403,367	228,179		409,546	232,442	1.76	419,324	237,005	1.
Houston County	461,120	156,768		470,010	159,046	2.96	485,768	161,245	3.0
Jefferson County	65,601	16,251	4.04	37,092	16,234	2.28	30,545	16,212	1.8
Kinchafoonee Regional	78,263	30,161	2.59	47,634	29,983	1.59	48,268	29,784	1.6
Lake Blackshear Regional	98,605	73,833	1.34	88,097	73,768	1.19	92,701	73,643	1.2
Lee County	236,788	31,155	7.60	218,953	31,676	6.91	231,059	32,226	7.1
Live Oak	1,492,386	419,173	3.56	1,342,497	424,710	3.16	1,141,433	429,993	2.6
Marshes of Glynn	203,586	85,202	2.39	202,363	86,126	2.35	164,816	87,023	1.8
Middle Georgia Regional	625,746	229,977	2.72	583,344	230,542	2.53	517,488	230,861	2.2
Moultrie-Colquitt County	94,197	48,195	1.95	78,576	48,675	1.61	83,363	49,120	1.7
Mountain Regional	286,214	57,399	4.99	320,189	57,725	5.55	227,115	58,034	3.9
Newton County	287,465	110,493	2.60	246,103	112,505	2.19	206,508	114,680	1.8
Northeast Georgia Regional	396,039	116,091	3.41	375,660	116,860	3.21	373,668	117,638	3.
Northwest Georgia Regional	306,251	203,860	1.50	300,326	205,333	1.46	279,477	206,617	1.3
Ocmulgee Regional	86,453	79,044		78,441	79,057	0.99	77,633	79,035	0.
Oconee Regional	223,701	89,431	2.50	158,317	89,725	1.76	151,807	89,970	1.0
Ohoopee Regional	101,339 148,181	78,863 93,448	1.29 1.59	96,800 140,674	79,373	1.22	94,425 144,075	79,829	1.1
Okefenokee Regional Peach County	148,181 40,102	93,448 27,413	1.59	140,674 35,497	94,036 27,513	1.50 1.29	144,075 32,200	94,603 27,562	1.9
Piedmont Regional	619,241	164,982	3.75			3.40	623,652		3.0
	619,241	164,982 62,378		573,154 63,709	168,500 62,293	1.02		172,304	0.
Pine Mountain Regional Roddenbery Memorial	55,406	62,378 26,110		40,801	62,293 26,318	1.02	60,329 33,447	62,140 26,509	1.:
Sara Hightower Regional	535,843	139,835	3.83	507,633	140,543	3.61	495,853	141,132	3.
Satilla Regional	49,091	52,984	0.93			1.25	52,804		0.
Screven-Jenkins Regional	50,871	23,609	2.15	66,576 46,009	53,352 23,634	1.25	52,804 45,246	53,699 23,633	1.
Sequoyah Regional	942,800	307,437	3.07	958,167	313,479	3.06	1,016,768	320,017	3.
South Georgia Regional	274,974	134,269		251,335	135,991	1.85	249,888	137,666	1.
Southwest Georgia Regional	160,283	134,269	3.76	151,076	42,757	3.53	142,045	42,818	3.
Statesboro Regional	375,550	158,190		347,755	160,486	2.17	371,378	162,951	2.
Thomas County	170,784	46,166	3.70	172,480	46,490	3.71	145,952	46,779	3.
Three Rivers Regional	279,146		1.87	271,635	150,468	1.81	258,519	151,750	1.
roup-Harris Regional	239,548		2.25	259,260	107,476	2.41	267,888	108,684	2.
roup-Harris Regional	239,548 149,127	46.875	3.18	259,260	47.084	3.18		47.285	2.
							140,860		
Uncle Remus Regional	442,691 1,320,773	171,443	2.58 2.82	395,398	173,377	2.28 3.14	393,840	175,404	2.
Vest Georgia Regional		467,577		1,492,938	475,537		1,183,427	483,794	2.
North County	66,598	21,181	3.14	56,600	21,153	2.68	49,664	21,104	2.
Statewide	35,490,609	10,508,057	3.38	35,187,554	10,637,029	3.31	35,985,756	10,766,121	3.



Resource Sharing—Interlibrary Loans and Courier Service

- Public libraries provide lending services to their card holders. Each time a user checks out an item, it is considered a circulation. Another type of circulation, which requires at least three times the workload of a circulation, is Interlibrary Loan. This is a service where a user of one library can borrow books that are owned by another library. The user makes a request with their local library, which identifies libraries that own the desired item, places the request, receives the item, makes it available to the user, and arranges for its return.
- Georgia Online Database (GOLD) GPLS coordinates the interlibrary loaning of books and other materials between libraries of all types including academic, public, technical schools and special libraries. Over 200 institutions loaned and borrowed over 34,685 items between each other in FY2019.
- GPLS contracts for library **courier service**, which transported **1,706,465** library materials in FY2019, visiting every headquarters library five (5) days per week. This includes Interlibrary Loan items as well as PINES system-to-system items being transported across the state.
- Both Interlibrary Loan and PINES system-to-system loans require the librarian to receive the request, pull the book from the shelves, check it out of the online library catalog, and prepare a mailing package or a PINES courier package to send the item to the requesting library. This work is overlooked when using only circulation as a statistic for workload of the library staff, but it accounted for 784,768 items sent to other library systems for patron use. Of these loans, 767,704 were processed through the Georgia Library PINES network.

Public Library Materials Loaned System Detail FY2019

	Public Library Materials	S Loaned FY2019	
Library System	Total Circulation	Interlibrary Loan Lending	PINES Lending
Athens Regional	1,142,835	1142	2828
Augusta-Richmond	450,606	158	1595
Bartow County	411,665	368	
Bartram Trail Regional	60,242	2	365
Brooks County	9,525		521
Catoosa County	262,552	0	734
Chattahoochee Valley	893,061	819	
Chattooga County	68,918	116	400
Cherokee Regional	214,028	0	1186
Chestatee Regional	230,708	99	1360
Clayton County	299,635	153	2245
Coastal Plain Regional *	265,415	206	1903
Cobb County	2,876,778	149	13
Conyers-Rockdale	191,591	286	
Coweta County	521,704	255	
DeKalb County	3,071,715	1352	
De Soto Trail Regional	65,012	0	811
Dougherty County	394,875	1004	3187
Elbert County	35,562	179	290
Flint River Regional	1,017,267	99	3498
Forsyth County	2,812,746	933	
Fulton County *	4,652,606	2472	0704
Greater Clarks Hill Regional	696,089	115	2761
Gwinnett County	4,479,371	1167	2010
Hall County	491,179	472	3816
Hart County	36,838	0	171
Henry County	419,324	226	1758
Houston County	485,768	210	1978
Jefferson County	30,545	140	430
Kinchafoonee Regional Lake Blackshear Regional	48,268 92,701	140	886
_ake Blacksnear Regional _ee County		2	
Live Oak	231,059 1,141,433	10	1076 5934
	164,816	9	
Marshes of Glynn Middle Georgia Regional	517,488	370	505 3352
Moultrie-Colquitt County	83,363	53	352
Mountain Regional	227,115	360	1441
Newton County	206,508	12	509
Northeast Georgia Regional	373,668	201	1949
Northwest Georgia Regional	279,477	128	1026
Ocmulgee Regional	77,633	0	594
Oconee Regional	151,807	325	1332
Ohoopee Regional	94,425	160	765
Okefenokee Regional	144,075	20	613
Peach County	32,200	3	547
Piedmont Regional	623,652	2	2734
Pine Mountain Regional	60,329	210	619
Roddenbery Memorial	33,447	11	82
Sara Hightower Regional	495,853	387	2035
Satilla Regional	52,804	0	504
Screven-Jenkins Regional	45,246	27	449
Sequoyah Regional	1,016,768	654	770
South Georgia Regional	249,888	5	1106
Southwest Georgia Regional	142,045	118	1353
Statesboro Regional	371,378	431	2376
Thomas County	145,952	408	932
Three Rivers Regional	258,519	433	1838
Froup-Harris Regional	267,888	127	1505
Twin Lakes	140,860	2	786
Uncle Remus Regional	393,840	374	2207
West Georgia Regional	1,183,427	100	4760
Worth County	49,664	0	240
Statewide	35,985,756	17,064	767,704



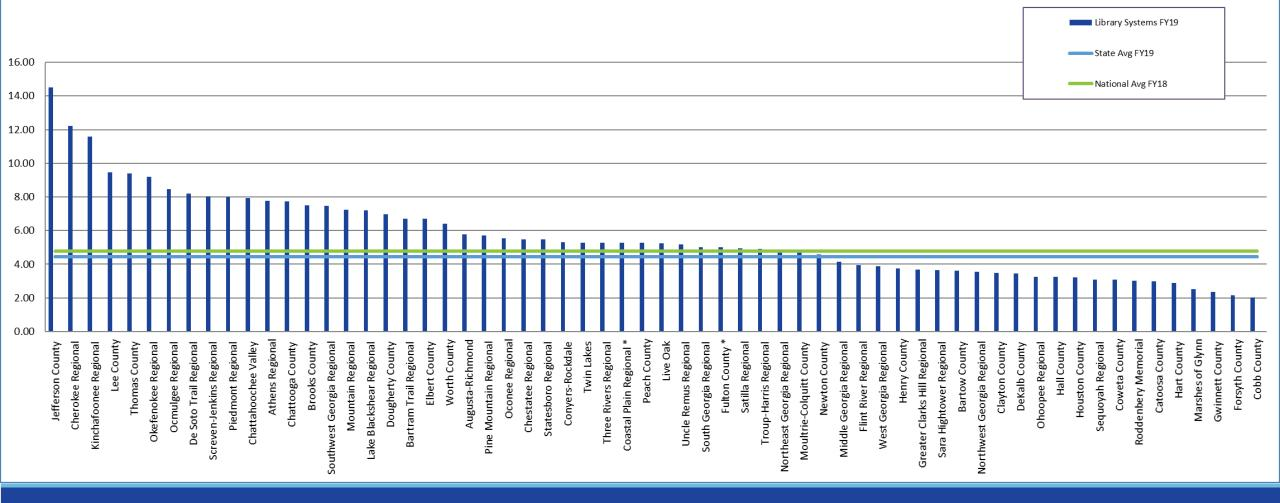
Public Access Computers and Wi-Fi

- Public Library internet computers were used almost 11 million times in FY2019. While this was down 12% from FY2018, this is primarily due to numerous libraries being closed for renovation at Fulton County Library System. Libraries are also reporting anecdotally that they are seeing an increase in patrons bringing in their own personal devices rather than using the library computers.
- There were 9,547 public computer workstations with high-speed internet access in Georgia public libraries at the close of FY2019.
- All public access internet computers have access to GALILEO databases.
- The total of GALILEO online database usage is 1,320,564 and included Mango language sessions, Learning Express sessions, TumbleBooks, and Gale Legal Forms.
- In FY2019, all Georgia public library buildings provided wireless services for library users. Total wireless sessions used (estimated, based on 330 tracking libraries) was 4,824,449.
- NOTE: The following Charts and Spreadsheets on "Public Access Computers" use do not include use from patrons' wireless devices.



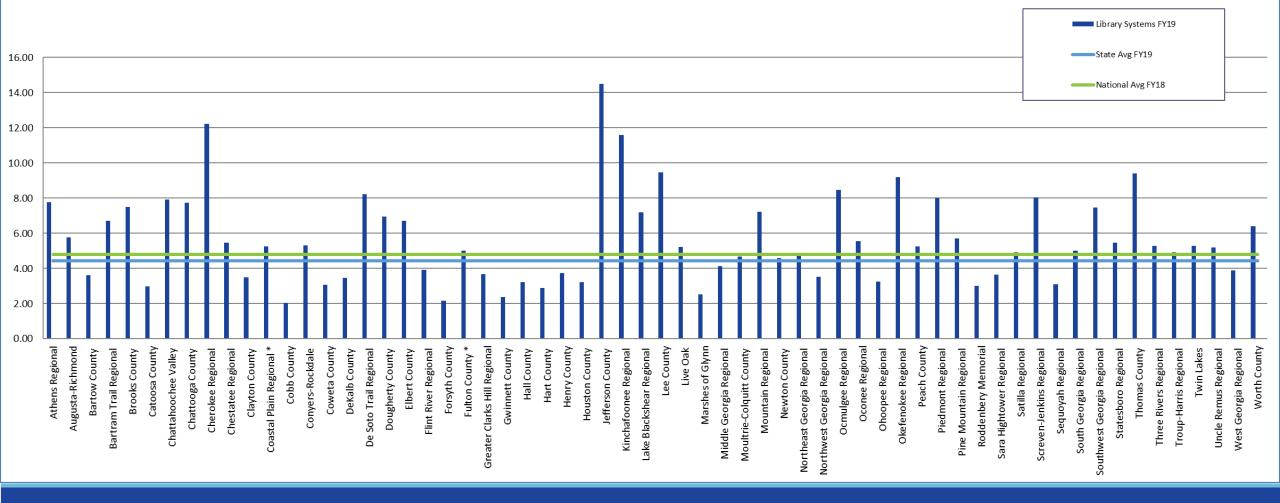
Public Access Computers per 5,000 Population for FY2019

Descending Order



Public Access Computers per 5,000 Population for FY2019

Alphabetical Order





Public Access Computers per 5,000 Population System Detail FY2017-19

			omputoro per o,	000 Population		Dianico i izo		2010	
	Public	2017 System	Per 5,000	Public	2018 System	Per 5,000	Public	2019 System	Per 5,000
Library System	Computers	Population	Population	Computers	Population	Population	Computers	Population	Population
Athens Regional	375	228,317	8.21	330	230,417	7.16	362	232,589	7.1
Augusta-Richmond	236	205,246	5.75	236	206,057	5.73	238	206,620	5.
Bartow County	84	105,603	3.98	84	106,686	3.94	78	107,725	3.6
Bartram Trail Regional	43	33,464	6.42	46	33,510	6.86	45	33,522	6.
Brooks County	23	15,413	7.46	23	15,387	7.47	23	15,337	7.:
Catoosa County	45	67,733	3.32	39	68,338	2.85	41	68,911	2.9
Chattahoochee Valley	399	236,833	8.42	387	238.497	8.11	380	239,915	7.
Chattooga County	40	25,204	7.94	40	25,220	7.93	39	25,222	7.
Cherokee Regional	163	85,839	9.49	211	86,122	12.25	211	86,315	12.2
Chestatee Regional	58	56,899	5.10	60	57,723	5.20	64	58,557	5.4
	289	275,079	5.25	198	277,793	3.56	195	280,140	3.4
Clayton County	95	95,314	4.98	96	95,652	5.02	120	113,957	5.2
Coastal Plain Regional *	320			319					
Cobb County	98	754,461 91.679	2.12 5.34	109	763,778 92.869	2.09 5.87	313 100	772,544 94.077	2.0
Conyers-Rockdale									
Coweta County	92	144,098	3.19	92	146,828	3.13	92	149,702	3.0
DeKalb County	582	739,002	3.94	632	745,417	4.24	519	750,778	3.4
De Soto Trail Regional	59	36,690	8.04	60	36,630	8.19	60	36,541	8.2
Dougherty County	130	93,315	6.97	130	93,401	6.96	130	93,393	6.9
Elbert County	43	19,474	11.04	43	19,443	11.06	26	19,393	6.7
Fitzgerald-Ben Hill County	34	17,868	9.51	36	17,956	10.02			
Flint River Regional	168	266,576	3.15	186	268,647	3.46	213	270,709	3.9
Forsyth County	104	222,640	2.34	107	229,449	2.33	103	237,439	2.1
Fulton County *	1,141	1,052,908	5.42	1062	1,070,062	4.96	1090	1,087,425	5.0
Greater Clarks Hill Regional	182	185,410	4.91	142	188,851	3.76	142	192,599	3.6
Gwinnett County	452	930,553	2.43	452	948,365	2.38	457	966,881	2.3
Hall County	224	200,560	5.58	150	203,764	3.68	134	207,116	3.2
Hart County	14	25,809	2.71	14	25,900	2.70	15	25,967	2.8
Henry County	117	228,179	2.56	159	232,442	3.42	177	237,005	3.7
Houston County	92	156,768	2.93	104	159,046	3.27	104	161,245	3.2
Jefferson County	47	16,251	14.46	47	16,234	14.48	47	16,212	14.5
Kinchafoonee Regional	69	30,161	11.44	74	29,983	12.34	69	29,784	11.5
Lake Blackshear Regional	77	73,833	5.21	114	73,768	7.73	106	73,643	7.2
Lee County	44	31,155	7.06	52	31,676	8.21	61	32,226	9.4
Live Oak	439	419,173	5.24	352	424,710	4.14	450	429,993	5.2
Marshes of Glynn	32	85,202	1.88	32	86,126	1.86	44	87.023	2.5
Middle Georgia Regional	204	229,977	4.44	194	230,542	4.21	191	230,861	4.1
Moultrie-Colquitt County	36	48,195	3.73	36	48,675	3.70	46	49,120	4.6
Mountain Regional	88	57,399	7.67	84	57,725	7.28	84	58,034	7.2
Newton County	80	110,493	3.62	80	112,505	3.56	105	114,680	4.5
Northeast Georgia Regional	106	116,091	4.57	124	116,860	5.31	114	117,638	4.8
Northwest Georgia Regional	146	203,860	3.58	146	205,333	3.56	146	206,617	3.5
			8.79	134					
Ocmulgee Regional	139	79,044 89.431	5.48	134	79,057 89.725	8.47 4.96	134	79,035 89,970	8.4 5.5
Oconee Regional									
Ohoopee Regional	49	78,863	3.11	52	79,373	3.28	52	79,829	3.2
Okefenokee Regional	127	93,448	6.80	140	94,036	7.44	174	94,603	9.2
Peach County	30	27,413	5.47	29	27,513	5.27	29	27,562	5.2
Piedmont Regional	262	164,982	7.94	245	168,500	7.27	276	172,304	8.0
Pine Mountain Regional	71	62,378	5.69	70	62,293	5.62	71	62,140	5.7
Roddenbery Memorial	21	26,110	4.02	19	26,318	3.61	16	26,509	3.0
Sara Hightower Regional	104	139,835	3.72	114	140,543	4.06	103	141,132	3.6
Satilla Regional	49	52,984	4.62	49	53,352	4.59	53	53,699	4.9
Screven-Jenkins Regional	40	23,609	8.47	38	23,634	8.04	38	23,633	8.0
Sequoyah Regional	237	307,437	3.85	217	313,479	3.46	198	320,017	3.0
South Georgia Regional	101	134,269	3.76	103	135,991	3.79	138	137,666	5.0
Southwest Georgia Regional	58	42,653	6.80	64	42,757	7.48	64	42,818	7.4
Statesboro Regional	107	158,190	3.38	151	160,486	4.70	178	162,951	5.4
Thomas County	88	46,166	9.53	88	46,490	9.46	88	46,779	9.4
Three Rivers Regional	190	149,121	6.37	151	150,468	5.02	160	151,750	5.2
Troup-Harris Regional	78	106,324	3.67	107	107,476	4.98	107	108,684	4.9
Twin Lakes	46	46,875	4.91	46	47,084	4.88	50	47,285	5.2
Uncle Remus Regional	191	171,443	5.57	183	173,377	5.28	182	175,404	5.
West Georgia Regional	362	467,577	3.87	395	475,537	4.15	375	483,794	3.8
Worth County	23	21,181	5.43	25	21,153	5.91	27	21,104	6.4
Statewide	9,541	10,508,057	4.54	9,391	10,637,029	4.41	9,547	10,766,121	4.4
Olulonide	3,341	10,500,057	4.34	9,391	10,031,029	4.41	9,347	10,700,121	4.4



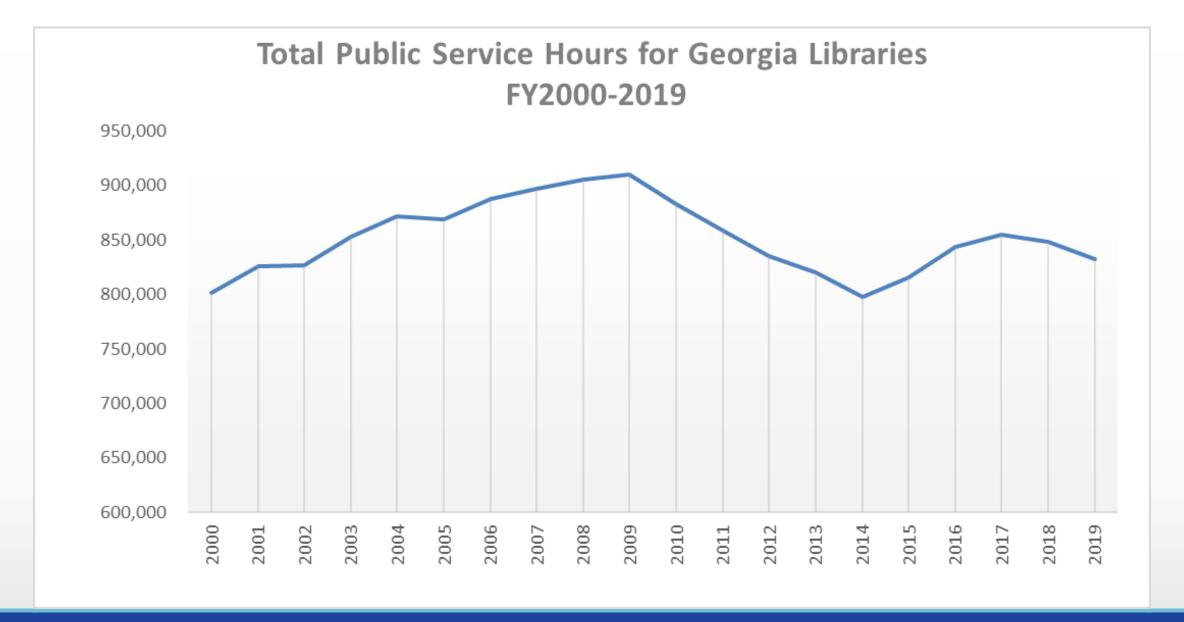
User Sessions at Public Computers System Detail FY2010-19

			User Sessi	ons of Publ	ic Comput	ers				
	2010	2011	2012	2013	2014	2015	2016	2017	2018	2019
Athens Regional	477,091	639,325	504,132	385,156	425,987	409,136	382,388	309,476	374,131	229,629
Augusta-Richmond						288,431	220,058	175,322	191,948	171,481
Bartow County	139,081	131,420	180,352	168,924	167,080	158,743	177,076	139,330	172,483	185,819
Bartram Trail Regional	25,600	32,339	32,168	35,056	29,472	28,381	27,411	25,628	22,721	21,585
Brooks County	14,636	18,753	13,853	12,527	16,773	9,200	7,116	7,000	6,200	4,000
Catoosa County	101,333	102,802	95,404	96,633	96,633	12,212	18,097	25,553	29,061	40,654
Chattahoochee Valley	453,726	372,521	331,712	339,814	407,105	386,527	386,089	351,702	309,970	281,792
Chattooga County	15,869	13,454	14,100	14,430	12,662	11,708	9,600	9,385	5,581	4,221
Cherokee Regional	120,725	105,210	89,367	75,940	48,418	32,465	30,591	32,333	34,030	33,229
Chestatee Regional	45,468	41,413	34,603	27,378	25,127	15,567	8,256	15,703	19.440	10,526
Clayton County	453,145	394,464	370,803	356,071	565,652	277,488	283,889	253,858	351,185	150,295
Coastal Plain Regional *	101,489	127,286	103,523	95,612	92,659	84,368	76,628	60,505	56,991	69,000
Cobb County	1,659,525	1,276,126	1,056,550	893,035	1,118,065	1,142,445	1,192,832	1,172,212	1,250,726	1,163,864
Conyers-Rockdale	91,000	93,838	95,295	97,384	100,281	103,271	93,200	95,000	53,370	56,962
Coweta County	137,920	0	796,667	887,355	975,000	1,020,000	1,315,000	1,210,000	1,290,000	1,305,000
DeKalb County	961,592	997,638	1,066,295	1,055,082	962,546	941,203	1,016,443	1,398,125	2,099,008	1,736,715
De Soto Trail Regional	45,678	50,808	55,605	67,882	71,927	71,783	88,976	49,072	51,209	48,681
Dougherty County	229,209	204,495	223,083	155,039	155,345	119,539	112,790	103,278	87,632	73,389
East Central Georgia Regional	301,038	396,439	341,073	376,844	280,340	110,000	2,,,,,	100,270	07,002	. 0,000
Elbert County	26,521	25,137	22,852	18,378	17,161	13,300	11,084	8,494	8,612	12,335
Fitzgerald-Ben Hill County	25,251	27,498	28,188	21,636	18,308	18,630	20,236	23,644	23,889	12,000
Flint River Regional	333,441	396,446	437,770	445,015	335,964	340,981	336,713	251,119	193,952	184,981
Forsyth County	232,151	129,498	117,972	95,451	90,349	91,378	86,852	88,123	68,250	70,695
Fulton County *	1,444,728	1,553,667	1,305,666	1,523,695	1,674,536	736,535	930,151	1,060,484	977,150	480,641
Greater Clarks Hill Regional	1,444,720	1,555,667	1,303,000	1,525,095	89.438	157.852	144.451	139,419	58,236	62,526
Gwinnett County	807,742	1,048,283	890,505	772,262	959,988	657,679	1,087,044	1,859,245	1,872,222	1,925,947
Hall County	176,190	139,008	93,741	83,254	77,942	102,844	121,522	56,320	47,411	88,391
Hart County	15,109	15,186	11,185	11,411	11,108	12,966	11,190	11,389	7,917	8,818
	113,000	300,300	300,500			69,417	65,095	72,810	79,469	
Henry County				266,482	167,281				79,469	86,327
Houston County	112,113	96,000	256,000	258,000	63,501	75,989	88,304	88,534		76,772
Jefferson County	42,967	44,665	41,638	40,981	35,508	32,260	27,818	27,880	24,004	21,300
Kinchafoonee Regional	60,638	59,413	53,418	41,056	38,200	43,698	29,931	21,628	19,745	18,302
Lake Blackshear Regional	204,956	197,699	165,074	157,218	193,864	206,103	198,298	174,074	169,311	116,265
Lee County	39,999	41,251	30,815	30,560	30,621	33,142	27,258	24,358	24,038	25,752
Live Oak	728,224	678,537	504,082	642,715	575,544	817,354	490,321	454,079	356,668	301,573
Marshes of Glynn					48,648	51,890	50,599	47,368	44,180	23,983
Middle Georgia Regional	472,617	463,051	480,140	521,868	528,450	312,642	292,534	174,228	156,061	123,977
Moultrie-Colquitt County	35,795	35,267	30,702	28,738	29,252	33,649	23,607	26,670	19,120	16,930
Mountain Regional	99,524	144,208	149,746	152,081	162,638	63,094	34,091	29,495	47,884	23,370
Newton County	339,413	26,381	139,014	56,494	115,260	97,445	77,146	81,610	68,347	36,064
Northeast Georgia Regional	92,261	116,099	155,915	132,725	88,556	71,552	67,620	94,724	70,140	106,572
Northwest Georgia Regional	81,155	57,686	49,014	44,072	39,400	48,400	51,013	54,626	56,469	36,968
Ocmulgee Regional	61,828	60,499	58,886	52,845	54,389	45,554	39,417	41,389	28,733	29,150
Oconee Regional	115,093	109,006	109,269	99,343	92,040	85,039	75,020	75,253	73,637	65,854
Ohoopee Regional	51,605	76,519	35,818	63,850	26,163	23,624	34,214	37,950	41,283	42,455
Okefenokee Regional	50,500	48,446	45,640	45,262	39,459	33,004	66,232	71,864	66,180	77,605
Peach County	51,385	72,914	70,456	69,364	68,827	73,523	57,760	58,688	51,826	55,478
Piedmont Regional	142,958	156,899	168,458	163,313	157,788	187,441	203,371	195,660	154,455	141,784
Pine Mountain Regional	63,949	71,359	72,326	58,991	50,424	48,781	40,260	38,256	32,367	30,199
Roddenbery Memorial	27,928	25,558	23,980	18,605	25,314	24,405	19,513	20,130	20,671	11,770
Sara Hightower Regional	304,272	292,545	229,025	190,488	178,593	178,580	192,193	97,139	96,436	96,696
Satilla Regional	69,167	48,710	62,524	54,631	38,602	39,353	23,678	23,284	16,357	11,109
Screven-Jenkins Regional	45,856	38,013	40,188	33,161	31,737	23,104	21,594	19,595	23,143	15,936
Sequoyah Regional	256,517	210,767	176,806	153,142	146,998	154,209	126,876	127,641	117,999	103,319
South Georgia Regional	140,363	141,215	126,287	107,421	111,357	123,280	150,406	144,356	168,088	140,915
Southwest Georgia Regional	128,371	128,752	124,481	119,564	142,236	147,323	121,520	91,008	84,522	36,018
Statesboro Regional	140,526	136,578	77,219	120,698	108,742	96,664	136,872	141,888	111,895	119,916
Thomas County	47,378	43,332	28,856	107,280	113,229	121,964	101,785	63,840	36,487	49,518
Three Rivers Regional	129,074	226,699	235,912	191,397	143,483	135,472	124,064	108,288	82,585	120,731
Troup-Harris Regional	145,126	180,842	205,702	206,131	118,444	83,496	71,628	53,915	61,727	79,944
Twin Lakes	37,830	36,363	33,065	36,930	43,430	37,353	27,035	22,228	19,250	18,086
Uncle Remus Regional	189,065	155,957	126,846	171,646	171,627	164,516	144,621	99,565	166,127	118,966
West Georgia Regional	425,986	464,947	432,807	423,440	405,486	580,335	415,115	352,290	153,454	153,853
Worth County	26,154	27,044	23,155	22,041	13,408	20,693	13,294	11,434	9,855	9,742
Statewide Total	13,508,851	13,346,575	13,176,228	12,993,797	13,224,365	11,628,980	11,925,786	12,199,464	12,494,587	10,964,375



Public Service Hours

- In FY2019, public service hours in Georgia decreased 1.8% over FY2018. The aggregate decrease of 15,632 hours was due primarily to Fulton County Library System closing branches for renovation; their hours were over 20,000 fewer than usual. From FY2009-20014, due to reduced local and state funding, hours steadily decreased. Then local funding increases allowed hours to increase between FY2015-2017. FY2018 was essentially flat. Once Fulton County completes renovations of its buildings, public service hours should be back on track although it remains to be seen what the next few years will hold.
- 18 of the 62 public library systems show increased hours over FY2009. Of those, 4 systems (DeKalb County, Forsyth County, Uncle Remus Regional, and West Georgia Regional) have increased their public service hours by more than 21% from that time period. Forsyth County has increased public service hours over 107% in the last decade.
- 40 systems have been forced to reduce public service hours since FY2009, with 16 systems reducing hours more than 20% since then.





Public Service Hours System Detail FY2009-19

Library System	2009	2010	2011	2012	2013	2014	2015	2016	2017	2018	2019	% Change since Prior Year	Change in hours since PY	% Change since 2009	Change in hour
Athens Regional	23,832	23,919	23,399	23,220	23,220	24,508	22,220	22,880	22,321	21,885	21590	-1.35%	(295)	-9.41%	(2,24
Augusta-Richmond							14,358	14,265	15,695	16,162	13524	-16.32%	(2,638)		13,52
Bartow County	6,956	6,821	6,773	6,824	6,831	6,707	6,874	7,031	7,031	6,954	6977	0.33%	23	0.30%	
Bartram Trail Regional	6,767	6,767	6,854	6,854	7,218	7,340	7,340	10,348	7,288	6,855	6443	-6.01%	(412)	-4.79%	(32
Brooks County	2,723	2,755	2,753	2,560	2,527	2,581	2,581	2,208	2,468	2,225	2209	-0.72%	(16)	-18.88%	(51
Catoosa County	2,944	2,893	2,916	3,000	3,000	5,034	2,266	2,300	2,278	2,274	2283	0.40%	9	-22.45%	(66
Chattahoochee Valley	24,598	21,988	20,464	16,890	16,328	16,839	17,047	17,279	18,047	17,005	18193	6.99%	1,188	-26.04%	(6,40
Chattooga County	3,957	3,848	3,848	3,905	3,908	3,836	3,883	3,830	3,897	3,847	3750	-2.52%	(97)	-5.23%	(2)
Cherokee Regional	9,050	9,050	7,636	12,533	6,004	9,724	10,181	6,132	6,233	6,258	6210	-0.77%	(48)	-31.38%	(2,8
Chestatee Regional	4,098	4,058	3,980	3,947	3,516	4,166	4,166	4,061	4,435	4,549	4642	2.04%	93	13.27%	5
Clayton County	17,718	18,360	18,210	18,294	21,543	18,233	18,193	18,064	18,195	17,945	18250	1.70%	305	3.00%	5
Coastal Plain Regional *	14,458	13,976	14,236	14,097	13,631	13,785	13,922	13,651	13,965	13,301	15290	14.95%	1,989	5.75%	
Cobb County	47,521	55,088	46,108	37,080	37,447	35,744	42,099	37,457	38,702	38,361	41767	8.88%	3,406	-12.11%	(5,7
Conyers-Rockdale	2,690	2,563	2,683	2,467	2,697	2,522	2,687	2,690	2,947	2,578	2691	4.38%	113	0.04%	
Coweta County	9,736	9,028	8,332	8,792	9,604	9,960	9,960	10,944	10,128	10,128	10544	4.11%	416	8.30%	8
DeKalb County	44,447	47,090	46,432	48,121	48,180	47,185	47,183	49,064	50,888	52,974	54105	2.14%	1,131	21.73%	9,6
De Soto Trail Regional	8,964	8,432	8,980	9,103	9,090	8,047	9,349	9,284	9,422	9,106	9106	0.00%	0 (407)	1.58%	1 (2.4
Dougherty County	14,144	13,636	10,988	10,868	5,560	5,884	7,495	9,920	10,843	10,814	10677	-1.27%	(137)	-24.51%	(3,4
ast Central Georgia Regional	35,754 4,452	33,900 4,420	32,380 4,356	33,689 3,483	32,065 3,683	20,962 3,528	3,716	3,716	3,806	3546	3789	6.85%	243	-14.89%	(35,7
Elbert County Eltzgerald-Ben Hill County	3,091	3,084	3,097	3,483	2,822	2,636	2,612	2,660	2,610	2,492	3/89	-100.00%	(2,492)	-14.89% -100.00%	(3,0
Flint River Regional	21,307	21,489	21,313	22,215	21,296	15,850	20,509	19,188	21,107	21,216	20312	-100.00%	(2,492)	-100.00%	(3,0
orsyth County	6.112	5,488	6.489	8.018	7.884	10,417	11.722	12,188	12,170	11,466	12675	10.54%	1,209	107.38%	6.5
ulton Co *	82,460	75,482	80,114	76,902	78,682	62,372	57,577	81,584	83,671	81,659	60941	-25.37%	(20,718)	-26.10%	(21,5
Greater Clarks Hill Regional	02,400	70,402	00,114	70,302	70,002	11,443	15,441	15,040	14,291	16,331	16241	-0.55%	(20,718)	-20.10%	16,2
Gwinnett County	58,979	44,462	48,375	43,635	43,305	39,130	37,164	37,875	44,742	45,631	47067	3.15%	1,436	-20.20%	(11,9
Hall County	14.505	13,962	13,833	8,616	9,745	10,327	10,364	10,462	10,828	11,157	11161	0.04%	1,450	-23.05%	(3,3
fart County	2,080	2,092	2,048	2,108	2,106	2,106	2,098	2,100	2,036	2,098	2118	0.95%	20	1.83%	(0,0
lenry County	14,315	14,040	8,692	8,040	8,056	4,864	8,016	8,092	9,536	8,863	10201	15.10%	1,338	-28.74%	(4,1
louston County	9,123	7,029	6,994	7,028	6,716	6,888	7,384	7,280	7,152	7,104	7084	-0.28%	(20)	-22.35%	(2,0
lefferson County	7,105	7,304	7.245	7,327	7.164	6,971	5,760	5,760	6.094	5,219	5219	0.00%	0	-26.54%	(1,8
Kinchafoonee Regional	12,403	11,278	11,078	11,163	10,221	10,702	9,472	10,062	10,303	10,297	9994	-2.94%	(303)	-19.42%	(2,4
ake Blackshear Regional	10,688	10,639	10,631	10,575	10,564	10,362	12,730	10,391	10,124	10,309	10987	6.58%	678	2.80%	(2,5
Lee County	7,421	5,634	5,711	5,724	7,395	8,376	8,415	8,403	7,772	8,346	8278	-0.81%	(68)	11.55%	
ive Oak	34,681	36,226	34,727	34,727	33,223	34,727	36,999	37,295	39,200	37.000	35393	-4.34%	(1,607)	2.05%	7
Marshes of Glynn		00,	9.1,1.21	9.1,1.21	00,000	4,444	4,424	4,628	4,329	4,383	3506	-20.01%	(877)		3,5
Middle Georgia Regional	31,745	30,109	32,556	31,533	33,664	33,266	32,148	27,543	26,629	25,130	23667	-5.82%	(1,463)	-25.45%	(8,0
Moultrie-Colquitt County	3,461	3,524	3,463	3,459	3,448	3,426	3,465	3,518	3,427	3,310	3460	4.53%	150	-0.03%	(-)-
Mountain Regional	8,859	8,260	8,612	8,892	8,849	8,110	7,957	8,128	7,589	7,874	8833	12.18%	959	-0.29%	(
Newton County	3,239	3,035	3,237	3,988	4,244	4,144	4,218	4,244	4,257	4,222	3557	-15.75%	(665)	9.82%	3
Northeast Georgia Regional	14,059	13,843	13,261	13,221	13,065	12,987	13,122	12,687	12,719	13,092	12364	-5.56%	(728)	-12.06%	(1,6
Northwest Georgia Regional	8,957	9,319	7,534	7,182	6,747	6,410	6,547	6,417	6,504	6,413	6490	1.20%	77	-27.54%	(2,4
Ocmulgee Regional	11,292	11,292	11,246	11,439	11,140	11,098	10,401	10,454	10,532	10,543	10447	-0.91%	(96)	-7.48%	(8
Oconee Regional	10,188	9,629	9,037	9,189	8,053	5,000	7,907	8,226	8,254	8,251	8413	1.96%	162	-17.42%	(1,7
Ohoopee Regional	11,523	13,004	11,162	8,425	8,187	8,961	11,421	10,885	11,800	11,860	11848	-0.10%	(12)	2.82%	3
Okefenokee Regional	10,311	16,325	16,491	12,661	8,087	8,808	9,323	9,664	9,626	9,562	9669	1.12%	107	-6.23%	(6
Peach County	3,900	3,904	3,851	3,822	3,711	3,446	3,955	3,916	3,769	3,427	3649	6.48%	222	-6.44%	(2
Piedmont Regional	25,355	22,590	22,613	24,351	22,569	20,817	23,117	24,016	23,355	23,019	23426	1.77%	407	-7.61%	(1,9
ine Mountain Regional	12,857	12,951	11,911	12,007	11,267	10,949	10,087	11,432	11,448	11,247	10378	-7.73%	(869)	-19.28%	(2,4
Roddenbery Memorial	2,715	2,716	2,063	2,062	2,044	2,104	2,104	1,848	2,099	1,970	2106	6.90%	136	-22.43%	(6
Sara Hightower Regional	10,323	9,886	9,766	9,678	9,151	9,171	9,258	9,133	9,785	8,889	8908	0.21%	19	-13.71%	(1,4
Satilla Regional	12,961	9,695	8,741	7,605	7,548	7,452	7,667	7,081	6,297	6,297	7412	17.71%	1,115	-42.81%	(5,5
Screven-Jenkins Regional	5,198	5,131	5,348	4,847	4,913	4,228	4,212	4,212	4,205	4,192	4002	-4.53%	(190)	-23.01%	(1,
Sequoyah Regional	24,681	24,744	21,793	19,300	19,517	19,065	19,202	21,756	22,061	21,793	21913	0.55%	120	-11.22%	(2,
outh Georgia Regional	10,188	7,080	13,551	13,503	11,407	11,965	11,900	11,969	9,903	11,859	10827	-8.70%	(1,032)	6.27%	
outhwest Georgia Regional	6,421	6,709	6,620	6,678	6,818	7,036	7,168	7,396	7,278	7,242	7066	-2.43%	(176)	10.05%	
Statesboro Regional	14,157	13,370	13,391	13,518	13,246	13,748	13,594	13,334	13,282	13,311	13383	0.54%	72	-5.47%	(
homas County	7,500	7,506	6,362	6,133	7,472	7,182	6,919	9,261	7,037	7,037	7018	-0.27%	(19)	-6.43%	(-
hree Rivers Regional	21,003	19,730	17,436	19,504	19,293	15,526	15,838	16,575	16,031	16,476	16128	-2.11%	(348)	-23.21%	(4,
roup-Harris Regional	7,633	7,612	6,980	6,524	7,318	7,308	7,230	7,266	7,433	7,167	7214	0.66%	47	-5.49%	(
win Lakes	4,838	5,196	4,291	3,532	3,149	3,149	3,149	3,860	4,018	3,751	4062	8.29%	311	-16.04%	(
Incle Remus Regional	20,274	19,672	18,075	17,628	20,910	22,976	25,762	26,742	26,937	26,491	26023	-1.77%	(468)	28.36%	5,
Vest Georgia Regional	34,898	37,060	35,840	37,309	36,991	38,890	39,183	41,098	41,657	41,173	44842	8.91%	3,669	28.49%	9,
Vorth County	2,436	2,122	2,136	2,244	2,222	2,489	2,509	2,508	2,486	2,382	2364	-0.76%	(18)	-2.96%	
Statewide	910,051	882,815	859,042	835,144	820,261	797,911	815,570	843,301	854,972	848,318	832,686	-1.84%	(15,632)	-8.50%	(77,3

Public Service Hours by System 2009-2019



Library Materials

Collections Owned by Georgia Public Libraries

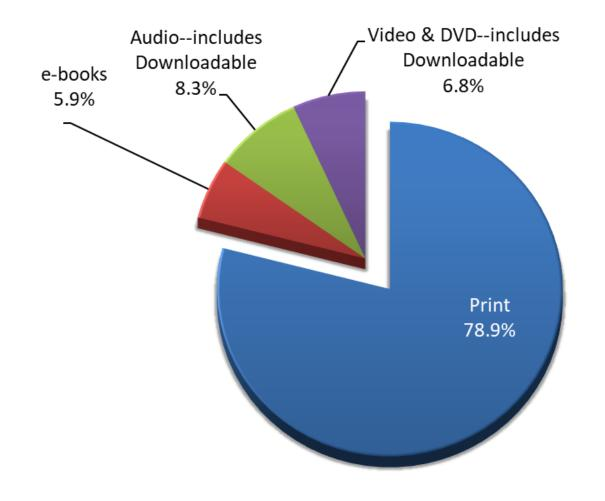
- At the end of FY2019, there were 20,051,257 (1.86 per capita) print books, e-books, audio, and video items in the collections of Georgia public libraries. Audio and video include downloadable.
- 60% of Georgia public library systems were above the state average of 1.86 items per capita.
- As the population of Georgia has grown, the state's ranking in print materials per capita has remained near the bottom; Georgia ranked 44th in the nation in this category in FY2018.
- In 2019, the number of e-books offered to the public increased almost 38% from FY2018, as libraries continue to meet growing demand for this format, with 82% of library systems offering more e-books than the prior year, some with significant increases, including doubling their collections or much more. Four library systems offered e-books for the first time in FY2019: De Soto Trail, Jefferson County, Ocmulgee Regional, and Thomas County.

Per capita Expenditures for Books and Other Library Materials

- Georgia public libraries spent an average of \$1.76 per capita for materials in FY2019.
- The per capita expenditure for materials in Georgia public libraries has historically been below the national average, which in FY2018 was \$4.44 per capita; Georgia ranked 49th with an expenditure per capita of \$1.68. In FY2019, no Georgia libraries were as high as the FY2018 national average although five systems, Chattahoochee Valley Libraries (CVL), DeKalb County, Dougherty County, Forsyth County, and Lee County Library were all above \$3 per capita for total collection expenditures. CVL, highest in the state, is just under \$4 per capita.
- 78% of Georgia public library systems fell below the state average of \$1.76 per capita for FY2019.



Library Materials by Category FY2019



Library Materials per Capita System Detail FY2019

			Materials 2019	Georgia Public			
	Print Books		Waterials 2013	Video & DVD			
	(includes		Audio (includes	(includes			
Library System	Magazines)	e-books	downloadable)	downloadable)	Total	Population	Per Capita
Athens Regional	384,117	12,833	32,400		446,259	232,589	1.9
Augusta-Richmond	280,926	20,635	18,685	32,919	353,165	206,620	1.7
Bartow County	139,527	13,361	5,949	13,026	171,863	107,725	1.6
Bartram Trail Regional	111,471	12,990	21,808	2,785	149,054	33,522	4.4
Brooks County	69,771	-	508		73,506	15,337	4.7
Catoosa County	90,495	12,960	25,175		138,080	68,911	2.0
Chattahoochee Valley	261,759	13,710	44,762		356,648	239,915	1.4
Chattooga County	42,902	12,833	21,841	5,374	82,950	25,222	3.2
Cherokee Regional	137,178	12,833	23,642		184,318	86,315	2.1
Chestatee Regional	97,990	12,833	27,609		149,580	58,557	2.5
Clayton County	487,394	27,816	22,592		548,419	280,140	1.9
Coastal Plain Regional *	292,641	12,849	21,428		360,273	113,957	3.
Cobb County	928,843	28,308	55,451	83,880	1,096,482	772,544	1.4
Conyers-Rockdale	99,715	3,226	3,335		115,350	94,077	1.2
Coweta County	185,295	2,457	7,751		207,501	149,702	1.3
DeKalb County	870,122	19,017	49,148		982,753	750,778	1.3
De Soto Trail Regional	119,275	12,833	23,660		163,042	36,541	4.
Dougherty County	333,130	13,116	29,237	48,231	423,714	93,393	4.
Elbert County	49,118	12,833	22,094		87,230	19,393	4.
Flint River Regional	439,168	12,961	35,875		509,243	270,709	1.
Forsyth County	339,208	18,846	30,621		409,906	237,439	1.
Fulton County *	1,835,516	386,592	122,441	312,796	2,657,345	1,087,425	2.
Greater Clarks Hill Regional	251,721	2,987	7,824		297,067	192,599	1.
Gwinnett County	851,901	28,250	78,943		1,006,448	966,881	1.
Hall County	246,950	767	30,577		295,054	207,116	1.4
Hart County	37,920	13,067	21,103		73,071	25,967	2.
Henry County	264,625	18,462	34,857		325,206	237,005	1.
Houston County	180,697	12,833	25,707	9,160	228,397	161,245	1.
lefferson County	60,020	12,833	22,681	3,927	99,461	16,212	6.
Kinchafoonee Regional	81,761	12,833	21,452		124,587	29,784	4.
_ake Blackshear Regional	141,155	12,833	23,099		181,838	73,643	2.
_ee County	66,723	13,866	24,801	13,226	118,616	32,226	3.0
_ive Oak	595,333	13,091	50,916		735,001	429,993	1.
Marshes of Glynn	81,738	12,833	23,481	6,521	124,573	87,023	1.
Middle Georgia Regional	506,708	22,095	32,426		571,539	230,861	2.
Moultrie-Colquitt County	112,143	12,833	21,649		147,849	49,120	3.
Mountain Regional	145,075	12,833	25,102		193,554	58,034	3.
Newton County	116,173	12,833	29,070		171,306	114,680	1.
Northeast Georgia Regional	227,759	14,344	27,238	23,532	292,873	117,638	2.
Northwest Georgia Regional	185,628	14,036	25,138		239,420	206,617	1.
Ocmulgee Regional	118,284	12,833	22,335		155,899	79,035	1.
Oconee Regional	165,457	12,833	23,078		206,207	89,970	2.
Ohoopee Regional	178,225	12,833	22,791	7,488	221,337	79,829	2.
Okefenokee Regional	98,582	12,833	23,144		147,028	94,603	1.
Peach County	81,773	12,833	22,059		120,534	27,562	4.
Piedmont Regional	236,604	13,658	31,025		308,455	172,304	1.
Pine Mountain Regional	98,488	12,833	22,205		141,172	62,140	2.
Roddenbery Memorial	60,548	12,833	21,590		97,042	26,509	3.
Sara Hightower Regional	333,046	9,455	19,198		404,910	141,132	2.
Satilla Regional	94,222	12,833	21,460		129,975	53,699	2.
Screven-Jenkins Regional	90,220	12,833	21,719		129,566	23,633	5.
Sequoyah Regional	265,682	6,508	14,948		295,806	320,017	0.
South Georgia Regional	169,939	12,833	24,201	17,816	224,789	137,666	1.
Southwest Georgia Regional	157,766	13,057	24,640		205,567	42,818	4.
Statesboro Regional	202,755	12,833	24,884		247,843	162,951	1.
Thomas County	116,201	12,833	23,781		161,471	46,779	3.
hree Rivers Regional	243,246	1,247	9,948		276,824	151,750	1.
roup-Harris Regional	143,178	12,833	24,578		192,132	108,684	1.
Twin Lakes	65,700	13,194	22,222		109,981	47,285	2.
Incle Remus Regional	298,724	13,693	35,182		368,393	175,404	2.
West Georgia Regional	831,536	5,171	24,800		944,374	483,794	1.
Vorth County	30,656	12,833	20,965		69,411	21,104	3.
Statewide	15,830,423	1,175,116	1,672,829	1,372,889	20,051,257	10,766,121	1.
Statewide (Print Only) FY2019		1.47		National (Print Only	y) FY2018		2.
Statewide (Print Only) FY2018		1.46		Georgia State Rani			



Print Books owned by Libraries

System Detail FY2017-19

			Print Books Owned by Georgia Public Libraries - FY2017 -20						2019					
Whens Regional 378,981 228,381 1.66 382,734 230,417 1.66 384,117 232,289 Uguptae Richmond 228,284 205,627 1.37 280,008 206,005 1.37 280,008 206,005 206,208 206,007 1.37 280,008 206,005 207,725 207,725 207,725 207,725 207,725 207,725 207,725 207,725 207,725 207,725 207,725 207,725 207,725 207,725 207,725 207,725 207,725 207,725 207,725 207,725 207,725 207,725 207,725 207,725 207,725 207,725 207,725 207,725 207,725 207,725 207,725 207,725 207,725 207,725 207,725 207,725 207,725 207,725 207,725 207,725 207,725 207,725 207,725 207,725 207,725 207,725 207,725 207,725 207,725 207,725 207,725 207,725 207,725 207,725 207,725 207,725 207,725 207	ihrary System	Books		Per Canita	Books		Per Canita	Books		Per Cap				
Section Proceed Process Proc										1				
Sarbow Country					_					1				
attram Trail Regional (100,117) 33,464 2.99 (106,047) 33,510 3.16 (111,471) 33,522 (1000s Courty (100,000) (100,000) (100,000) (100,000) (100,000) (100,000) (100,000) (100,000) (100,000) (100,000) (100,000) (100,000) (100,000) (100,000) (100,000) (100,000) (100,000) (100,000) (100,000) (100,000) (100,000) (100,000) (100,000) (100,000) (100,000) (100,000) (100,000) (100,000) (100,000) (100,000) (100,000) (100,000) (100,000) (100,000) (100,000) (100,000) (100,000) (100,000) (100,000) (100,000) (100,000) (100,000) (100,000) (100,000) (100,000) (100,000) (100,000) (100,000) (100,000) (100,000) (100,000) (100,000) (100,000) (100,000) (100,000) (100,000) (100,000) (100,000) (100,000) (100,000) (100,000) (100,000) (100,000) (100,000) (100,000) (100,000) (100,000) (100,000) (100,000) (100,000) (100,000) (100,000) (100,000) (100,000) (100,000) (100,000) (100,000) (100,000) (100,000) (100,000) (100,000) (100,000) (100,000) (100,000) (100,000) (100,000) (100,000) (100,000) (100,000) (100,000) (100,000) (100,000) (100,000) (100,000) (100,000) (100,000) (100,000) (100,000) (100,000) (100,000) (100,000) (100,000) (100,000) (100,000) (100,000) (100,000) (100,000) (100,000) (100,000) (100,000) (100,000) (100,000) (100,000) (100,000) (100,000) (100,000) (100,000) (100,000) (100,000) (100,000) (100,000) (100,000) (100,000) (100,000) (100,000) (100,000) (100,000) (100,000) (100,000) (100,000) (100,000) (100,000) (100,000) (100,000) (100,000) (100,000) (100,000) (100,000) (100,000) (100,000) (100,000) (100,000) (100,000) (100,000) (100,000) (100,000) (100,000) (100,000) (100,000) (100,000) (100,000) (100,000) (100,000) (100,000) (100,000) (100,000) (100,000) (100,000) (100,000) (100,000) (100,000) (100,000) (100,000) (100,000) (100,000) (100,000) (100,000) (100,000) (100,000) (100,000) (100,000) (100,000) (100,000) (100,000) (100,000) (100,000) (100,000) (100,000) (100,000) (100,000) (100,000) (100,000) (100,000) (100,000) (100,000) (100,000) (100,000) (100,000) (100,000) (100,000) (100,000) (100,000) (100,000) (100,000) (100,000)														
Books County										1				
Sampson County										3				
Patentangon Country										4				
Description County	Catoosa County	98,649	67,733	1.46	92,253	68,338	1.35	90,495	68,911	1				
District Regional 157,783 85,839 1.58 134,860 86,122 1.56 137,178 66,315 District Regional 96,302 56,899 1.99 96,400 57,723 1.67 79,900 85,575 District County 478,174 275,079 1.74 467,617 277,793 1.68 487,394 290,140 Dosatal Plain Regional 229,953 95,314 2.41 233,411 95,650 2.44 229,041 137,000 Dosatal Plain Regional 19,800 95,314 1.23 929,768 783,778 1.25 928,843 772,544 Dosatal Plain Regional 117,749 91,679 1.26 97,146 92,869 1.05 99,715 94,777 Dowers County 244,599 144,068 1.70 184,197 146,828 1.25 165,296 149,702 Dostal Regional 119,675 36,690 3.26 121,303 36,630 3.31 119,275 36,541 Dostal Regional 119,675 36,690 3.26 121,303 36,630 3.31 119,275 36,541 Dostal Regional 19,675 36,690 3.26 121,303 36,630 3.31 19,275 36,541 Dostal Regional 19,675 36,690 3.36 44,228 19,443 44,118 19,393 District County 46,538 19,474 2.49 42,228 19,443 44,118 19,393 District County 46,538 19,474 2.49 42,228 19,443 43,916 19,393 District County 23,55,608 1,662,968 2.21 1,207,722 1,070,062 1.60 1,653,518 District County 23,55,608 1,662,968 2.21 1,207,722 1,070,062 1.60 1,653,518 District County 774,108 930,553 0.33 723,109 23,939 23,939 23,739 Destrict County 774,108 930,553 0.35 723,109 723,449 1.41 39,390 23,739 Destrict County 774,108 930,553 0.35 723,109 723,449 1.41 39,490 724,299 Destrict County 774,108 930,553 0.35 723,109 723,109 723,409 724,409 724,409 724,409 724,409 724,409 724,409 724,409 724,409 724,409 724,409 724,409 724,409 724,409 724,409 724,409 724,409 724,409 724,409 724,409 724,409 724,409 724,409 724,409 724,409 724,409 724,409 724,409 724,409 724,409 724,409 724,409 724,409 724,409 724,4	Chattahoochee Valley	357,789	236,833	1.51	284,780	238,497	1.19	261,759	239,915	1				
District Regional 157,783 85,839 1.58 134,860 86,122 1.56 137,178 66,315 District Regional 96,302 56,899 1.99 96,400 57,723 1.67 79,900 85,575 District County 478,174 275,079 1.74 467,617 277,793 1.68 487,394 290,140 Dosatal Plain Regional 229,953 95,314 2.41 233,411 95,650 2.44 229,041 137,000 Dosatal Plain Regional 19,800 95,314 1.23 929,768 783,778 1.25 928,843 772,544 Dosatal Plain Regional 117,749 91,679 1.26 97,146 92,869 1.05 99,715 94,777 Dowers County 244,599 144,068 1.70 184,197 146,828 1.25 165,296 149,702 Dostal Regional 119,675 36,690 3.26 121,303 36,630 3.31 119,275 36,541 Dostal Regional 119,675 36,690 3.26 121,303 36,630 3.31 119,275 36,541 Dostal Regional 19,675 36,690 3.26 121,303 36,630 3.31 19,275 36,541 Dostal Regional 19,675 36,690 3.36 44,228 19,443 44,118 19,393 District County 46,538 19,474 2.49 42,228 19,443 44,118 19,393 District County 46,538 19,474 2.49 42,228 19,443 43,916 19,393 District County 23,55,608 1,662,968 2.21 1,207,722 1,070,062 1.60 1,653,518 District County 23,55,608 1,662,968 2.21 1,207,722 1,070,062 1.60 1,653,518 District County 774,108 930,553 0.33 723,109 23,939 23,939 23,739 Destrict County 774,108 930,553 0.35 723,109 723,449 1.41 39,390 23,739 Destrict County 774,108 930,553 0.35 723,109 723,449 1.41 39,490 724,299 Destrict County 774,108 930,553 0.35 723,109 723,109 723,409 724,409 724,409 724,409 724,409 724,409 724,409 724,409 724,409 724,409 724,409 724,409 724,409 724,409 724,409 724,409 724,409 724,409 724,409 724,409 724,409 724,409 724,409 724,409 724,409 724,409 724,409 724,409 724,409 724,409 724,409 724,409 724,409 724,409 724,4	Chattooga County	43,405	25,204	1.72	41.880	25,220	1.66	42,902	25,222	1				
Diestates Regional 96,302 56,899 1.99 96,466 57,723 1.67 97,990 58,557										1				
Displace County										1				
256b County			-,											
Domysen-Rocksdel										2				
Downstan Country										1				
Defails County	Conyers-Rockdale	117,743			97,148	92,869		99,715	94,077	1				
Descript	Coweta County	244,599	144,098	1.70	184,197	146,828	1.25	185,295	149,702	1				
Descript	DeKalb County	855,410	739.002	1.16	855.501	745.417	1.15	870.122	750.778	1				
Doughetry County										3				
Bibert County														
ritzgeratk-Ben Hill County 55.159 17.868 3.09 63.345 17.968 3.00 Inie River Regional 473.328 266.576 1.78 438,771 228,647 1.63 439,168 270,709 orsyth County 300,708 222,240 1.35 334,072 229,449 1.41 339,208 227,439 ulton County 2,325,808 1,052,908 2.21 1,929,742 1,070,062 1.80 1,835,516 1,087,425 incate Clarks Hill Regional 251,132 185,141 1.35 247,491 1,88,851 1,31 251,721 192,959 winnett County 774,108 993,053 0.83 723,164 948,365 0.76 851,901 966,881 laft County 38,880 25,809 1.39 37,006 259,00 1.43 37,920 25,967 lenty County 153,813 228,179 1.11 283,092 232,442 1.13 264,625 237,00 louston County 62,200 16,251 3.83										1 2				
Illin River Regional								49,118	19,393	1 2				
Foreyth County 300,708 222,640 1.35 324,078 229,449 1.41 339,208 237,439 140n County 2,325,808 1,052,2008 2.21 1,929,742 1,070,062 1.00 1,835,516 1,087,425 1,081,000 1,000 1,000 1,000 1,000 1,000 1,000 1,000 1,000 1,000 1,000 1,000 1,000 1,000 1,000 1,000 1,000 1,000 1,000 1,000 1,000 1,000 1,000 1,000 1,000 1,000 1,000 1,000 1,000 1,000 1,000 1,000 1,000 1,000 1,000 1,000 1,000 1,000 1,000 1,000 1,000 1,000 1,000 1,000 1,000 1,000 1,000 1,000 1,000 1,000 1,000 1,000 1,000 1,000 1,000 1,000 1,000 1,000 1,000 1,000 1,000 1,000 1,000 1,000 1,000 1,000 1,000 1,000 1,000 1,000 1,000 1,000 1,000 1,000 1,000 1,000 1,000 1,000 1,000 1,000 1,000 1,000 1,000 1,000 1,000 1,000 1,000 1,000 1,000 1,000 1,000 1,000 1,000 1,000 1,000 1,000 1,000 1,000 1,000 1,000 1,000 1,000 1,000 1,000 1,000 1,000 1,000 1,000 1,000 1,000 1,000 1,000 1,000 1,000 1,000 1,000 1,000 1,000 1,000 1,000 1,000 1,000 1,000 1,000 1,000 1,000 1,000 1,000 1,000 1,000 1,000 1,000 1,000 1,000 1,000 1,000 1,000 1,000 1,000 1,000 1,000 1,000 1,000 1,000 1,000 1,000 1,000 1,000 1,000 1,000 1,000 1,000 1,000 1,000 1,000 1,000 1,000 1,000 1,000 1,000 1,000 1,000 1,000 1,000 1,000 1,000 1,000 1,000 1,000 1,000 1,000 1,000 1,000 1,000 1,000 1,000 1,000 1,000 1,000 1,000 1,000 1,000 1,000 1,000 1,000 1,000 1,000 1,000 1,000 1,000 1,000 1,000 1,000 1,000 1,000 1,000 1,000 1,000 1,000 1,000 1,000 1,000 1,000 1,000 1,000 1,000 1,000 1,000 1,000 1,000 1,000 1,000 1,000 1,000 1,000 1,000 1,000 1,000 1,000 1,000 1,000 1,000 1,000 1,000 1,000 1,000 1,000 1,000 1,000 1,000 1,000 1,														
vilton County 2,325,808 1,052,908 2,21 1,929,742 1,070,062 1.90 1,835,516 1,087,425 Eventer Clarks Hill Regional 251,128 185,410 1,35 247,491 1,888,51 1,31 251,721 192,599 Swinnett County 774,108 930,553 0.83 723,164 943,365 0.76 851,901 968,881 Isal County 270,039 200,660 1.35 285,125 200,764 1.30 246,560 207,116 Isal County 253,163 228,179 1.11 263,092 232,442 1.13 264,625 237,005 Isony County 179,831 156,768 1.15 192,131 159,646 1.21 180,697 161,245 efferson County 62,20 16,251 3.83 85,848 16,234 3.61 60,020 16,212 inchafornee Regional 107,709 30,161 3.55 82,091 29,983 2.74 81,761 29,784 ake Blacksheer Regional 156,739<										1				
Streater Clarks Hill Regional 251,128 185,410 1.35 247,491 188,851 1.31 251,721 192,599										1				
Swinnett County	ulton County *	2,325,808	1,052,908	2.21	1,929,742	1,070,062	1.80	1,835,516	1,087,425	1				
Swinnett County	Greater Clarks Hill Regional	251,128	185,410	1.35	247,491	188,851	1.31	251,721	192,599	1				
lall County 270.039 200,586 1.35 265,125 203,764 1.30 246,950 207,116 latr County 35,880 25,809 1.39 37,006 25,900 1.43 37,920 25,967 lenry County 253,163 228,179 1.11 283,032 224,42 1.13 264,625 237,005 louston County 178,831 156,768 1.15 192,131 159,046 1.21 180,697 161,245 lenry County 62,200 16,251 3.83 55,548 16,234 3.61 60,020 16,212 linchalconee Regional 107,079 30,161 3.55 82,091 29,933 2.74 81,761 29,784 aske Blackshear Regional 165,739 73,833 2.24 152,266 73,768 2.06 141,155 73,643 lee County 71,779 31,155 2.30 91,994 31,676 2.90 66,723 32,226 lee County 71,779 31,155 2.30 91,994 31,676 2.90 66,723 32,226 lee County 71,779 31,155 2.30 91,994 31,676 2.90 66,723 32,226 lee County 71,779 31,155 2.30 91,994 31,676 2.90 66,723 32,226 lee County 71,779 31,155 2.30 91,994 31,676 2.90 66,723 32,226 lee County 71,779 31,155 2.30 91,994 31,676 2.90 66,723 32,226 lee County 71,779 31,155 2.30 91,994 31,676 2.90 66,723 32,226 lee County 71,779 31,155 2.30 91,994 31,676 2.90 66,723 32,226 lee County 71,779 31,155 2.30 91,994 31,676 2.90 66,723 32,226 lee County 71,779 71,779 71,779 71,779 71,779 71,779 71,779 71,779 71,779 71,779 71,779 71,779 71,779 71,779 71,779 71,779 71,779 71,779 71,779 71,779 71,779 71,779 71,779 71,779 71,779 71,779 71,779 71,779 71,779 71,779 71,779 71,779 71,779 71,779 71,779 71,779 71,779 71,779 71,779 71,779 71,779 71,779 71,779 71,779 71,779 71,779 71,779 71,779 71,779 71,779 71,779 71,779 71,779 71,779 71,779 71,779 71,779 71,779 71,779 71,779 71,779 71,779 71,779 71,779 71,779 71,779 71,779 71,779 71,779 71,779 71,779 71,779 71,779 71,779 71,779 71,779										(
Same										1				
Semp County														
efferson County										1				
dinchatonoee Regional 107,079 30,161 3.55 82,091 29,883 2,74 81,761 29,784 ake Blackshear Regional 165,739 73,833 2,244 152,266 141,155 73,643 ee County 71,779 31,155 2,30 91,994 31,676 2,90 66,723 32,226 ive Oak 448,876 419,173 1.07 463,853 424,710 1.09 595,333 429,993 disches Glynn 88,671 85,202 1.02 84,923 86,126 0.99 81,738 87,023 diddle Georgia Regional 497,371 229,977 2.16 465,410 230,542 2.02 506,708 230,861 douthier Colquitt County 111,380 48,195 2.31 108,554 48,675 2.23 112,143 49,120 dountain Regional 147,972 57,399 2.58 147,527 2.66 145,075 58,034 dewton County 99,906 110,493 0.90 92,600 112,505										1				
ake Blackshear Regional 165.739 73,833 2.24 152,266 73,768 2.06 141,155 73,643 ee County 71,779 31,155 2.30 91,994 31,676 2.90 66,723 32,226 ive Oak 448,876 419,173 1.07 463,853 424,710 1.09 595,333 429,993 Alarshes of Glynn 86,671 85,202 1.02 84,923 86,126 0.99 81,738 87,023 Alarshes of Glynn 86,671 85,202 1.02 84,923 86,126 0.99 81,738 87,023 Alarshes of Glynn 111,380 48,195 2.31 108,554 48,675 2.23 112,143 49,120 Alountain Regional 497,371 229,977 2.16 465,410 230,542 2.02 506,708 230,861 Alountain Regional 147,972 57,399 2.58 147,523 57,725 2.56 145,075 58,034 Alexton County 99,906 110,493 0.90 92,600 112,505 0.82 116,173 114,880 Alountain Regional 209,271 116,091 1.80 215,338 116,860 1.84 227,759 117,638 Alountain Regional 183,548 203,860 0.90 187,473 205,333 0.91 185,628 206,617 Complex Regional 174,571 89,431 1.95 170,206 89,725 1.90 165,457 89,970 Alounee Regional 174,571 89,431 1.95 170,206 89,725 1.90 165,457 89,970 Alounee Regional 174,571 89,431 1.95 170,206 89,725 1.90 165,457 89,970 Alounee Regional 174,472 78,863 2.26 177,169 79,373 2.23 178,225 79,829 Alexencounty 84,349 27,413 3.08 80,885 27,513 2.93 81,773 27,562 Alexencounty 84,349 27,413 3.08 80,885 27,513 2.93 81,773 27,562 Alexencounty 84,349 27,413 3.08 80,885 27,513 2.93 81,773 27,562 Alexencounty 84,349 27,413 3.08 80,885 27,513 2.93 81,773 27,562 Alexencounty 84,349 27,413 3.08 80,885 27,513 2.93 81,773 27,562 Alexencounty 84,349 27,413 3.08 80,885 27,513 2.93 81,773 27,562 Alexencounty 84,349 27,413 3.08 80,885 27,513 2.93 81,773 27,562 Alexencounty 84,349 27,413 3.08 80,885 27,513 2.93 81,773 27,562 Alexencounty 84,349 27,413 3.08 80,885 27,513 2.93 81,773 27,562 Alexencounty 84,349 27,413 3.08 80,885 27,513 2.93 81,773 27,562 Alexencounty 84,349 27,413 3.08 80,885 27,513 2.93 81,773 27,562 Alexencounty 84,349 27,413 3.08 80,885 27,513 2.93 81,773 27,562 Alexencounty 84,349 27,413 3.08 80,885 27,513 2.93 81,773 27,562 Alexencounty 84,349 27,413 3.08 80,885 27,513 2.93 81,773 27,562 Alexencounty 84,349 27,443 3.70 97 27,879 31,3479 31	efferson County		16,251		58,548	16,234		60,020	16,212	3				
ee County 71,779 31,155 2.30 91,994 31,676 2.90 66,723 32,226 ive Oak 448,876 419,773 1.07 463,853 424,710 1.09 595,333 422,993 Alarshes of Glynn 86,671 85,202 1.02 84,923 66,126 0.99 81,738 87,023 Alarshes of Glynn 86,671 85,202 1.02 84,923 66,126 0.99 81,738 87,023 Alarshes of Glynn 97,371 229,977 2.16 465,410 230,542 2.02 506,708 230,861 Alarshes of Glynn 111,380 48,195 2.31 108,554 48,675 2.23 112,143 49,120 Alarshes of Glynn 111,380 48,195 2.31 108,554 48,675 2.23 112,143 49,120 Alarshes of Glynn 111,380 48,195 2.31 108,554 48,675 2.23 112,143 49,120 Alarshes of Glynn 112,505 0.82 116,173 114,680 Alarshes Georgia Regional 299,271 116,091 1.80 215,338 116,860 1.84 227,759 117,638 Alarshes Georgia Regional 299,271 116,091 1.80 215,338 116,860 1.84 227,759 117,638 Alarshes Georgia Regional 114,379 79,044 1.45 108,828 79,057 1.38 118,244 79,035 Alarshes Regional 174,571 89,431 1.95 170,206 89,725 1.90 165,457 89,970 Alarshes	(inchafoonee Regional	107,079	30,161	3.55	82,091	29,983	2.74	81,761	29,784	2				
Lee County 71,779 31,155 2.30 91,994 31,676 2.90 66,723 32,226 live Oak 448,876 419,773 1.07 463,853 424,710 1.09 595,333 422,981 429,993 Alarshes of Glynn 86,671 85,202 1.02 84,923 66,126 0.99 81,738 87,023 Alarshes of Glynn 86,671 85,202 1.02 84,923 86,126 0.99 81,738 87,023 Alarshes of Glynn 97,371 229,977 2.16 465,410 230,542 2.02 506,708 230,861 Alarshes of Glynn 111,380 48,195 2.31 108,554 48,675 2.23 112,143 49,120 Aloutrian Pedigonal 147,972 57,399 2.58 147,525 2.56 145,075 58,034 Alewton County 98,906 110,493 0.90 92,600 112,505 0.82 1116,173 114,680 Alortheast Georgia Regional 209,271 1116,091 1.80 215,338 116,860 1.84 227,759 117,638 Alorthwest Georgia Regional 183,548 203,860 0.90 187,473 205,333 0.91 185,628 206,617 2000 2000 2000 2000 2000 2000 2000 20	ake Blackshear Regional	165,739	73,833	2.24	152,266	73,768	2.06	141,155	73,643	1				
Live Oak 448,876 419,173 1.07 463,853 424,710 1.09 595,333 429,993 Alarshes of Glynn 86,671 85,202 1.02 84,923 86,126 0.99 81,738 87,023 86,126 0.99 81,738 87,023 86,126 0.99 81,738 87,023 86,004 1.00 84,923 86,126 0.99 81,738 87,023 86,004 1.00 84,923 86,126 0.99 81,738 87,023 87,023 87,023 87,023 87,023 87,023 87,023 87,023 87,023 87,023 87,023 87,023 87,023 87,023 87,023 87,023 87,023 87,023 87,023 87,023 87,023 87,023 87,023 87,023 87,023 87,023 87,023 87,023 87,023 87,023 87,023 87,023 87,023 87,023 87,023 87,023 87,023 87,023 87,023 87,023 87,023 87,023 87,023 87,023 87,023 87,023 87,023 87,023 87,023 87,023 87,023 87,023 87,023 87,023 87,023 87,023 87,023 87,023 87,023 87,023 87,023 87,023 87,023 87,023 87,023 87,023 87,023 87,023 87,023 87,023 87,023 87,023 87,023 87,023 87,023 87,023 87,023 87,023 87,023 87,023 87,023 87,023 87,023 87,023 87,023 87,023 87,023 87,023 87,023 87,023 87,023 87,023 87,023 87,023 87,023 87,023 87,023 87,023 87,023 87,023 87,023 87,023 87,023 87,023 87,023 87,023 87,023 87,023 87,023 87,023 87,023 87,023 87,023 87,023 87,023 87,023 87,023 87,023 87,023 87,023 87,023 87,023 87,023 87,023 87,023 87,023 87,023 87,023 87,023 87,023 87,023 87,023 87,023 87,023 87,023 87,023 87,023 87,023 87,023 87,023 87,023 87,023 87,023 87,023 87,023 87,023 87,023 87,023 87,023 87,023 87,023 87,023 87,023 87,023 87,023 87,023 87,023 87,023 87,023 87,023 87,023 87,023 87,023 87,023 87,023 87,023 87,023 87,023 87,023 87,023 87,023 87,023 87,023 87,023 87,023 87,023 87,023 87,023 87,023 87,023 87,023 87,023 87,023 87,023 87,023 87,023 87,023 87,023 87,023 87,023 87,023 87,023 87,023 87,023 87,023 87,023 87,023 87,023 87,023 87,023 87,023 87,023 87,023 87,023 87,023 87,023 87,023 87,023 87,023 87,023 87,023 87,023 87,023 87,023 87,023 87,023 87,023 87,023 87,023 87,023 87,023 87,023 87,023 87,023 87,023 87,023 87,023 87,023 87,023 87,023 87,023 87,023 87,023 87,023 87,023 87,023 87,023 87,023 87,023 87,023 87,023 87,023 87,023 87,023 87,023 87,023 87,023 87,023 87,023 87,023 87,023 87,023 87,023 87,	ee County		31,155	2.30	91,994	31.676	2.90	66,723	32.226	2				
Marshes of Glynn 86,671 85,202 1.02 84,923 86,126 0.99 81,738 87,023 Middle Georgia Regional 497,371 229,977 2.16 465,410 230,542 2.02 506,708 230,881 Mountain Regional 147,972 57,399 2.58 147,523 57,725 2.56 145,075 58,034 Jewton County 98,906 110,493 0.90 92,600 112,505 0.82 116,173 114,680 Jorntheast Georgia Regional 209,271 116,091 1.80 215,338 116,860 1.84 227,759 117,638 Jornthwest Georgia Regional 183,548 203,860 0.90 187,473 205,333 0.91 185,628 206,617 Demulgee Regional 114,379 79,044 1.45 108,828 79,057 1.38 118,284 79,035 Dioopee Regional 174,571 89,431 1.95 170,206 89,725 1.90 165,647 89,970 Obcopee Regional 17										1				
Addition										(
Moultrie-Colquitt County														
Mountain Regional										2				
Newton County 98,906 110,493 0.90 92,600 112,505 0.82 116,173 114,680 Northeast Georgia Regional 209,271 116,091 1.80 215,338 116,860 1.84 227,759 117,638 117,638 118,660 1.84 227,759 117,638 118,660 1.84 227,759 117,638 118,660 1.84 227,759 117,638 118,662 206,617 206,617 207,000 187,473 205,333 0.91 185,628 206,617 207,000 207,473 205,333 0.91 185,628 206,617 207,000 207,473 205,333 0.91 185,628 206,617 207,000 207,473 205,333 0.91 185,628 206,617 207,000 207,000 207,000 207,000 207,000 207,000 207,000 207,000 207,000 207,000 207,000 207,000 207,000 207,000 207,000 207,000 207,000 207,000 207,000 207,000 207,000 207,000 207,000 207,000 207,000 207,000 207,000 207,000 207,000 207,000 207,000 207,000 207,000 207,000 207,000 207,000 207,000 207,000 207,000 207,000 207,000 207,000 207,000 207,000 207,000 207,000 207,000 207,000 207,000 207,000 207,000 207,000 207,000 207,000 207,000 207,000 207,000 207,000 207,000 207,000 207,000 207,000 207,000 207,000 207,000 207,000 207,000 207,000 207,000 207,000 207,000 207,000 207,000 207,000 207,000 207,000 207,000 207,000 207,000 207,000 207,000 207,000 207,000 207,000 207,000 207,000 207,000 207,000 207,000 207,000 207,000 207,000 207,000 207,000 207,000 207,000 207,000 207,000 207,000 207,000 207,000 207,000 207,000 207,000 207,000 207,000 207,000 207,000 207,000 207,000 207,000 207,000 207,000 207,000 207,000 207,000 207,000 207,000 207,000 207,000 207,000 207,000 207,000 207,000 207,000 207,000 207,000 207,000 207,000 207,000 207,000 207,000 207,000 207,000 207,000 207,000 207,000 207,000 207,000 207,000 207,000 207,000 207,000 207,000 207,000 207,000 207,000 207,										2				
Hortheast Georgia Regional 209,271 116,091 1.80 215,338 116,860 1.84 227,759 117,638 Horthwest Georgia Regional 183,648 203,860 0.90 187,473 205,333 0.91 185,628 206,617 Domulge Regional 114,379 79,044 1.45 108,828 79,057 1.38 118,284 79,035 Domope Regional 174,571 89,431 1.95 170,206 89,725 1.90 165,457 89,970 Dhoope Regional 178,472 79,863 2.26 177,169 79,373 2.23 178,225 79,829 Deference Regional 94,128 93,448 1.01 94,687 94,030 1.01 19,852 94,603 Peach County 84,349 27,413 3.08 80,685 27,513 2.93 81,773 27,562 Piedmont Regional 123,5412 164,982 1.37 229,442 168,500 1.36 236,604 172,304 Vice Mountain Regional 103,378 <td>Mountain Regional</td> <td>147,972</td> <td>57,399</td> <td></td> <td>147,523</td> <td>57,725</td> <td>2.56</td> <td>145,075</td> <td>58,034</td> <td>2</td>	Mountain Regional	147,972	57,399		147,523	57,725	2.56	145,075	58,034	2				
183,548 203,860 0.90 187,473 205,333 0.91 185,628 206,617	lewton County	98,906	110,493	0.90	92,600	112,505	0.82	116,173	114,680	1				
183,548 203,860 0.90 187,473 205,333 0.91 185,628 206,617	Iortheast Georgia Regional	209,271	116,091	1.80	215,338	116,860	1.84	227,759	117,638	1				
Demulge Regional 114,379 79,044 1.45 108,828 79,057 1.38 118,284 79,035														
										ì				
Dhoopee Regional 178,472 78,863 2.26 177,169 79,373 2.23 178,225 79,829														
Okefenokee Regional 94,128 93,448 1.01 94,697 94,036 1.01 98,582 94,603 reach County 84,349 27,413 3.08 80,685 27,513 2.93 81,773 27,562 reach County 84,349 27,413 3.08 80,685 27,513 2.93 81,773 27,562 reledmont Regional 103,879 62,378 1.67 96,763 62,293 1.55 98,488 62,140 red Mountain Regional 66,665 26,110 2.55 58,183 26,318 2.21 60,548 26,509 rear Hightower Regional 347,446 139,835 2.48 338,212 140,543 2.41 333,046 141,132 ratal Regional 79,608 52,984 1.50 96,410 53,352 1.81 94,222 53,699 receven-Jenkins Regional 82,379 23,609 3.49 82,716 23,634 3.50 90,220 23,633 requeyah Regional 299,165 307,437										_				
Peach County 84,349 27,413 3.08 80,685 27,513 2.93 81,773 27,562 Piedmont Regional 225,412 164,982 1.37 229,442 168,500 1.36 236,604 172,304 Roddenbery Memorial 66,565 26,110 2.55 58,183 26,318 2.21 60,548 26,509 Stara Hightower Regional 347,446 139,835 2.48 338,212 140,543 2.41 333,046 141,132 Siallia Regional 79,608 52,984 1.50 96,410 53,352 1.81 94,222 53,699 Screven-Jenkins Regional 82,379 23,609 3.49 82,716 23,634 3.50 90,220 23,633 Sequoyah Regional 299,165 307,437 0.97 270,899 313,479 0.86 265,682 320,017 South Georgia Regional 176,698 42,653 4.14 174,512 42,757 4.08 157,766 42,818 Statesboro Regional 208,363														
Redmont Regional 225,412 164,982 1.37 229,442 168,500 1.36 236,604 172,304										1				
Price Mountain Regional 103,879 62,378 1.67 96,763 62,293 1.55 98,488 62,140										2				
Price Mountain Regional 103,879 62,378 1.67 96,763 62,293 1.55 98,488 62,140	Piedmont Regional	225,412	164,982	1.37	229,442	168,500	1.36	236,604	172,304					
Roddenbery Memorial 66,565 26,110 2.55 58,183 26,318 2.21 60,548 26,509 Jara Hightower Regional 347,446 139,835 2.48 338,212 140,543 2.41 333,046 141,132 Satilla Regional 79,608 52,984 1.50 96,410 53,352 1.81 94,222 53,699 Jordeven-Jenkins Regional 82,379 23,609 3.49 82,716 23,634 3.50 90,220 23,633 Jequoyah Regional 299,165 307,437 0.97 270,899 313,479 0.86 265,682 320,017 Jouth Georgia Regional 230,053 134,269 1.71 178,922 42,757 4.08 157,766 42,818 Matesboro Regional 176,698 42,653 4.14 174,512 42,757 4.08 157,766 42,818 Matesboro Regional 208,363 158,190 1.32 203,858 160,486 1.27 202,755 162,951 Thomas County 114,296 </td <td></td> <td></td> <td></td> <td>1.67</td> <td>96,763</td> <td></td> <td>1.55</td> <td>98,488</td> <td>62,140</td> <td></td>				1.67	96,763		1.55	98,488	62,140					
Gara Hightower Regional 347,446 139,835 2.48 338,212 140,543 2.41 333,046 141,132 Jatilla Regional 79,608 52,984 1.50 96,410 53,352 1.81 94,222 53,689 Joreven-Jenkins Regional 82,379 23,609 3.49 82,716 23,634 3.50 90,220 23,633 Jequoyah Regional 299,165 307,437 0.97 270,899 313,479 0.86 265,682 320,017 Jouth Georgia Regional 176,698 42,653 4.14 174,512 42,757 4.08 157,766 42,818 Statesboro Regional 208,363 158,190 1.32 203,858 160,486 1.27 202,755 162,951 Homas County 114,296 46,166 2.48 115,046 46,490 2.47 116,201 46,779 Trive Rivers Regional 161,041 106,324 1.51 160,923 107,476 1.50 143,178 108,684 Vivin Lakes 70,465 <td></td> <td></td> <td></td> <td></td> <td></td> <td></td> <td></td> <td></td> <td></td> <td>:</td>										:				
Satilla Regional 79,608 52,984 1.50 96,410 53,352 1.81 94,222 53,699 Sicreven-Jenkins Regional 82,379 23,603 3.49 82,716 23,634 3.50 90,220 23,633 Sequoyah Regional 299,165 307,437 0.97 270,899 313,479 0.86 266,682 320,017 South Georgia Regional 230,053 134,269 1.71 178,922 135,991 1.32 169,939 137,666 Southwest Georgia Regional 176,698 42,653 4.14 174,512 42,757 4.08 157,766 42,818 Statesborn Regional 203,363 158,199 1.32 203,888 160,486 1.27 202,755 162,951 Homas County 114,296 46,166 2.48 115,046 46,490 2.47 116,201 46,779 True-Harris Regional 240,114 149,121 1.61 243,425 150,468 1.62 243,246 157,50 Toug-Harris Regional <td< td=""><td></td><td></td><td></td><td></td><td></td><td></td><td></td><td></td><td></td><td></td></td<>														
Screven-Jenkins Regional 82,379 23,609 3.49 82,716 23,634 3.50 90,220 23,633										- 4				
Sequoyah Regional 299,165 307,437 0.97 270,899 313,479 0.86 265,682 320,017														
South Georgia Regional 230,053 134,269 1.71 178,922 135,991 1.32 169,939 137,666 Southwest Georgia Regional 176,698 42,653 4.14 174,512 42,757 4.08 157,766 42,818 Statesboro Regional 208,363 158,190 1.32 203,888 160,486 1.27 202,755 162,951 homas County 114,296 46,166 2.48 115,046 46,490 2.47 116,201 46,779 Tree Rivers Regional 240,114 149,121 1.61 243,425 150,468 1.62 243,246 151,750 Toup-Harris Regional 161,041 106,324 1.51 160,933 107,476 1.50 143,178 108,684 Wint Lakes 70,465 46,875 1.50 64,725 47,084 1.37 65,700 47,285 Ucel Remus Regional 296,338 171,443 1.73 318,257 173,377 1.84 298,724 175,404 Vest Georgia Regional														
Southwest Georgia Regional 176,698 42,653 4.14 174,512 42,757 4.08 157,766 42,818 Statesboro Regional 208,363 158,190 1.32 203,858 160,486 1.27 202,755 162,951 Thomas County 114,296 46,166 2.48 115,046 46,490 2.47 116,201 46,779 hree Rivers Regional 240,114 149,121 1.61 243,425 150,468 1.62 243,246 151,750 roup-Harris Regional 161,041 106,324 1.51 160,923 107,476 1.50 143,178 108,684 win Lakes 70,465 46,875 1.50 64,725 47,084 1.37 65,700 47,285 Nole Remus Regional 296,338 171,443 1.73 318,257 173,377 1.84 298,724 175,404 Vest Georgia Regional 734,951 467,577 1.57 838,124 475,537 1.76 831,536 483,794										(
Statesboro Regional 208,363 158,190 1.32 203,858 160,486 1.27 202,755 162,951 homas County 114,296 46,166 2.48 115,046 46,490 2.47 116,201 46,779 Frive Rivers Regional 240,114 149,121 1.61 243,425 150,468 1.62 243,246 151,750 Foup-Harris Regional 161,041 106,324 1.51 160,923 107,476 1.50 143,178 108,684 Wini Lakes 70,465 46,875 1.50 64,725 47,084 1.37 65,700 47,285 Incle Remus Regional 296,338 171,443 1.73 318,257 173,3377 1.84 298,724 175,404 Vest Georgia Regional 734,951 467,577 1.57 838,124 475,537 1.76 831,536 483,794														
Inomas County 114,296 46,166 2.48 115,046 46,490 2.47 116,201 46,779 Fine Rivers Regional 240,114 149,121 1.61 243,425 150,468 1.62 243,246 151,750 froup-Harris Regional 161,041 106,324 1.51 160,923 107,476 1.50 143,178 108,684 vin Lakes 70,465 46,875 1.50 64,725 47,084 1.37 65,700 47,285 Incle Remus Regional 296,338 171,443 1.73 318,257 173,377 1.84 298,724 175,404 Vest Georgia Regional 734,951 467,577 1.57 838,124 475,537 1.76 831,536 483,794	Southwest Georgia Regional	176,698	42,653	4.14	174,512	42,757	4.08	157,766	42,818					
Inomas County 114,296 46,166 2.48 115,046 46,490 2.47 116,201 46,779 Fine Rivers Regional 240,114 149,121 1.61 243,425 150,468 1.62 243,246 151,750 froup-Harris Regional 161,041 106,324 1.51 160,923 107,476 1.50 143,178 108,684 vin Lakes 70,465 46,875 1.50 64,725 47,084 1.37 65,700 47,285 Incle Remus Regional 296,338 171,443 1.73 318,257 173,377 1.84 298,724 175,404 Vest Georgia Regional 734,951 467,577 1.57 838,124 475,537 1.76 831,536 483,794	Statesboro Regional	208,363	158,190	1.32	203,858	160,486	1.27	202,755	162,951					
Three Rivers Regional 240,114 149,121 1.61 243,425 150,468 1.62 243,246 151,750 Troup-Harris Regional 161,041 106,324 1.51 160,923 107,476 1.50 143,178 108,684 win Lakes 70,465 46,875 1.50 64,725 47,084 1.37 65,700 47,285 Jock Remus Regional 296,338 171,443 1.73 318,257 173,377 1.84 298,724 175,404 Vest Georgia Regional 734,951 467,577 1.57 838,124 475,537 1.76 831,536 483,794										2				
froup-Harris Regional 161,041 106,324 1.51 160,923 107,476 1.50 143,178 108,684 win Lakes 70,465 46,875 1.50 64,725 47,084 1.37 65,700 47,285 Incle Remus Regional 296,338 171,443 1.73 318,257 173,377 1.84 298,724 175,404 Vest Georgia Regional 734,951 467,577 1.57 838,124 475,537 1.76 831,536 483,794										1				
win Lakes 70,465 46,875 1.50 64,725 47,084 1.37 65,700 47,285 Incle Remus Regional 296,338 171,443 1.73 318,257 173,377 1.84 298,724 175,404 Vest Georgia Regional 734,951 467,577 1.57 838,124 475,537 1.76 831,536 483,794										_				
Incle Remus Regional 296,338 171,443 1.73 318,257 173,377 1.84 298,724 175,404 Vest Georgia Regional 734,951 467,577 1.57 838,124 475,537 1.76 831,536 483,794					,					ļ .				
Vest Georgia Regional 734,951 467,577 1.57 838,124 475,537 1.76 831,536 483,794										1				
	Incle Remus Regional	296,338		1.73	318,257	173,377	1.84	298,724	175,404	1				
	Vest Georgia Regional	734,951	467,577	1.57	838,124	475,537	1.76	831,536	483,794	1				
										1				
Statewide 16,226,807 10,508,057 1.54 15,580,900 10,637,029 1.46 15,830,423 10,766,121														



e-books Available at Libraries System Detail

•		2017			2018			2019	
Library System	e-books	Population	Per Capita	e-books	Population	Per Capita	e-books	Population	Per Cap
Athens Regional	11,680	228,317	0.05	9,476	230,417	0.04	12,833	232,589	0.
Augusta-Richmond	11,274	205,246	0.05	11,773	206,057	0.06	20,635	206,620	0.
Bartow County	18,787	105,603	0.18	9,308	106,686	0.09	13,361	107,725	0
Bartram Trail Regional	367	33,464	0.01	9,773	33,510	0.29	12,990	33,522	0
Brooks County	0	15,413	0.01	0,770	15,387	0.20	12,000	15,337	
Catoosa County	11,468	67,733	0.17	5,126	68,338	0.08	12,960	68,911	0
Chattahoochee Valley	9,374	236,833	0.17	11,126	238,497	0.05	13,710	239,915	0
			0.04	9,934		0.03			0
Chattooga County	11,226	25,204			25,220		12,833	25,222	
Cherokee Regional	11,226	85,839	0.13	9,476	86,122	0.11	12,833	86,315	C
Chestatee Regional	11,372	56,899	0.20	9,576	57,723	0.17	12,833	58,557	(
Clayton County	3,135	275,079	0.01	10,661	277,793	0.04	27,816	280,140	(
Coastal Plain Regional *	11,226	95,314	0.12	9,476	95,652	0.10	12,849	113,957	(
Cobb County	18,659	754,461	0.02	17,557	763,778	0.02	28,308	772,544	(
Conyers-Rockdale	2,623	91,679	0.03	2,959	92,869	0.03	3,226	94,077	(
Coweta County	6	144,098	0.00	1,373	146,828	0.01	2,457	149,702	(
DeKalb County	10,573	739,002	0.01	14,296	745,417	0.02	19,017	750,778	(
De Soto Trail Regional	0	36,690	-	-	36,630	-	12,833	36,541	(
Dougherty County	12,495	93,315	0.13	9,839	93,401	0.11	13,116	93,393	(
Elbert County	11,226	19,474	0.58	9,476	19,443	0.49	12,833	19,393	
itzgerald-Ben Hill County	11,226	17,868	0.63	11,404	17,956	0.64	12,961	-,,,	
lint River Regional	11,372	266,576	0.04	9,685	268,647	0.04	18,846	270,709	(
orsyth County	10,283	222,640	0.04	18,085	229,449	0.04	386,592	237,439	
ulton County *	216,361	1,052,908	0.03	305,025	1,070,062	0.29	2,987	1,087,425	(
Greater Clarks Hill Regional	6,389	185,410	0.03	16,816		0.29	28,250	192,599	,
			0.03		188,851	0.03			
Gwinnett County	23,393	930,553		25,246	948,365		767	966,881	(
Hall County	670	200,560	0.00	770	203,764	0.00	13,067	207,116	(
Hart County	0	25,809	-	9,495	25,900	0.37	18,462	25,967	(
lenry County	11,249	228,179	0.05	13,306	232,442	0.06	12,833	237,005	(
Houston County	11,226	156,768	0.07	9,476	159,046	0.06	12,833	161,245	(
efferson County	0	16,251	-	-	16,234	-	12,833	16,212	(
Kinchafoonee Regional	82	30,161	0.00	82	29,983	0.00	12,833	29,784	(
ake Blackshear Regional	11,365	73,833	0.15	9,476	73,768	0.13	13,866	73,643	(
ee County	11,647	31,155	0.37	5,150	31,676	0.16	13,091	32,226	(
_ive Oak	7,988	419,173	0.02	12,834	424,710	0.03	12,833	429,993	(
Marshes of Glynn	745	85,202	0.01	9,476	86,126	0.11	22,095	87,023	(
Middle Georgia Regional	1,013	229,977	0.00	14,470	230,542	0.06	12,833	230,861	(
Moultrie-Colquitt County	11,226	48,195	0.23	9,476	48,675	0.19	12,833	49,120	(
Mountain Regional	11,226	57,399	0.20	9,476	57,725	0.16	12,833	58,034	(
Newton County	11,226	110,493	0.10	9,476	112,505	0.08	14,344	114,680	(
Northeast Georgia Regional	13,006	116,091	0.11	10,921	116,860	0.09	14,036	117,638	(
Northwest Georgia Regional	10,000	203,860	0.11	28,698	205,333	0.14	12,833	206,617	
Ocmulgee Regional	11,226	79.044	0.14	20,030	79.057	0.14	12,833	79.035	
Oconee Regional	11,251	89,431	0.14	9,489	89,725	0.11	12,833	89.970	(
								,	
Ohoopee Regional	11,226	78,863	0.14	11,226	79,373	0.14	12,833	79,829	(
Okefenokee Regional	12,541	93,448	0.13	9,476	94,036	0.10	12,833	94,603	(
Peach County	11,226	27,413	0.41	9,476	27,513	0.34	13,658	27,562	(
Piedmont Regional	7,577	164,982	0.05	8,766	168,500	0.05	12,833	172,304	(
Pine Mountain Regional	11,226	62,378	0.18	9,476	62,293	0.15	12,833	62,140	(
Roddenbery Memorial	11,226	26,110	0.43	9,476	26,318	0.36	9,455	26,509	(
Sara Hightower Regional	12,436	139,835	0.09	12,402	140,543	0.09	12,833	141,132	(
Satilla Regional	11,226	52,984	0.21	4,996	53,352	0.09	12,833	53,699	(
Screven-Jenkins Regional	11,226	23,609	0.48	4,997	23,634	0.21	6,508	23,633	(
Sequoyah Regional	4,257	307,437	0.01	5,231	313,479	0.02	12,833	320,017	(
South Georgia Regional	11,226	134,269	0.08	11,404	135,991	0.08	13,057	137,666	(
Southwest Georgia Regional	11,355	42,653	0.27	9,476	42,757	0.22	12,833	42,818	(
Statesboro Regional	11,226	158,190	0.07	9,476	160,486	0.06	12,833	162,951	(
homas County	11,226	46,166	0.24		46,490	-	1,247	46,779	(
hree Rivers Regional	531	149,121	0.00	773	150,468	0.01	12,833	151,750	(
roup-Harris Regional	11,226	106,324	0.00	9,476	107,476	0.01	13,194	108,684	(
roup-Harris Regional win Lakes									
	11,226	46,875	0.24	9,476	47,084	0.20	13,693	47,285	(
Incle Remus Regional	860	171,443	0.01	860	173,377	0.00	5,171	175,404	(
Vest Georgia Regional	4,459	467,577	0.01	4,658	475,537	0.01	12,833	483,794	(
Vorth County	11,226	21,181	0.53	9,476	21,153	0.45	9,476	21,104	(
Statewide	759,615	10,508,057	0.07	860,134	10,637,029	0.08	1,184,592	10,766,121	

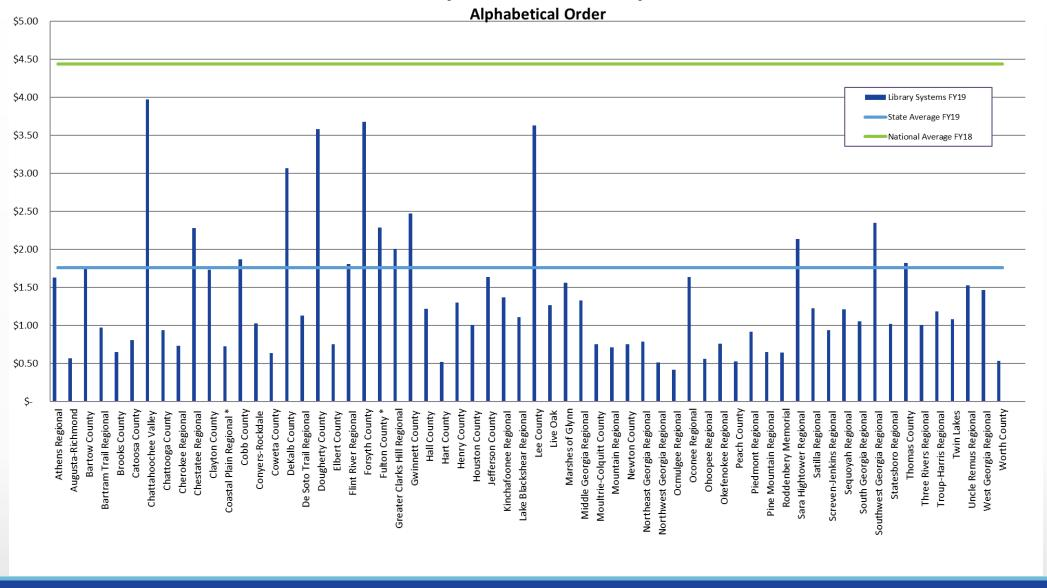
FY2017-19

Materials Expenditures Per Capita FY2019





Materials Expenditures Per Capita FY2019

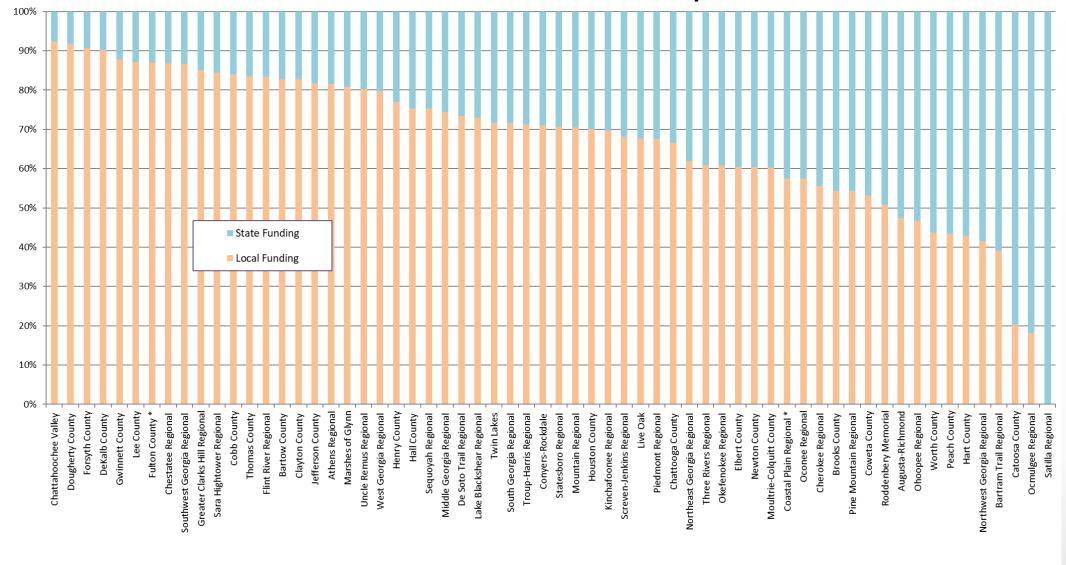


Total Collection Expenditures per Capita System Detail FY2017-19

Library System Athens Regional Augusta-Richmond Bartow County Bartram Trail Regional Brooks County Catoosa County Chattahoochee Valley Chattahoochee Valley Chattahoochee Valley Chattahoochee Valley Chestate Regional Chestatee Regional Clayton County Coastal Plain Regional Cobb County Costate Plain Regional Cobb County De Solo Trail Regional Dougherty County Eibert County Filmt River Regional Fitzgerald-Ben Hill County Filmt River Regional Gowinet County Filmt River Regional Gowinett County Filmt River Regional Gowinett County Filmt River Regional Gowinnett County Hall County Hart County Hart County Hart County Henry County	Material Exp \$346,584 \$304,355 \$222,316 \$45,605 \$10,597 \$115,274 \$790,676 \$43,003 \$56,073 \$105,537 \$105,537 \$507,555 \$96,413 \$1,402,424 \$112,527 \$86,023 \$1,398,447 \$51,283 \$353,231 \$14,767 \$16,146 \$462,095 \$761,113 \$2,502,782 \$191,496 \$2,554,656 \$2270,722 \$8,842	Population 228,317 205,246 115,603 33,464 15,413 25,204 15,413 25,204 85,839 275,079 95,314 19,679 114,098 739,002 36,690 93,315 19,474 17,868 226,576 222,640 1,052,908 155,410 930,553 200,560		\$357,122 \$180,054 \$322,518 \$39,957 \$10,188 \$69,794 \$44,680 \$25,833 \$55,439 \$126,342 \$360,448 \$76,454 \$1,566,176 \$108,012 \$87,707 \$2,311,276 \$41,591 \$34,1518 \$9,696 \$426,993 \$735,449 \$2,371,572 \$2,311,276	Population 230,417 206,057 106,686 33,510 15,337 68,338 238,497 25,220 86,122 57,723 277,793 92,689 146,828 745,417 36,630 93,401 19,443 17,956 268,647 229,449 1,070,062 188,851	Per Capita \$ 1.55 0.87 2.18 1.19 0.66 1.02 3.54 1.02 3.54 2.19 1.30 0.80 2.05 1.16 0.66 3.10 1.14 1.14 3.58 0.75 0.64 1.59 3.21 2.22	Material Exp \$379.069 \$117.860 \$187.731 \$32.629 \$10.052 \$56.058 \$952.744 \$23.785 \$63.419 \$133.487 \$48.304 \$3.305 \$1.448.201 \$2.304.614 \$41.319 \$334.891 \$14.713	206,620 107,725 33,522 15,337 68,911 239,915 25,222 86,315 280,140 113,957 772,544 94,077 149,702 750,778 36,541 93,393 19,393 270,709 237,439 1,087,425	
Athens Regional Augusta-Richmond Bartow County Bartram Trail Regional Brooks County Catoosa County Chattahoochee Valley Chattoopa County Cherokee Regional Chestatee Regional County Coonyers-Rockdale County De Soto Trail Regional Dougherty County Eibert County Fitzgerald-Ben Hill County Fitzgerald-Ben Hill County Fitzgerald-Ben Hill County Fitter Clarks Hill Regional Greater Clarks Hill Regional Greater Clarks Hill Regional Gwinnett County Hall County Hall County Hall County Hall County Hall County Hall County Henry County	\$346,584 \$304,355 \$222,316 \$45,605 \$10,597 \$115,274 \$790,676 \$43,003 \$56,073 \$105,537 \$507,555 \$96,413 \$1,402,424 \$112,527 \$86,023 \$1,398,447 \$14,767 \$16,146 \$462,095 \$761,113 \$2,502,782 \$191,496 \$2,554,656 \$27,722 \$8,846	228,317 205,246 105,603 33,464 15,413 26,833 25,833 25,833 56,899 95,314 754,461 144,098 739,002 36,699 93,315 19,474 17,888 266,576 222,640 1,052,908 185,410 1,052,908 185,410	\$ 1.52 1.48 2.11 1.36 0.69 1.70 3.34 1.71 0.65 1.85 1.85 1.01 1.86 1.23 0.60 2.62 1.40 3.79 0.76 0.90 1.73 3.42 2.38	\$357,122 \$180,054 \$232,518 \$39,957 \$10,188 \$69,784 \$844,680 \$25,833 \$55,439 \$126,342 \$360,448 \$76,454 \$1,566,176 \$108,012 \$87,707 \$2,311,276 \$41,591 \$334,102 \$14,518 \$9,696 \$426,993 \$735,449 \$2,371,572 \$286,630 \$2,231,458	230,417 206,057 106,886 33,510 15,387 68,338 238,497 25,220 86,122 57,723 277,793 92,869 146,828 745,417 36,630 93,401 19,443 11,956 268,647 229,449	\$ 1.55 0.87 2.18 1.19 0.66 1.02 3.54 1.02 0.64 2.19 1.30 0.80 2.05 1.16 0.60 3.10 1.14 3.58 0.75 0.75 0.54 1.92 0.80 0.80 0.80 0.80 0.80 0.80 0.80 0.80 0.80 0.80 0.80 0.80 0.80 0.80 0.80 0.80 0.80 0.80 0.80 0.80 0.80 0.80 0.80 0.80 0.80 0.80 0.80 0.80 0.80 0.80 0.80 0.80 0.80 0.80 0.80 0.80 0.80 0.80 0.80 0.80 0.80 0.80 0.80 0.80 0.80 0.80 0.80 0.80 0.80 0.80 0.80 0.80 0.80 0.80 0.80 0.80 0.80 0.80 0.80 0.80 0.80 0.80 0.80 0.80 0.80 0.80 0.80 0.80 0.80 0.80 0.80 0.80 0.80 0.80 0.80 0.80 0.80 0.80 0.80 0.80 0.80 0.80 0.80 0.80 0.80 0.80 0.80 0.80 0.80 0.80 0.80 0.80 0.80 0.80 0.80 0.80 0.80 0.80 0.80 0.80 0.80 0.80 0.80 0.80 0.80 0.80 0.80 0.80 0.80 0.80 0.80 0.80 0.80 0.80 0.80 0.80 0.80 0.80 0.80 0.80 0.80 0.80 0.80 0.80 0.80 0.80 0.80 0.80 0.80 0.80 0.80 0.80 0.80 0.80 0.80 0.80 0.80 0.80 0.80 0.80 0.80 0.80 0.80 0.80 0.80 0.80 0.80 0.80 0.80 0.80 0.80 0.80 0.80 0.80 0.80 0.80 0.80 0.80 0.80 0.80 0.80 0.80 0.80 0.80 0.80 0.80 0.80 0.80 0.80 0.80 0.80 0.80 0.80 0.80 0.80 0.80 0.80 0.80 0.80 0.80 0.80 0.80 0.80 0.80 0.80 0.80 0.80 0.80 0.80 0.80 0.80 0.80 0.80 0.80 0.80 0.80 0.80 0.80 0.80 0.80 0.80 0.80 0.80 0.80 0.80 0.80 0.80 0.80 0.80 0.80 0.80 0.80 0.80 0.80 0.80 0.80 0.80 0.80 0.80 0.80 0.80 0.80 0.80 0.80 0.80 0.80 0.80 0.80 0.80 0.80 0.80 0.80 0.80 0.80 0.80 0.80 0.80 0.80 0.80 0.80 0.80 0.80 0.80 0.80 0.80 0.80 0.80 0.80 0.80 0.80 0.80 0.80 0.80 0.80 0.80 0.80 0.80 0.80 0.80 0.80 0.80 0.80 0.80 0.80 0.80 0.80 0.80 0.80 0.80 0.80 0.80 0.80 0.80 0.80 0.80 0.80 0.80 0.80 0.80 0.80 0.80 0.80 0.80 0.80 0.80 0.80 0.80 0.80 0.80 0.80 0.80 0.80 0.80 0.80 0.80 0.80 0.80 0.80 0.80 0.80 0.80 0.80 0.80 0.80 0.80 0.80 0.80 0.80 0.80 0.80 0.80 0.80 0.80 0.80 0.80 0.80 0.80 0.80 0.80	\$379,069 \$117,800 \$187,731 \$32,629 \$10,052 \$56,058 \$952,744 \$23,785 \$63,419 \$133,487 \$486,304 \$33,056 \$1,448,201 \$97,110 \$95,911 \$2,304,614 \$41,319 \$334,891 \$14,713	232,589 206,620 107,725 33,522 15,337 68,911 239,915 58,557 72,544 94,077 149,702 750,778 36,541 93,393 19,393 19,393 10,742 10,742 10,742 10,742 11,07,425	\$ 1.1 0.0 0.0 0.0 0.0 0.0 0.0 0.0 1.1 1.1
Athens Regional Augusta-Richmond Bartow County Bartram Trail Regional Brooks County Catoosa County Chattahoochee Valley Chattoopa County Cherokee Regional Chestatee Regional County Coonyers-Rockdale County De Soto Trail Regional Dougherty County Eibert County Fitzgerald-Ben Hill County Fitzgerald-Ben Hill County Fitzgerald-Ben Hill County Fitter Clarks Hill Regional Greater Clarks Hill Regional Greater Clarks Hill Regional Gwinnett County Hall County Hall County Hall County Hall County Hall County Hall County Henry County	\$346,584 \$304,355 \$222,316 \$45,605 \$10,597 \$115,274 \$790,676 \$43,003 \$56,073 \$105,537 \$507,555 \$96,413 \$1,402,424 \$112,527 \$86,023 \$1,398,447 \$14,767 \$16,146 \$462,095 \$761,113 \$2,502,782 \$191,496 \$2,554,656 \$27,722 \$8,846	228,317 205,246 105,603 33,464 15,413 26,833 25,833 25,833 56,899 95,314 754,461 144,098 739,002 36,699 93,315 19,474 17,888 266,576 222,640 1,052,908 185,410 1,052,908 185,410	\$ 1.52 1.48 2.11 1.36 0.69 1.70 3.34 1.71 0.65 1.85 1.85 1.01 1.86 1.23 0.60 2.62 1.40 3.79 0.76 0.90 1.73 3.42 2.38	\$357,122 \$180,054 \$232,518 \$39,957 \$10,188 \$69,784 \$844,680 \$25,833 \$55,439 \$126,342 \$360,448 \$76,454 \$1,566,176 \$108,012 \$87,707 \$2,311,276 \$41,591 \$334,102 \$14,518 \$9,696 \$426,993 \$735,449 \$2,371,572 \$286,630 \$2,231,458	230,417 206,057 106,886 33,510 15,387 68,338 238,497 25,220 86,122 57,723 277,793 92,869 146,828 745,417 36,630 93,401 19,443 11,956 268,647 229,449	\$ 1.55 0.87 2.18 1.19 0.66 1.02 3.54 1.02 0.64 2.19 1.30 0.80 2.05 1.16 0.60 3.10 1.14 3.58 0.75 0.75 0.54 1.92 0.80 0.80 0.80 0.80 0.80 0.80 0.80 0.80 0.80 0.80 0.80 0.80 0.80 0.80 0.80 0.80 0.80 0.80 0.80 0.80 0.80 0.80 0.80 0.80 0.80 0.80 0.80 0.80 0.80 0.80 0.80 0.80 0.80 0.80 0.80 0.80 0.80 0.80 0.80 0.80 0.80 0.80 0.80 0.80 0.80 0.80 0.80 0.80 0.80 0.80 0.80 0.80 0.80 0.80 0.80 0.80 0.80 0.80 0.80 0.80 0.80 0.80 0.80 0.80 0.80 0.80 0.80 0.80 0.80 0.80 0.80 0.80 0.80 0.80 0.80 0.80 0.80 0.80 0.80 0.80 0.80 0.80 0.80 0.80 0.80 0.80 0.80 0.80 0.80 0.80 0.80 0.80 0.80 0.80 0.80 0.80 0.80 0.80 0.80 0.80 0.80 0.80 0.80 0.80 0.80 0.80 0.80 0.80 0.80 0.80 0.80 0.80 0.80 0.80 0.80 0.80 0.80 0.80 0.80 0.80 0.80 0.80 0.80 0.80 0.80 0.80 0.80 0.80 0.80 0.80 0.80 0.80 0.80 0.80 0.80 0.80 0.80 0.80 0.80 0.80 0.80 0.80 0.80 0.80 0.80 0.80 0.80 0.80 0.80 0.80 0.80 0.80 0.80 0.80 0.80 0.80 0.80 0.80 0.80 0.80 0.80 0.80 0.80 0.80 0.80 0.80 0.80 0.80 0.80 0.80 0.80 0.80 0.80 0.80 0.80 0.80 0.80 0.80 0.80 0.80 0.80 0.80 0.80 0.80 0.80 0.80 0.80 0.80 0.80 0.80 0.80 0.80 0.80 0.80 0.80 0.80 0.80 0.80 0.80 0.80 0.80 0.80 0.80 0.80 0.80 0.80 0.80 0.80 0.80 0.80 0.80 0.80 0.80 0.80 0.80 0.80 0.80 0.80 0.80 0.80 0.80 0.80 0.80 0.80 0.80 0.80 0.80 0.80 0.80 0.80 0.80 0.80 0.80 0.80 0.80 0.80 0.80 0.80 0.80 0.80 0.80 0.80 0.80 0.80 0.80 0.80 0.80 0.80 0.80 0.80 0.80 0.80 0.80 0.80 0.80 0.80 0.80 0.80 0.80 0.80 0.80 0.80 0.80 0.80 0.80 0.80 0.80 0.80 0.80 0.80 0.80 0.80 0.80 0.80 0.80 0.80 0.80 0.80 0.80 0.80 0.80 0.80 0.80 0.80 0.80 0.80 0.80 0.80 0.80 0.80 0.80 0.80 0.80 0.80 0.80 0.80 0.80 0.80 0.80 0.80 0.80 0.80 0.80 0.80 0.80 0.80 0.80 0.80 0.80 0.80 0.80 0.80 0.80 0.80 0.80 0.80 0.80 0.80 0.80	\$379,069 \$117,800 \$187,731 \$32,629 \$10,052 \$56,058 \$952,744 \$23,785 \$63,419 \$133,487 \$486,304 \$33,056 \$1,448,201 \$97,110 \$95,911 \$2,304,614 \$41,319 \$334,891 \$14,713	232,589 206,620 107,725 33,522 15,337 68,911 239,915 58,557 72,544 94,077 149,702 750,778 36,541 93,393 19,393 19,393 10,742 10,742 10,742 10,742 11,07,425	\$ 1.1 0.0 0.0 0.0 0.0 0.0 0.0 0.0 1.1 1.1
Augusta-Richmond Bartow County Bartow Trail Regional Brooks County Catoosa County Chatlabochee Valley Chattlooga County Chattlooga County Cherokee Regional Clayton County Coestal Plain Regional Clayton County Cobestale Pagional Clayton County Cobestale Pagional Cobb County Conyers-Rockdale Coweta County DeKalib County De Soto Trail Regional Dougherty County Filtzgerald-Ben Hill County Filtzgerald-Ben Hill County Filtzgerald-Ben Hill County Filtin River Regional Forsyth County Fulton County Foreater Clarks Hill Regional Gwinnett County Hall County Hall County Hall County Hall County Hall County Henry County Henry County Henry County Henry County Henry County	\$304,355 \$222,316 \$45,605 \$10,597 \$115,274 \$790,676 \$43,003 \$56,073 \$105,537 \$507,555 \$96,413 \$1,402,424 \$112,527 \$86,023 \$1,938,447 \$51,283 \$1,402,424 \$112,527 \$6,023 \$1,938,447 \$51,283 \$333,231 \$14,767 \$16,146 \$462,095 \$761,113 \$2,502,782 \$191,496 \$2,554,656 \$270,722 \$8,846	205,246 105,603 33,464 15,413 67,733 25,204 85,839 275,079 95,314 91,679 144,098 739,002 36,690 93,315 117,868 266,576 222,640 117,868 126,540 117,868 126,540 126,540 126,540 126,540 126,540 126,540 126,540 126,540 126,540 126,540 126,540 126,540 126,540 126,540 126,540 126,540 126,540 126,540 126,540 126,540 126,540 126,540 126,540 126,540 126,540 126,540 126,540 126,540 126,540 126,540 126,540 126,540 126,540 126,540 126,540 126,540 126,540 126,540 126,540 126,540 126,540 126,540 126,540 126,540 126,540 126,540 126,540 126,540 126,540 126,540 126,540 126,540 126,540 126,540 126,540 126,540 126,540 126,540 126,540 126,540 126,540 126,540 126,540 126,540 126,540 126,540 126,540 126,540 126,540 126,540 126,540 126,540 126,540 126,540 126,540 126,540 126,540 126,540 126,540 126,540 126,540 126,540 126,540 126,540 126,540 126,540 126,540 126,540 126,540 126,540 126,540 126,540 126,540 126,540 126,540 126,540 126,540 126,540 126,540 126,540 126,540 126,540 126,540 126,540 126,540 126,540 126,540 126,540 126,540 126,540 126,540 126,540 126,540 126,540 126,540 126,540 126,540 126,540 126,540 126,540 126,540 126,540 126,540 126,540 126,540 126,540 126,540 126,540 126,540 126,540 126,540 126,540 126,540 126,540 126,540 126,540 126,540 126,540 126,540 126,540 126,540 126,540 126,540 126,540 126,540 126,540 126,540 126,540 126,540 126,540 126,540 126,540 126,540 126,540 126,540 126,540 126,540 126,540 126,540 126,540 126,540 126,540 126,540 126,540 126,540 126,540 126,540 126,540 126,540 126,540 126,540 126,540 126,540 126,540 126,540 126,540 126,540 126,540 126,540 126,540 126,540 126,540 126,540 126,540 126,540 126,540 126,540 126,540 126,540 126,540 126,540 126,540 126,540 126,540 126,540 126,540 126,540 126,540 126,540 126,540 126,540 126,540 126,540 126,540 126,540 126,540 126,540 126,540 126,540 126,540 126,540 126,540 126,540 126,540 126,540 126,540 126,540 126,540 126,540 126,540 126,540 126,540 126,540 126,540 126,540 126,540 126,540 126,540 126,540 126,540 126,540 126,540 126,540 126,540 126,540 126,540 126,540	1.48 2.11 1.36 0.69 1.70 1.70 3.34 1.71 0.65 1.85 1.85 1.86 1.01 1.86 1.23 0.60 2.62 1.40 3.79 0.76 0.90 1.73 3.42 2.38 1.03 2.75	\$180,054 \$232,518 \$39,957 \$10,188 \$69,784 \$84,680 \$25,833 \$55,439 \$126,342 \$330,448 \$76,454 \$1,556,176 \$108,012 \$87,707 \$2,311,276 \$41,591 \$341,591 \$34,102 \$14,518 \$9,696 \$426,993 \$735,449 \$2,371,572 \$2,371,572 \$2,371,572	206,057 106,686 33,510 15,387 68,338 238,497 25,220 86,122 57,723 277,793 92,662 763,778 92,663 93,401 19,443 17,956 268,674 229,449 1,070,062	0.87 2.18 1.19 0.66 1.02 0.64 1.102 0.64 2.19 1.30 0.80 0.80 0.60 0.60 0.11 1.14 3.58 0.75 0.75 0.75 0.75 0.75 0.75 0.75 0.75	\$117,860 \$187,731 \$32,629 \$10,052 \$56,058 \$952,744 \$23,785 \$63,419 \$133,487 \$486,304 \$33,056 \$1,448,201 \$97,110 \$95,911 \$2,304,614 \$41,319 \$334,891 \$14,713	206,620 107,725 33,522 15,337 68,911 239,915 25,222 86,315 280,140 113,957 772,544 94,077 149,702 750,778 36,541 93,393 19,393 270,709 237,439 1,087,425	0.0 0.0 0.0 0.0 0.0 0.0 0.0 0.0
Bartow County Bartram Trail Regional Bartown Trail Regional Brooks County Catoosa County Chattahoochee Valley Chattoopa County Cherokee Regional Clayton County County County County Constal Plain Regional County Conyers-Rockdale Coweta County Corsyal County Corsyal County Co	\$222,316 \$45,605 \$10,597 \$115,274 \$790,676 \$43,003 \$56,073 \$105,537 \$507,555 \$96,413 \$1,402,424 \$112,527 \$86,023 \$1,938,447 \$51,283 \$151,283 \$151,283 \$151,6146 \$462,095 \$761,113 \$2,502,782 \$191,496 \$2,554,656 \$270,722 \$8,846	105,603 33,464 15,413 67,733 266,833 25,204 85,839 56,899 275,079 95,314 754,461 91,679 144,098 739,002 36,699 93,315 19,474 17,888 266,576 222,640 1,052,908 185,410 930,553	2.11 1.36 0.69 1.70 3.34 1.71 0.65 1.85 1.85 1.01 1.86 1.23 0.60 2.62 1.40 3.79 0.76 0.90 1.73 3.42 2.38 1.03	\$232,518 \$39,957 \$10,188 \$89,784 \$844,680 \$25,833 \$55,439 \$126,342 \$360,448 \$7,6,454 \$1,566,176 \$108,012 \$87,707 \$2,311,276 \$41,591 \$334,102 \$14,518 \$9,866 \$426,993 \$735,449 \$2,371,575 \$286,572 \$286,572 \$286,572 \$286,572 \$286,572 \$286,572 \$286,572 \$286,572 \$286,572 \$286,572 \$286,572 \$286,572 \$286,572 \$286,572 \$286,572 \$286,572 \$286,572 \$286,572 \$286,572 \$286,572 \$286,572 \$286,572 \$286,572 \$286,572 \$286,572 \$286,572 \$286,572 \$286,572 \$286,572 \$286,572 \$286,572 \$286,572 \$286,572 \$286,572 \$286,572 \$286,572 \$286,572 \$286,572 \$286,572 \$286,572 \$286,572 \$286,572 \$286,572 \$286,572 \$286,572 \$286,572 \$286,572 \$286,572 \$286,572 \$286,572 \$286,572 \$286,572 \$286,572 \$286,572 \$286,572 \$286,572 \$286,572 \$286,572 \$286,572 \$286,572 \$286,572 \$286,572 \$286,572 \$286,572 \$286,572 \$286,572 \$286,572 \$286,572 \$286,572 \$286,572 \$286,572 \$286,572 \$286,572 \$286,572 \$286,572 \$286,572 \$286,572 \$286,572 \$286,572 \$286,572 \$286,572 \$286,572 \$286,572 \$286,572 \$286,572 \$286,572 \$286,572 \$286,572 \$286,572 \$286,572 \$286,572 \$286,572 \$286,572 \$286,572 \$286,572 \$286,572 \$286,572 \$286,572 \$286,572 \$286,572 \$286,572 \$286,572 \$286,572 \$286,572 \$286,572 \$286,572 \$286,572 \$286,572 \$286,572 \$286,572 \$286,572 \$286,572 \$286,572 \$286,572 \$286,572 \$286,572 \$286,572 \$286,572 \$286,572 \$286,572 \$286,572 \$286,572 \$286,572 \$286,572 \$286,572 \$286,572 \$286,572 \$286,572 \$286,572 \$286,572 \$286,572 \$286,572 \$286,572 \$286,572 \$286,572 \$286,572 \$286,572 \$286,572 \$286,572 \$286,572 \$286,572 \$286,572 \$286,572 \$286,572 \$286,572 \$286,572 \$286,572 \$286,572 \$286,572 \$286,572 \$286,572 \$286,572 \$286,572 \$286,572 \$286,572 \$286,572 \$286,572 \$286,572 \$286,572 \$286,572 \$286,572 \$286,572 \$286,572 \$286,572 \$286,572 \$286,572 \$286,572 \$286,572 \$286,572 \$286,572 \$286,572 \$286,572 \$286,572 \$286,572 \$286,572 \$286,572 \$286,572 \$286,572 \$286,572 \$286,572 \$286,572 \$286,572 \$286,572 \$286,572 \$286,572 \$286,572 \$286,572 \$286,572 \$286,572 \$286,572 \$286,572 \$286,572 \$286,572 \$286,572 \$286,572 \$286,572 \$286,572 \$286,572 \$286,572 \$286,572 \$286,572 \$286,572 \$286,572 \$286,572 \$286,572 \$286,572 \$286,57	106,686 33,510 15,387 68,338 238,497 25,220 86,122 57,723 277,793 95,652 745,417 36,630 93,401 19,443 17,956 268,647 229,449 1,070,062	2.18 1.19 0.66 1.02 3.54 1.02 0.64 2.19 1.30 0.80 2.05 1.16 0.60 3.10 1.14 3.58 0.75 0.54 1.59 3.21	\$187,731 \$32,629 \$10,052 \$56,058 \$952,744 \$23,785 \$63,419 \$133,487 \$486,304 \$33,056 \$1,448,201 \$97,110 \$95,111 \$2,304,614 \$41,319 \$334,891 \$14,713 \$489,017 \$87,441	107,725 33,522 15,337 68,911 239,915 58,557 280,140 113,957 772,544 94,077 149,702 750,778 36,541 93,393 19,393 270,709 237,439 1,087,425	1. 0. 0. 0. 3.3. 0. 0. 0. 1. 1. 1. 1. 1. 0. 0. 1. 1. 1. 1. 1. 1. 1. 1. 1. 1. 1. 1. 1.
Bartram Trail Regional Prooks County Catoosa County Chattahoochee Valley Chattahoochee Valley Chattooga County Cherchee Regional Chestatee Regional Chestatee Regional Clayton County Coastal Plain Regional Clayton County Coastal Plain Regional Cobe County Coestal Plain Regional Counter Scounty Coestal County DelKalb County De Soto Trail Regional County City County City City County City City County City City County City County City City County City County City City County City City County City City City City City City City Ci	\$45,605 \$10,597 \$115,274 \$790,676 \$43,003 \$56,073 \$105,537 \$507,555 \$96,413 \$1,402,424 \$112,527 \$86,023 \$1,938,447 \$51,283 \$353,231 \$14,767 \$16,146 \$462,095 \$761,113 \$2,502,748 \$1191,496 \$2,554,656 \$27,722	33,464 15,413 67,733 236,833 25,204 85,839 56,899 275,079 95,314 754,461 144,098 739,002 36,699 93,315 19,474 17,888 266,576 222,640 1,052,908 185,410 93,553	1.36 0.69 1.70 3.34 1.71 0.65 1.85 1.85 1.86 1.23 0.60 2.62 1.40 0.76 0.90 1.73 3.42 2.38 1.03 2.75	\$39,957 \$10,188 \$69,784 \$844,680 \$25,833 \$55,439 \$126,342 \$360,448 \$76,454 \$1,566,176 \$108,012 \$87,707 \$2,311,276 \$41,591 \$334,102 \$14,518 \$9,696 \$426,993 \$735,449 \$2,371,572 \$286,630 \$2,134,859	33,510 15,387 68,338 238,497 25,220 86,122 57,723 277,793 95,663 95,663 94,417 36,630 93,401 19,443 11,956 268,647 229,449	1.19 0.66 1.02 3.54 1.02 0.64 2.19 1.30 0.80 2.05 1.16 0.60 3.10 1.14 1.44 3.58 0.75 0.54 1.59 3.52 3.52 3.53 3.54 3.54 3.54 3.54 3.54 3.54 3.54 3.54 3.54 3.54 3.54 3.54 3.54 3.54 3.54 3.54 3.54 3.54 3.54 3.54 3.54 3.54 3.54 3.54 3.54 3.54 3.54 3.54 3.54 3.54 3.54 3.54 3.54 3.54 3.54 3.54 3.54 3.54 3.54 3.54 3.54 3.54 3.54 3.54 3.54 3.54 3.54 3.54 3.54 3.54 3.54 3.54 3.54 3.54 3.54 3.54 3.54 3.54 3.54 3.54 3.54 3.54 3.54 3.54 3.54 3.54 3.54 3.54 3.54 3.54 3.54 3.54 3.54 3.54 3.54 3.54 3.54 3.54 3.54 3.54 3.54 3.54 3.54 3.54 3.54 3.54 3.54 3.54 3.54 3.54 3.54 3.54 3.54 3.54 3.54 3.54 3.54 3.54 3.54 3.54 3.54 3.54 3.54 3.54 3.54 3.54 3.54 3.54 3.54 3.54 3.54 3.54 3.54 3.54 3.54 3.54 3.54 3.54 3.54 3.54 3.54 3.54 3.54 3.54 3.54 3.54 3.54 3.54 3.54 3.54 3.54 3.54 3.54 3.54 3.54 3.54 3.54 3.54 3.54 3.54 3.54 3.54 3.54 3.54 3.54 3.54 3.54 3.54 3.54 3.54 3.54 3.54 3.54 3.54 3.54 3.54 3.54 3.54 3.54 3.54 3.54 3.54 3.54 3.54 3.54 3.54 3.54 3.54 3.54 3.54 3.54 3.54 3.54 3.54 3.54 3.54 3.54 3.54 3.54 3.54 3.54 3.54 3.54 3.54 3.54 3.54 3.54 3.54 3.54 3.54 3.54 3.54 3.54 3.54 3.54 3.54 3.54 3.54 3.54 3.54 3.54 3.54 3.54 3.54 3.54 3.54 3.54 3.54 3.54 3.54 3.54 3.54 3.54 3.54 3.54 3.54 3.54 3.54 3.54 3.54 3.54 3.54 3.54 3.54 3.54 3.54 3.54 3.54 3.54 3.54 3.54 3.54 3.54 3.54 3.54 3.54 3.54 3.54 3.54 3.54 3.54 3.54 3.54 3.54 3.54 3.54 3.54 3.54 3.54 3.54 3.54 3.54 3.54 3.54 3.54 3.54 3.54 3.54 3.54 3.54 3.54 3.54 3.54 3.54 3.54 3.54 3.54 3.54 3.54 3.54 3.54 3.54 3.54 3.54 3.54 3.54 3.54 3.54 3.54 3.54 3.54 3.54 3.54 3.54 3.54 3.54 3.54 3.54 3.54 3.54 3.54 3.54 3.54 3.54 3.54 3.54 3.54 3.54 3.54 3.54 3.54 3.54 3.54 3.54 3.54 3.54 3.54 3.54 3.54 3.54 3.54 3.54 3.54 3.54 3.54 3.54 3.54 3.54 3.54	\$2,629 \$10,052 \$66,058 \$952,744 \$23,785 \$63,419 \$133,487 \$486,304 \$33,056 \$1,448,201 \$97,110 \$95,911 \$2,304,614 \$41,319 \$334,891 \$447,713	33,522 15,337 68,911 239,915 58,537 58,557 772,544 94,077 149,702 750,778 36,541 93,393 19,393 27,799 27,799	0 0 0 0 0 0 0 2 2 1 1 1 0 0 3 3 1 1 1 1 1 1 1 1 1 1 1 1 1
Brooks County Catoosa County Chattahocchee Valley Chattahocchee Valley Chattahocchee Valley Chattahocchee Valley Chattahocchee Regional Chestatee Regional Clayton County Coastal Plain Regional * Cobb County Comyers-Rockdale Coweta County DeKalb County De Soto Trail Regional Dougherty County Eitbert County Fitzgerald-Ben Hill County Fitzgerald-Ben Hill County Filton County Forester Clarks Hill Regional Gwinnett County Hall County Hart County Henry County	\$10,597 \$115,274 \$790,676 \$43,003 \$56,073 \$105,537 \$507,555 \$96,413 \$1,402,424 \$112,527 \$86,023 \$1,938,447 \$51,283 \$1,938,447 \$16,146 \$462,095 \$761,113 \$2,502,782 \$191,496 \$2,554,656 \$270,722 \$8,846	15,413 67,733 226,833 25,204 85,839 275,079 95,314 75,461 91,679 144,098 739,002 36,690 93,315 17,868 266,576 222,640 1,052,948 185,410	0.69 1.70 3.34 1.71 0.65 1.85 1.85 1.86 1.23 0.60 2.62 1.40 3.79 0.76 0.90 1.73 3.42 2.38 1.03 2.75	\$10,188 \$69,784 \$84,680 \$25,833 \$55,439 \$126,342 \$380,448 \$76,454 \$1,556,176 \$108,012 \$87,707 \$2,311,276 \$41,591 \$341,591 \$341,592 \$14,518 \$9,696 \$426,993 \$735,449 \$2,371,572 \$2,86,630 \$2,134,859	15,387 68,338 238,497 25,220 86,122 57,723 277,793 92,869 146,828 745,417 36,630 93,401 19,443 17,956 268,647 229,449	0.66 1.02 3.54 1.02 0.64 1.03 0.80 0.80 0.80 1.16 0.60 3.10 1.14 3.58 0.75 0.75 0.75 0.75 0.75 0.75 0.75	\$10,052 \$56,058 \$952,744 \$23,785 \$63,419 \$133,487 \$486,304 \$83,056 \$1,448,201 \$97,110 \$95,911 \$2,304,614 \$41,319 \$334,891 \$14,713 \$489,017 \$873,441	15,337 68,911 239,915 25,222 86,315 58,557 280,140 113,957 772,544 94,077 149,702 750,778 36,541 93,393 19,393 270,709 237,439 1,087,425	0 0 0 0 0 2 1 1 0 0 3 3 1 1 3 0 0 0 1 1 1 0 0 0 0 0
Catoosa County Chattahoochee Valley Chattooga County Cherokee Regional Chestateee Regional Clayton County Costal Plain Regional Cobb County Costal Plain Regional Cobb County Coryers-Rockdale Coweta County DebKalib County De Soto Trail Regional Dougherty County Elbert County Fitzgerald-Ben Hill County Fitzgerald-Ben Hill County Fitzgerald-Ben Hill Regional Forsyth County Fulton County Fulton County Fulton County Hall County Hall County Hall County Hall County Hall County Hall County Henry County	\$115,274 \$790,676 \$43,003 \$56,073 \$105,537 \$507,555 \$96,413 \$1,402,424 \$112,527 \$86,023 \$1,938,447 \$11,2627 \$14,767 \$16,146 \$462,095 \$761,113 \$2,502,782 \$191,496 \$2,554,666 \$270,722 \$8,846	67,733 236,833 25,204 85,839 56,899 95,314 754,461 91,679 144,098 739,002 36,699 93,315 19,474 17,888 266,576 222,640 1,052,908 185,410	1.70 3.34 1.71 0.65 1.85 1.85 1.01 1.86 1.23 0.60 2.62 1.40 3.79 0.76 0.90 1.73 3.42 2.38 1.03 2.75	\$69,784 \$844,680 \$25,833 \$55,439 \$126,342 \$360,448 \$7,6,454 \$1,566,176 \$108,012 \$87,707 \$2,311,276 \$41,591 \$334,102 \$14,518 \$9,866 \$426,993 \$735,449 \$2,371,572 \$286,630 \$2,134,859	68,388 238,497 25,220 86,122 57,723 95,652 763,778 92,889 146,828 745,417 36,630 93,401 19,443 17,956 268,647 229,449 1,070,062	1.02 3.54 1.02 0.64 2.19 1.30 0.80 2.05 1.16 0.60 3.10 1.14 3.58 0.75 0.54 1.59	\$56,058 \$952,744 \$23,785 \$63,419 \$133,487 \$486,304 \$83,056 \$1,448,201 \$97,110 \$35,111 \$2,304,614 \$41,319 \$334,891 \$14,713 \$489,017 \$873,441 \$2,491,353	68,911 239,915 25,222 86,315 58,557 72,544 94,077 149,702 750,778 36,541 93,393 19,393 270,709 237,439	0 33 0 0 0 1 1 1 0 3 3 1 3 0 0 1 1 1 1 3 0 0 1 1 1 1
Chattahoochee Valley Chattooga County Chattooga County Cherokee Regional Chestatee Regional Clayton County Coastal Plain Regional * Cobb County Conyers-Rockdale Coweta County DeKalb County DeKalb County De Soto Trail Regional Dougherty County Elbert County Fitzgerald-Ben Hill County Fitzgerald-Ben Hill County Fitzgerald-Ben Hill County Forsyth County Forsyth County Fulton County Fulton County Hall County Henry County	\$790,676 \$43,003 \$56,073 \$105,537 \$507,555 \$96,413 \$1,402,424 \$112,527 \$86,023 \$1,338,447 \$51,283 \$353,231 \$14,767 \$16,146 \$462,095 \$761,113 \$2,502,763 \$1191,496 \$2,554,656 \$27,722 \$8,846	236,833 25,204 85,839 56,899 275,079 95,314 754,461 91,679 144,098 93,315 19,474 17,888 266,576 222,640 1,052,908 185,410 930,553 200,556	3.34 1.71 0.65 1.85 1.85 1.01 1.86 1.23 0.60 2.62 1.40 0.76 0.90 1.73 3.42 2.38 1.03 2.75	\$844,680 \$25,833 \$55,439 \$126,342 \$360,448 \$76,454 \$1,566,176 \$108,012 \$87,707 \$2,311,276 \$41,591 \$334,102 \$14,518 \$9,696 \$426,993 \$735,449 \$2,371,572 \$286,630 \$2,134,859	238,497 25,220 86,122 57,723 277,793 95,652 763,778 92,869 146,828 745,417 36,630 93,401 19,443 17,956 268,647 229,449 1,070,082 188,851	3.54 1.02 0.64 2.19 1.30 2.05 1.16 0.60 3.10 1.14 3.58 0.75 0.54 1.59	\$952,744 \$23,785 \$63,419 \$133,487 \$486,304 \$53,056 \$1,448,201 \$97,110 \$55,911 \$2,304,614 \$41,319 \$334,891 \$14,713 \$489,017 \$873,441 \$2,491,353	239,915 25,222 86,315 58,557 280,140 113,957 772,544 94,077 149,702 750,778 36,541 93,393 19,393 270,709 237,439 1,087,425	33 00 00 22 11 11 11 00 33 11 33 00
Chattooga County Cherokee Regional Chestatee Regional Clayton County Coastal Plain Regional Clayton County Cobb County Conyers-Rockdale Coweta County DeKalb County DeSob Trail Regional Dougherty County Elbert County Fitzgerald-Ben Hill County Fitzgerald-Ben Hill County Fitzgerald-Ben Hill County Fitzgerald-Ben Hill County Figure Regional Forsyth County Fulton County Hall County Henry County	\$43,003 \$56,073 \$105,537 \$507,555 \$96,413 \$1,402,424 \$112,527 \$86,023 \$1,938,447 \$51,283 \$353,231 \$14,767 \$16,146 \$462,095 \$761,113 \$2,502,782 \$191,496	25,204 85,839 275,079 95,314 754,461 91,679 144,098 739,002 36,690 93,315 17,868 266,576 222,640 1,052,908 185,410 930,553 200,550	1.71 0.65 1.85 1.85 1.86 1.23 0.60 2.62 1.40 0.76 0.90 1.73 3.42 2.38 1.03 2.75	\$25,833 \$55,439 \$126,342 \$380,448 \$76,454 \$1,566,176 \$108,012 \$87,707 \$2,311,276 \$41,591 \$334,102 \$14,518 \$9,696 \$426,993 \$735,449 \$2,371,572 \$286,630 \$2,134,859	25,220 86,122 57,723 277,793 95,652 763,778 92,869 146,828 745,417 36,630 93,401 19,443 17,956 268,647 229,449 1,070,062 188,851	1.02 0.64 2.19 1.30 0.80 2.05 1.16 0.60 3.10 1.14 3.58 0.75 0.54 1.59 3.21 2.22	\$23,785 \$63,419 \$133,487 \$486,304 \$83,056 \$1,448,201 \$97,110 \$95,911 \$2,304,614 \$41,319 \$334,891 \$14,713 \$489,017 \$873,441 \$2,491,353	25,222 86,315 58,557 280,140 113,957 772,544 94,077 149,702 750,778 36,541 93,393 19,393 270,709 237,439 1,087,425	0 0 0 2 1 1 1 0 0 3 3 3 1 3 0 0
Cherokee Regional Chestatee Regional Clayton County Coastal Plain Regional * Coabb County Coryers-Rockdale Coweta County Dekalb County De Soto Trail Regional Dougherty County Elbert County Fitzgerald-Ben Hill County Fitzgerald-Ben Hill County Fitzgerald-Ben Hill Regional Forsyth County Fulton County * Greater Clarks Hill Regional Gwinnett County Hall County Henry County	\$56,073 \$105,537 \$507,555 \$96,413 \$1,402,424 \$112,527 \$86,023 \$1,938,447 \$51,283 \$353,231 \$14,767 \$16,146 \$462,095 \$761,113 \$2,502,782 \$191,496 \$2,554,656 \$27,722 \$8,846	85,839 56,899 95,314 754,461 91,679 144,098 739,002 36,690 93,315 19,474 17,868 266,576 222,640 1,052,908 185,410 930,553 200,560	0.65 1.85 1.81 1.01 1.86 1.23 0.60 2.62 1.40 3.79 0.76 0.90 1.73 3.42 2.38 1.03 2.75	\$55,439 \$126,342 \$360,448 \$7,6,454 \$1,566,176 \$108,012 \$87,707 \$2,311,276 \$41,591 \$334,102 \$14,518 \$9,666 \$426,993 \$735,449 \$2,371,572 \$286,630 \$2,134,859	86,122 57,723 277,793 95,652 763,778 92,869 146,828 745,417 36,630 93,401 19,443 17,956 268,647 229,449 1,070,062 188,851	0.64 2.19 1.30 0.80 2.05 1.16 0.60 3.10 1.14 3.58 0.75 0.54 1.59 3.21 2.22	\$63.419 \$133.487 \$486,304 \$83.056 \$1,448,201 \$97,110 \$59,911 \$2,304,614 \$41,319 \$334,891 \$14,713 \$489,017 \$873,441 \$2,491,353	86,315 58,557 280,140 113,957 772,544 94,077 149,702 750,778 36,541 93,393 19,393 270,709 237,439 1,087,425	0 2 1 1 0 0 1 1 1 0 3 3 1 3 0 0
Chestatee Regional Clayton County Coastal Plain Regional * Cobb County Conyers-Rockdale Coweta County DeKalb County DeKalb County De Soto Trail Regional Dougherty County Elbert County Fitzgerald-Ben Hill County Hill County Fulton County * Greater Clarks Hill Regional Gwinnett County Hall County Hall County Hall County Hart County Henry County	\$105,537 \$507,555 \$96,413 \$1,402,424 \$112,527 \$86,023 \$1,338,447 \$51,283 \$353,231 \$14,767 \$16,146 \$462,095 \$761,113 \$2,502,782 \$191,496 \$2,554,656 \$270,722	56,899 275,079 95,314 754,461 91,679 144,098 739,002 36,690 93,315 19,474 17,868 266,576 222,640 1,052,908 185,410 930,553 200,560	1.85 1.85 1.81 1.01 1.86 1.23 0.60 2.62 1.40 3.79 0.76 0.90 1.73 3.42 2.38 1.03 2.75	\$126,342 \$380,448 \$76,454 \$1,566,176 \$108,012 \$87,707 \$2,311,276 \$41,591 \$334,102 \$14,518 \$9,696 \$426,993 \$735,449 \$2,371,572 \$286,630 \$2,134,859	57,723 277,793 95,652 763,778 92,869 146,828 745,417 36,630 93,401 19,443 17,956 268,647 29,449 1,070,062	2.19 1.30 0.80 2.05 1.16 0.60 3.10 1.14 3.58 0.75 0.54 1.59 3.21 2.22	\$133,487 \$486,304 \$83,056 \$1,448,201 \$97,110 \$55,911 \$2,304,614 \$41,319 \$334,891 \$14,713 \$489,017 \$873,441 \$2,491,353	58,557 280,140 113,957 772,544 94,077 149,702 750,778 36,541 93,393 19,393 270,709 237,439 1,087,425	22 11 00 11 11 00 33 11 33 00
Clayton County Coastal Plain Regional * Cobb County Conyers-Rockdale Coweta County De Solo Trail Regional Cougherty County Elbert County Elbert County Fitzgerald-Ben Hill County Filler River Regional Corsyth County Futon County Futon County Futon County Futon County Futon County Futon County Hall County Hall County Hall County Hall County Hart County Henry County Henry County	\$507,585 \$96,1402,424 \$112,527 \$86,023 \$1,938,447 \$51,283 \$33,231 \$14,767 \$16,146 \$462,095 \$761,113 \$2,502,782 \$191,496 \$2,554,656 \$270,722 \$8,846	275,079 95,314 754,461 91,679 144,098 739,002 36,690 93,315 19,474 17,868 266,576 222,640 1,052,908 185,410 93,0553 200,560	1.85 1.01 1.86 1.23 0.60 2.62 1.40 3.79 0.76 0.90 1.73 3.42 2.38 1.03 2.75	\$360,448 \$76,454 \$1,566,176 \$108,012 \$87,707 \$2,311,276 \$41,591 \$334,102 \$14,518 \$9,696 \$426,993 \$735,449 \$2,371,572 \$286,630 \$2,134,859	277,793 95,652 763,778 92,869 146,828 745,417 36,630 19,443 17,956 268,647 229,449 1,070,062 188,851	1.30 0.80 2.05 1.16 0.60 3.10 1.14 3.58 0.75 0.54 1.59 3.21 2.22	\$486,304 \$83,056 \$1,448,201 \$97,110 \$95,911 \$2,304,614 \$41,319 \$334,891 \$14,713 \$489,017 \$873,441 \$2,491,353	280,140 113,957 772,544 94,077 149,702 750,778 36,541 93,393 19,393 270,709 237,439 1,087,425	11 11 11 11 11 11 11 11 11 11 11 11 11
Coastal Plain Regional * Cobb County Conyers-Rockdale Coweta County DelKalb County De Soto Trail Regional Coughery County Eibert County Fitzgerald-Ben Hill County Fitzgerald-Ben Hill County Fitzgerald-Ben Hill Regional Corsyth County Futton County Futton County Futton County Hall County Hall County Hall County Hall County Hall County Hall County Hart County Henry County	\$96,413 \$1,402,424 \$112,527 \$86,023 \$1,938,447 \$51,283 \$353,231 \$14,767 \$16,146 \$462,095 \$761,113 \$2,502,782 \$191,496 \$2,554,656 \$27,722 \$8,846	95,314 754,461 91,679 144,098 739,002 36,690 93,315 19,474 17,868 266,576 222,640 1,052,908 185,410 930,553 200,560	1.01 1.86 1.23 0.60 2.62 1.40 3.79 0.76 0.90 1.73 3.42 2.38 1.03 2.75	\$76,454 \$1,556,176 \$108,012 \$87,707 \$2,311,276 \$41,591 \$334,102 \$14,518 \$9,696 \$426,993 \$735,449 \$2,371,572 \$2,86,630 \$2,134,859	95,652 763,778 92,869 146,828 745,417 36,630 93,401 19,443 17,956 268,647 229,449 1,070,062 188,851	0.80 2.05 1.16 0.60 3.10 1.14 3.58 0.75 0.54 1.59 3.21 2.22	\$83,056 \$1,448,201 \$97,110 \$95,911 \$2,304,614 \$41,319 \$334,891 \$14,713 \$489,017 \$873,441 \$2,491,353	113,957 772,544 94,077 149,702 750,778 36,541 93,393 19,393 270,709 237,439 1,087,425	11 3 3 3
Compers-Rockdale Convers-Rockdale Coweta County DeKalb County De Soto Trail Regional Dougherty County Elbert County Fitzgerald-Ben Hill County Fitzgerald-Ben Hill County Forsyth County Fulton County Forseare Clarks Hill Regional Gwinnett County Hall County Hall County Hart County Hart County Henry County	\$1,402,424 \$112,527 \$86,023 \$1,938,447 \$51,283 \$353,231 \$14,767 \$16,146 \$462,095 \$761,113 \$2,502,762 \$191,496 \$2,554,656 \$270,722 \$8,846	754,461 91,679 144,098 739,002 36,690 93,315 19,474 17,868 266,576 222,640 1,052,908 185,410 930,553 200,560	1.86 1.23 0.60 2.62 1.40 3.79 0.76 0.90 1.73 3.42 2.38 1.03 2.75	\$1,566,176 \$108,012 \$87,707 \$2,311,276 \$41,591 \$334,102 \$14,518 \$9,696 \$426,993 \$735,449 \$2,371,572 \$286,630 \$2,134,859	763,778 92,869 146,828 745,417 36,630 93,401 19,443 17,956 268,647 229,449 1,070,062 188,851	2.05 1.16 0.60 3.10 1.14 3.58 0.75 0.54 1.59 3.21 2.22	\$1,448,201 \$97,110 \$95,911 \$2,304,614 \$41,319 \$334,891 \$14,713 \$489,017 \$873,441 \$2,491,353	772,544 94,077 149,702 750,778 36,541 93,393 19,393 270,709 237,439 1,087,425	3 3 3
Conyers-Rockdale Coweta County DeKalb County De Soto Trail Regional Dougherty County Eibert County Fitzgerald-Ben Hill County Fitzgerald-Ben Hill County Fitzgerald-Ben Hill Regional Forsyth County Fulton County Greater Clarks Hill Regional Swinnett County Hall County Hall County Hart County Henry County	\$112,627 \$86,023 \$1,938,447 \$51,283 \$353,231 \$14,767 \$16,146 \$462,095 \$761,113 \$2,502,782 \$191,496 \$2,554,656 \$270,722 \$8,846	91,679 144,098 739,002 36,690 93,315 19,474 17,868 266,576 222,640 1,052,908 185,410 930,553 200,560	1.23 0.60 2.62 1.40 3.79 0.76 0.90 1.73 3.42 2.38 1.03 2.75	\$108,012 \$87,707 \$2,311,276 \$41,591 \$334,102 \$14,518 \$9,696 \$426,993 \$735,449 \$2,371,572 \$286,630 \$2,134,859	92,869 146,828 745,417 36,630 93,401 19,443 17,956 268,647 229,449 1,070,062 188,851	1.16 0.60 3.10 1.14 3.58 0.75 0.54 1.59 3.21 2.22	\$97,110 \$95,911 \$2,304,614 \$41,319 \$334,891 \$14,713 \$489,017 \$873,441 \$2,491,353	94,077 149,702 750,778 36,541 93,393 19,393 270,709 237,439 1,087,425	1 3 3 6
Coweta County DelKalb County De Soto Trail Regional Dougherty County Eibert County Fitzgerald-Ben Hill County Fint River Regional Forsyth County Futton County Futton County Futton County Fareter Clarks Hill Regional Winnett County Hall County Hall County Hart County Henry County	\$86,023 \$1,938,447 \$51,283 \$353,231 \$14,767 \$16,146 \$462,095 \$761,113 \$2,502,782 \$191,496 \$2,554,656 \$270,722 \$8,846	144,098 739,002 36,690 93,315 19,474 17,868 266,576 222,640 1,052,908 185,410 930,553 200,560	0.60 2.62 1.40 3.79 0.76 0.90 1.73 3.42 2.38 1.03 2.75	\$87,707 \$2,311,276 \$41,591 \$334,102 \$14,518 \$9,696 \$426,993 \$735,449 \$2,371,572 \$286,630 \$2,134,859	146,828 745,417 36,630 93,401 19,443 17,956 268,647 229,449 1,070,062 188,851	0.60 3.10 1.14 3.58 0.75 0.54 1.59 3.21 2.22	\$95,911 \$2,304,614 \$41,319 \$334,891 \$14,713 \$489,017 \$873,441 \$2,491,353	149,702 750,778 36,541 93,393 19,393 270,709 237,439 1,087,425	3
DeKalb County De Soto Trail Regional Dougherty County Elbert County Fitzgeraid-Ben Hill County Fitzgeraid-Ben Hill County Fitzgeraid-Ben Hill County Fitzgeraid-Ben Hill County Forsyth County Forsth County Forster Clarks Hill Regional Gwinnett County Hall County Hart County Hart County Henry County	\$1,938,447 \$51,283 \$353,231 \$14,767 \$16,146 \$462,095 \$761,113 \$2,502,782 \$191,496 \$2,554,656 \$270,722 \$8,846	36,690 93,315 19,474 17,868 266,576 222,640 1,052,908 185,410 930,553 200,560	2.62 1.40 3.79 0.76 0.90 1.73 3.42 2.38 1.03 2.75	\$2,311,276 \$41,591 \$334,102 \$14,518 \$9,696 \$426,993 \$735,449 \$2,371,572 \$286,630 \$2,134,859	745,417 36,630 93,401 19,443 17,956 268,647 229,449 1,070,062 188,851	3.10 1.14 3.58 0.75 0.54 1.59 3.21 2.22	\$41,319 \$334,891 \$14,713 \$489,017 \$873,441 \$2,491,353	750,778 36,541 93,393 19,393 270,709 237,439 1,087,425	3 3 3 6 6 6 6 6 6 6 6 6 6 6 6 6 6 6 6 6
Dougherty County Iibert County Iitzgerald-Ben Hill County Iint River Regional Forsyth County Fulton County Foreater Clarks Hill Regional Bwinnett County Hall County Hard County Henry County Henry County	\$353,231 \$14,767 \$16,146 \$462,095 \$761,113 \$2,502,782 \$191,496 \$2,554,656 \$270,722 \$8,846	93,315 19,474 17,868 266,576 222,640 1,052,908 185,410 930,553 200,560	3.79 0.76 0.90 1.73 3.42 2.38 1.03 2.75	\$334,102 \$14,518 \$9,696 \$426,993 \$735,449 \$2,371,572 \$286,630 \$2,134,859	93,401 19,443 17,956 268,647 229,449 1,070,062 188,851	3.58 0.75 0.54 1.59 3.21 2.22	\$334,891 \$14,713 \$489,017 \$873,441 \$2,491,353	93,393 19,393 270,709 237,439 1,087,425	1 3
Elbert County itzgerald-Ben Hill County itzgerald-Ben Hill County ittint River Regional Forsyth County ulton County * Freater Clarks Hill Regional Gwinnett County dall County dart County denry County denry County	\$14,767 \$16,146 \$462,095 \$761,113 \$2,502,782 \$191,496 \$2,554,656 \$270,722 \$8,846	19,474 17,868 266,576 222,640 1,052,908 185,410 930,553 200,560	0.76 0.90 1.73 3.42 2.38 1.03 2.75	\$14,518 \$9,696 \$426,993 \$735,449 \$2,371,572 \$286,630 \$2,134,859	19,443 17,956 268,647 229,449 1,070,062 188,851	0.75 0.54 1.59 3.21 2.22	\$334,891 \$14,713 \$489,017 \$873,441 \$2,491,353	93,393 19,393 270,709 237,439 1,087,425	1
Elbert County itzgerald-Ben Hill County itzgerald-Ben Hill County ittint River Regional Forsyth County ulton County * Freater Clarks Hill Regional Gwinnett County dall County dart County denry County denry County	\$14,767 \$16,146 \$462,095 \$761,113 \$2,502,782 \$191,496 \$2,554,656 \$270,722 \$8,846	19,474 17,868 266,576 222,640 1,052,908 185,410 930,553 200,560	0.90 1.73 3.42 2.38 1.03 2.75	\$14,518 \$9,696 \$426,993 \$735,449 \$2,371,572 \$286,630 \$2,134,859	19,443 17,956 268,647 229,449 1,070,062 188,851	0.75 0.54 1.59 3.21 2.22	\$14,713 \$489,017 \$873,441 \$2,491,353	19,393 270,709 237,439 1,087,425	
Clint River Regional Corsyth County Culton County Culton County Creater Clarks Hill Regional Swinnett County Hall County Hart County Henry County Henry County	\$462,095 \$761,113 \$2,502,782 \$191,496 \$2,554,656 \$270,722 \$8,846	266,576 222,640 1,052,908 185,410 930,553 200,560	1.73 3.42 2.38 1.03 2.75	\$426,993 \$735,449 \$2,371,572 \$286,630 \$2,134,859	268,647 229,449 1,070,062 188,851	1.59 3.21 2.22	\$873,441 \$2,491,353	237,439 1,087,425	
Forsyth County "Unition County" Freater Clarks Hill Regional Swinnett County Hall County Hart County Henry County	\$761,113 \$2,502,782 \$191,496 \$2,554,656 \$270,722 \$8,846	222,640 1,052,908 185,410 930,553 200,560	3.42 2.38 1.03 2.75	\$735,449 \$2,371,572 \$286,630 \$2,134,859	229,449 1,070,062 188,851	3.21 2.22	\$873,441 \$2,491,353	237,439 1,087,425	;
Fulton County * Greater Clarks Hill Regional Swinnett County Hall County Hart County Henry County	\$2,502,782 \$191,496 \$2,554,656 \$270,722 \$8,846	1,052,908 185,410 930,553 200,560	2.38 1.03 2.75	\$2,371,572 \$286,630 \$2,134,859	1,070,062 188,851	2.22	\$2,491,353	1,087,425	
Greater Clarks Hill Regional Gwinnett County Hall County Hart County Henry County	\$191,496 \$2,554,656 \$270,722 \$8,846	185,410 930,553 200,560	1.03 2.75	\$286,630 \$2,134,859	188,851				L :
Gwinnett County Hall County Hart County Henry County	\$2,554,656 \$270,722 \$8,846	930,553 200,560	2.75	\$2,134,859		1.52	£200 0E4		
Hall County Hart County Henry County	\$270,722 \$8,846	200,560					\$386,954		
Hart County Henry County	\$8,846		1.35		948,365	2.25	\$2,390,383	966,881	1 2
lenry County		25,809		\$280,651	203,764	1.38	\$252,216		
	\$248,449		0.34	\$11,766	25,900	0.45	\$13,633	25,967	
	0477.000	228,179	1.09	\$207,532	232,442	0.89	\$309,187		
	\$177,302	156,768	1.13	\$162,180 \$29,348	159,046	1.02	\$162,302		1
lefferson County Kinchafoonee Regional	\$25,036 \$47,551	16,251 30,161	1.54	\$29,348	16,234 29,983	1.81	\$26,599 \$40,947		-
ake Blackshear Regional	\$85,907	73,833	1.16	\$83,167	73,768	1.13	\$81,683		٠.
ee County	\$98,893	31,155	3.17	\$99,360	31,676	3.14	\$117,018		
ive Oak	\$604,870	419,173	1.44	\$438,890	424,710	1.03	\$544,662		
Marshes of Glynn	\$100,416	85,202	1.18	\$103,346	86,126	1.20	\$135,908		
Middle Georgia Regional	\$188,502	229,977	0.82	\$243,148	230,542	1.05	\$306,925		
Moultrie-Colquitt County	\$102,131	48,195	2.12	\$79,712	48,675	1.64	\$37,084		
Mountain Regional	\$57,736	57,399	1.01	\$55,951	57,725	0.97	\$41,466		
lewton County	\$140,544	110,493	1.27	\$84,280	112,505	0.75	\$86,814		(
Iortheast Georgia Regional	\$121,745	116,091	1.05	\$98,895	116,860	0.85	\$92,819	117,638	
Northwest Georgia Regional	\$92,483	203,860	0.45	\$91,700	205,333	0.45	\$106,101	206,617	
Ocmulgee Regional	\$57,790	79,044	0.73	\$39,274	79,057	0.50	\$32,939	79,035	
Oconee Regional	\$170,176	89,431	1.90	\$149,185	89,725	1.66	\$147,705		
Ohoopee Regional	\$31,663	78,863	0.40	\$32,980	79,373	0.42	\$44,968		(
Okefenokee Regional	\$84,238	93,448	0.90	\$74,465	94,036	0.79	\$72,336		
Peach County	\$38,718	27,413	1.41	\$15,709	27,513	0.57	\$14,604		
Piedmont Regional	\$235,911	164,982	1.43	\$140,675	168,500	0.83	\$159,025		
ine Mountain Regional	\$39,367	62,378	0.63	\$43,622	62,293	0.70	\$40,719		
Roddenbery Memorial	\$42,209	26,110	1.62	\$20,362	26,318	0.77	\$17,164		
Sara Hightower Regional	\$321,768	139,835	2.30	\$327,661	140,543	2.33	\$302,029		- :
Satilla Regional	\$73,503	52,984	1.39	\$63,338	53,352	1.19	\$66,110		
Screven-Jenkins Regional	\$25,780	23,609 307,437	1.09 0.97	\$20,346 \$345,515	23,634 313,479	0.86 1.10	\$22,250	23,633 320,017	-
Sequoyah Regional	\$297,533 \$135,280	134,269	1.01	\$345,515 \$77,200	135,991	0.57	\$389,317 \$145,531	137,666	
South Georgia Regional Southwest Georgia Regional	\$135,280	42,653	2.80	\$103,015	42,757	2.41	\$145,531	42,818	
Statesboro Regional	\$147,542	158,190	0.93	\$103,015	160,486	0.97	\$100,677		
Thomas County	\$99,887	46,166	2.16	\$98,322	46,490	2.11	\$85,252		
Three Rivers Regional	\$113,686	149,121	0.76	\$165,478	150,468	1.10	\$153,503		
roup-Harris Regional	\$131,157	106,324	1.23	\$137,911	107,476	1.10	\$128,989		<u> </u>
win Lakes	\$52,879	46,875	1.13	\$42,769	47,084	0.91	\$51,250		
Incle Remus Regional	\$260,280	171,443	1.52	\$191,513	173,377	1.10	\$267,961	175,404	
Vest Georgia Regional	\$640,841	467,577	1.37	\$652,800	475,537	1.37	\$710,055		
Vest Georgia Regional Vorth County	\$20,270	21,181	0.96	\$13,436	21,153	0.64	\$11,248		
Statewide	\$ 18,602,150	10,508,057		\$ 17,822,176	10,637,029		\$ 18,979,724		



Ratio of Local to State Funds Used to Purchase Library Materials in FY2019





Ratio of Local to State Funds for the Purchase of Library Materials System Detail FY2019

Ratio	of Local to State I	o Purchase Libra	chase Library Materials in FY2019						
	Local Funds for	% Local Exp of	State Funds for	% State Exp of	Local + State Funds				
Library System	Library Materials	Materials	Library Materials	Materials	for Library Materials	% Sum			
Athens Regional	\$309,293	81.6%	\$69,776.00	18.4%	\$379,069.00	100%			
Augusta-Richmond	\$55,874	47.4%	\$61,986	52.6%	117,860.00	100%			
Bartow County	\$155,413	82.8%	\$32,318.00	17.2%	187,731.00	100%			
Bartram Trail Regional	\$12,747	39.1%	\$19,882.00	60.9%	32,629.00	100%			
Brooks County	\$5,451	54.2%	\$4,601.00	45.8%	10,052.00	100%			
Catoosa County	\$11,423	20.4%	\$44,635.00	79.6%	56,058.00	100%			
Chattahoochee Valley	\$880,769	92.4%	\$71,975.00	7.6%	952,744.00	100%			
Chattooga County	\$15,651	66.5%	\$7,884	33.5%	23,535.00	100%			
Cherokee Regional	\$32,599	55.6%	\$26,053.00	44.4%	58,652.00	100%			
Chestatee Regional	\$115,920	86.8%	\$17,567.00	13.2%	133,487.00	100%			
Clayton County	\$402,262	82.7%	\$84,042	17.3%	486,304.00	100%			
Coastal Plain Regional *	\$46,052	57.5%	\$34,088	42.5%	80,140.00	100%			
Cobb County	\$1,215,302	84.0%	\$231,764.00	16.0%	1,447,066.00	100%			
Conyers-Rockdale	\$68,887	70.9%	\$28,223	29.1%	97,110.00	100%			
Coweta County	\$51,000	53.2%	\$44911	46.8%	95,911.00	100%			
DeKalb County	\$2,077,707	90.2%	\$225,233	9.8%	2,302,940.00	100%			
De Soto Trail Regional	\$30,357	73.5%	\$10,962.00	26.5%	41,319.00	100%			
Dougherty County	\$306,873	91.6%	\$28,018.00	8.4%	334,891.00	100%			
Elbert County	\$8,895	60.5%	\$5,818.00	39.5%	14,713.00	100%			
Flint River Regional	\$407,804	83.4%	\$81,213	16.6%	489,017.00	100%			
orsyth County	\$791,508	90.6%	\$81,933	9.4%	873,441.00	100%			
Fulton County *	\$2,165,125	86.9%	\$326,228	13.1%	2,491,353.00	100%			
Greater Clarks Hill Regional	\$329,175	85.1%	\$57,779	14.9%	386,954.00	100%			
Swinnett County	\$2,100,319		\$290,064.00	12.1%	2,390,383.00	100%			
Hall County	\$190,081	75.4%	\$62,135.00	24.6%	252,216.00	100%			
Hart County	\$5,843	42.9%	\$7,790.00	57.1%	13,633.00	100%			
Henry County	\$238,085	77.0%	\$71,102.00	23.0%	309,187.00	100%			
Houston County	\$113,879	70.2%	\$48,423.00	29.8%	162,302.00	100%			
lefferson County	\$21,735	81.7%	\$4,864.00	18.3%	26,599.00	100%			
Kinchafoonee Regional	\$28,532	69.7%	\$12,415.00	30.3%	40,947.00	100%			
ake Blackshear Regional	\$59,590	73.0%	\$22,093.00	27.0%	81,683.00	100%			
ee County	\$101,851	87.0%	\$15,167.00	13.0%	117,018.00	100%			
ive Oak	\$368,356	67.6%	\$176,306.00	32.4%	544,662.00	100%			
Marshes of Glynn	\$109,801	80.8%	\$26,107.00	19.2%	135,908.00	100%			
Middle Georgia Regional	\$228,504	74.4%	\$78,421	25.6%	306,925.00	100%			
Moultrie-Colquitt County	\$22,348	60.3%	\$14,736	39.7%	37,084.00	100%			
Mountain Regional	\$41,466	70.4%	\$17,410	29.6%	58,876.00	100%			
Newton County	\$52,410	60.4%	\$34,404	39.6%	86,814.00	100%			
Northeast Georgia Regional	\$57,528	62.0%	\$35,291.00	38.0%	92,819.00	100%			
Northwest Georgia Regional	\$44,116	41.6%	\$61,985	58.4%	106,101.00	100%			
Ocmulgee Regional	\$5,782	18.2%	\$26,050.00	81.8%	31,832.00	100%			
Oconee Regional	\$84,851	57.4%	\$62,854.00	42.6%	147,705.00	100%			
Ohoopee Regional	\$21,019	46.7%	\$23,949.00	53.3%	44,968.00	100%			
Okefenokee Regional	\$43,955	60.8%	\$28,381.00	39.2%	72,336.00	100%			
Peach County	\$6,335	43.4%	\$8,269.00	56.6%	14,604.00	100%			
Piedmont Regional	\$107,334	67.5%	\$51,691.00	32.5%	159,025.00	100%			
Pine Mountain Regional	\$22,077	54.2%	\$18,642.00	45.8%	40,719.00	100%			
Roddenbery Memorial	\$8,239	50.9%	\$7,953.00	49.1%	16,192.00	100%			
Sara Hightower Regional	\$255,085	84.5%	\$46,944.00	15.5%	302,029.00	100%			
Satilla Regional	\$0	0.0%	\$16,110.00	100.0%	16,110.00	100%			
Screven-Jenkins Regional	\$15,160	68.1%	\$7,090	31.9%	22,250.00	100%			
Sequoyah Regional	\$293,312	75.3%	\$96,005.00	24.7%	389,317.00	100%			
South Georgia Regional	\$104,231	71.6%	\$41,300.00	28.4%	145,531.00	100%			
Southwest Georgia Regional	\$86,783	86.7%	\$13,269.00	13.3%	100,052.00	100%			
Statesboro Regional	\$117,742	70.7%	\$48,885.00	29.3%	166,627.00	100%			
Thomas County	\$71,218	83.5%	\$14,034.00	16.5%	85,252.00	100%			
Three Rivers Regional	\$93,440	60.9%	\$60,063.00	39.1%	153,503.00	100%			
roup-Harris Regional	\$91,879	71.2%	\$37,110.00	28.8%	128,989.00	100%			
win Lakes	\$35,864	71.7%	\$14,186	28.3%	50,050.00	100%			
Jncle Remus Regional	\$215,340	80.4%	\$52,621	19.6%	267,961.00	100%			
Vest Georgia Regional	\$565,538	79.6%	\$144,517.00	20.4%	710,055.00	100%			
Worth County	\$4,917	43.7%	\$6,331	56.3%	11,248.00	100%			
Statewide	15,530,632.00	82.0%	3,401,856.00	18.0%	18,932,488.00	100%			
JIGIEWIUE	13.330.032.00	04.070	3.401.000.00	10.070	10.932.400.00	10070			



Staff Expenditures and Total Library Expenditures

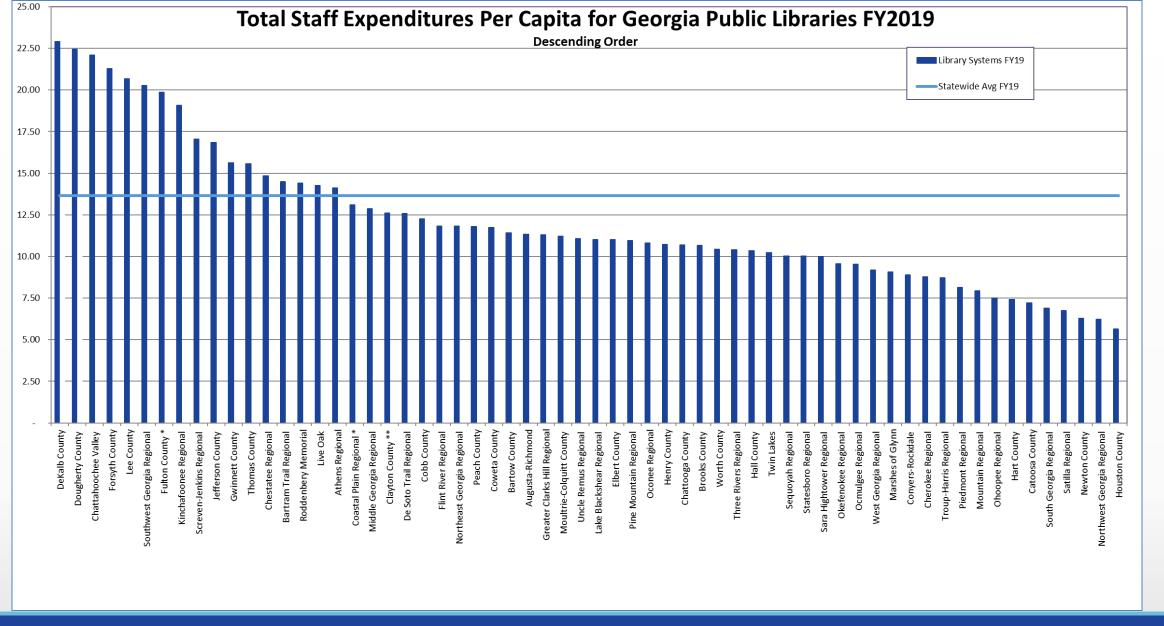
Per Capita Expenditures for Staff in Georgia Public Libraries

- Georgia public libraries spent an average of \$13.66 per capita for staff in FY2019, an increase of 1% over the FY2018 average of \$13.55.
- The 62 library systems in Georgia with ranged from \$5.64 to \$22.35 per capita for staff expenditures.
- The majority (68%) of Georgia public library systems spent less than the state average per capita of \$13.66 for staff salaries, wages, and benefits.
- While Georgia ranked 49th in the nation in FY2018 for per capita staff spending, Georgia ranked 9th among the states at almost 72% when viewing staff salaries and benefits as a percent of all operating expenditures of public libraries.

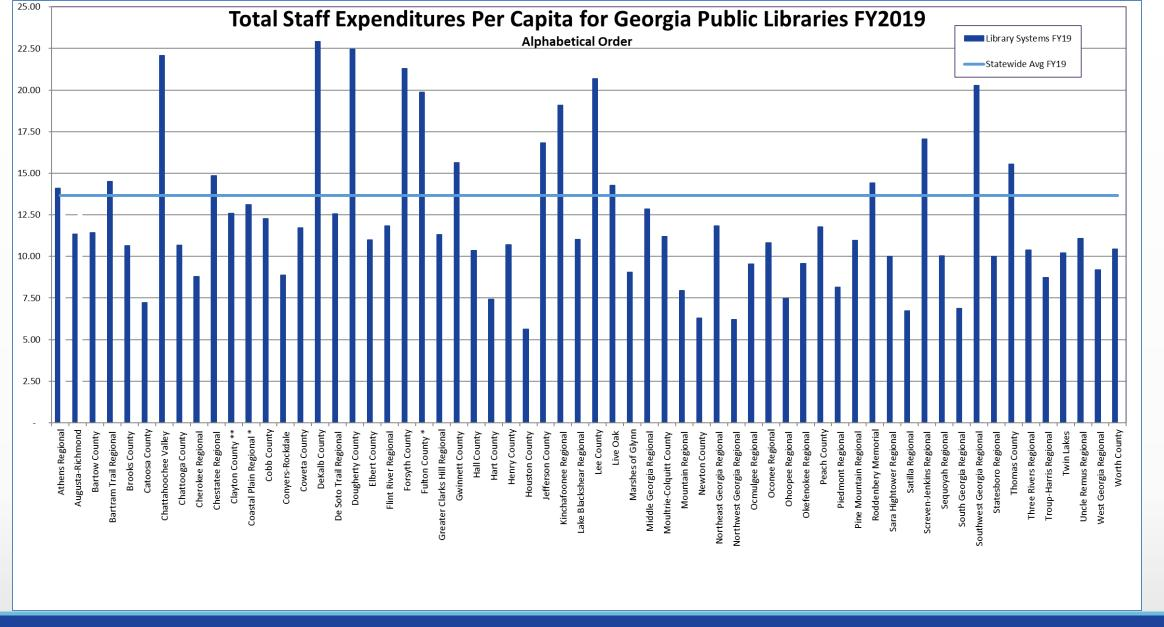
Total Library Expenditures (includes Staff, Materials, and Other Operating Expenditures)

- Georgia public libraries spent an average of \$19.18 per capita on operating expenditures in FY2019, a 1.7%% increase from the FY18 operating expenditure of \$18.85.
- On a per capita basis, all public library systems spent less in FY2019 than the FY2018 national average of \$40.75.
- 32% of Georgia's public library systems spent more per capita than the state average of \$19.18 in FY2019.
- Georgia ranked 49th in the United States for public library total operating expenditures per capita in FY2019.







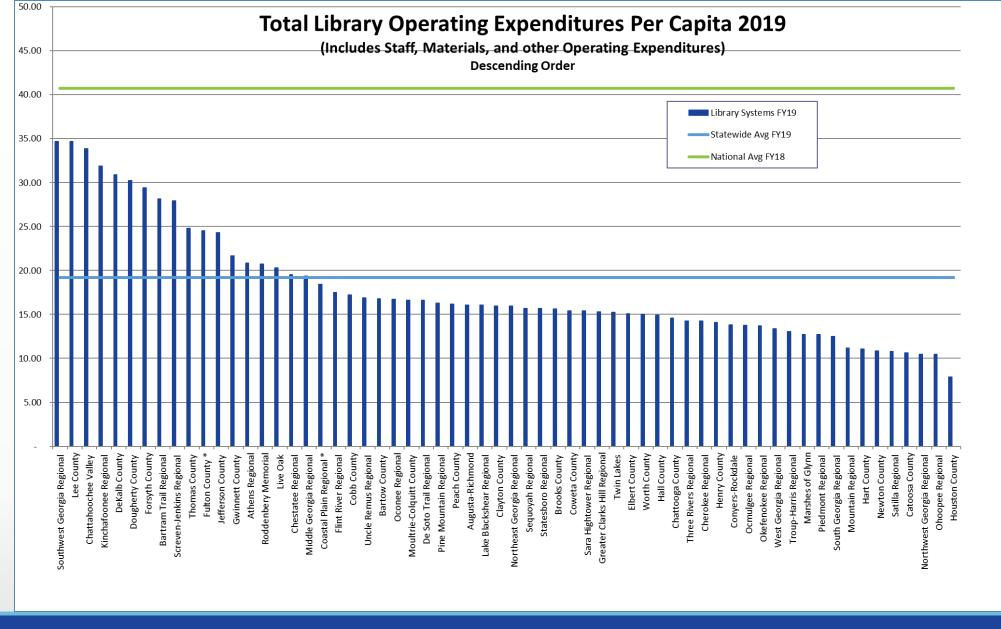




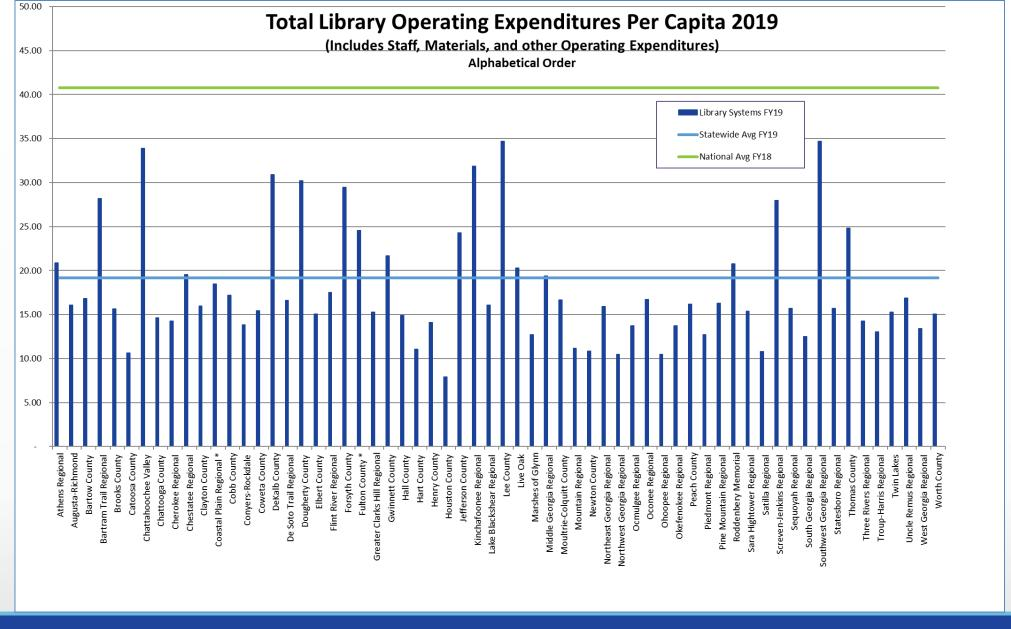
Total Staff Expenditures per Capita System Detail FY2017-19

	penditure (Sai		enerits) P	er	r Capita in Georgia Public Libraries								
	C+-#	2017			C4-#	2018			C4-#	2019			
Library System	Staff Expenditures	Population	Per Capita		Staff Expenditures	Population	Per Capita		Staff Expenditures	Population	Per Capita		
Library System Athens Regional	\$ 3,015,283	228,317	13.21		\$ 3,205,794	230,417	13.91	_	3,282,006	232,589	Per Capita		
Augusta-Richmond	2,191,473	205,246	10.68		2,395,762	206,057	11.63		2,340,831	206,620	11.33		
Bartow County	1,204,731	105,603	11.41		1,228,757	106,686	11.52		1,231,281	107,725	11.43		
Bartram Trail Regional	514,476	33,464	15.37		523,360	33,510	15.62		485,836	33,522	14.49		
Brooks County	144,745	15,413	9.39		159,714	15,387	10.38		163,445	15,337	10.66		
Catoosa County	481,543	67,733	7.11		493,798	68,338			497,317	68,911	7.22		
Chattahoochee Valley	4,751,118	236,833	20.06		4,949,843	238,497	20.75		5,298,311	239,915	22.08		
Chattooga County	269,646	25,204	10.70		263,541	25,220			269,541	25,222	10.69		
Cherokee Regional	724,583	85,839	8.44		725,350	86,122	8.42		757,600	86,315	8.78		
Chestatee Regional	762,341	56,899	13.40		816,032	57,723	14.14		869,894	58,557	14.86		
Clayton County **	6,242,628	275,079	22.69		3,343,121	277,793	12.03		3,530,093	280,140	12.60		
Coastal Plain Regional *	1,241,227	95,314	13.02		1,318,098	95,652	13.78		1,492,482	113,957	13.10		
Cobb County	8,583,943	754,461	11.38		9,768,874	763,778			9,474,031	772,544	12.26		
Conyers-Rockdale	842,496	91,679	9.19		867,230	92,869	9.34		836,128	94,077	8.89		
Coweta County	1,793,868	144,098	12.45		1,722,049	146,828	11.73		1,755,137	149,702	11.72		
DeKalb County	14,777,483	739,002	20.00		15,905,338	745,417			17,200,043	750,778	22.91		
De Soto Trail Regional	435,483	36,690	11.87		439,949	36,630			459,215	36,541	12.57		
Dougherty County	1,997,686	93,315	21.41		2,265,713	93,401	24.26		2,096,358	93,393	22.45		
Elbert County	207,149	19,474	10.64		212,126	19,443			213,404	19,393	11.00		
Fitzgerald-Ben Hill County	325,359	17,868	18.21		275,769	17,956	15.36		2 202 425	270 700	44.00		
Flint River Regional Forsyth County	3,133,847 4,373,872	266,576 222,640	11.76 19.65		3,197,482 4,770,504	268,647 229,449	11.90 20.79		3,203,125 5,055,025	270,709 237,439	11.83 21.29		
Fulton County *	21,319,017	1,052,908	19.65		4,770,504 21,799,850	1,070,062	20.79		21,607,295	1,087,425	19.87		
Greater Clarks Hill Regional	1,883,359	185,410	10.16		1,958,755	188,851	10.37		2,176,256	192,599	11.30		
Gwinnett County	14,000,521	930,553	15.05		14,394,999	948,365	15.18	_	15,113,998	966,881	15.63		
Hall County	2,001,003	200,560	9.98		2,065,905	203,764	10.14		2,144,450	207,116	10.35		
Hart County	200,221	25,809	7.76		184,587	25,900			192,725	25,967	7.42		
Henry County	2,140,106	228,179	9.38		2,416,913	232,442	10.40		2,538,114	237,005	10.71		
Houston County	874,560	156,768	5.58		909,119	159,046			909,497	161,245	5.64		
Jefferson County	268,246	16,251	16.51		285,608	16,234	17.59		272,926	16,212	16.84		
Kinchafoonee Regional	537,527	30,161	17.82		556,656	29,983			568,425	29,784	19.08		
Lake Blackshear Regional	817,958	73,833	11.08		818,134	73,768	11.09		811,760	73,643	11.02		
Lee County	633,529	31,155	20.33		619,422	31,676	19.55		666,637	32,226	20.69		
Live Oak	6,953,229	419,173	16.59		6,272,807	424,710	14.77		6,137,627	429,993	14.27		
Marshes of Glynn	685,078	85,202	8.04		698,754	86,126	8.11		788,090	87,023	9.06		
Middle Georgia Regional	2,707,008	229,977	11.77		3,037,094	230,542	13.17		2,967,880	230,861	12.86		
Moultrie-Colquitt County	498,846	48,195	10.35		510,693	48,675			550,595	49,120	11.21		
Mountain Regional	828,784	57,399	14.44		814,642	57,725			460,462	58,034	7.93		
Newton County	698,455	110,493	6.32		710,499	112,505			721,979	114,680	6.30		
Northeast Georgia Regional	1,387,760	116,091	11.95		1,465,393	116,860		_	1,391,458	117,638	11.83		
Northwest Georgia Regional	1,251,462 758,282	203,860 79,044	6.14 9.59		1,303,114 785,884	205,333 79,057	6.35 9.94		1,284,992 753,898	206,617 79,035	6.22 9.54		
Ocmulgee Regional Oconee Regional	944,693	89,431	10.56		949,414	89,725			973,568	89,970	10.82		
Ohoopee Regional	566,493	78,863	7.18		572,500	79,373	7.21	í	598,104	79,829	7.49		
Okefenokee Regional	777,288	93,448	8.32		808,094	94,036			904,387	94,603	9.56		
Peach County	331,289	27,413	12.09		311,543	27,513	11.32		324,878	27,562	11.79		
Piedmont Regional	1,398,234	164,982	8.48		1,270,335	168,500			1,402,311	172,304	8.14		
Pine Mountain Regional	686,901	62,378	11.01		681,259	62,293		Ī	680,950	62,140	10.96		
Roddenbery Memorial	397,213	26,110	15.21		422,262	26,318			382,261	26,509	14.42		
Sara Hightower Regional	1,372,382	139,835	9.81		1,403,259	140,543			1,411,991	141,132	10.00		
Satilla Regional	376,699	52,984	7.11		374,552	53,352	7.02		361,710	53,699	6.74		
Screven-Jenkins Regional	383,188	23,609	16.23		387,810	23,634	16.41		403,007	23,633	17.05		
Sequoyah Regional	3,011,357	307,437	9.80		3,100,209	313,479			3,208,240	320,017	10.03		
South Georgia Regional	952,628	134,269	7.09		941,231	135,991	6.92		947,331	137,666	6.88		
Southwest Georgia Regional	791,844	42,653	18.56		832,894	42,757	19.48		867,837	42,818	20.27		
Statesboro Regional	1,595,492	158,190	10.09		1,575,119	160,486	9.81		1,631,753	162,951	10.01		
Thomas County	714,868	46,166	15.48		763,706	46,490			727,573	46,779	15.55		
Three Rivers Regional	1,522,089	149,121	10.21		1,633,353	150,468			1,577,676	151,750	10.40		
Troup-Harris Regional	901,475	106,324	8.48		884,329	107,476			947,356	108,684	8.72		
Twin Lakes	441,698	46,875	9.42		464,745	47,084			483,442	47,285	10.22		
Uncle Remus Regional	1,946,742	171,443	11.36		1,998,195	173,377	11.53		1,943,766	175,404	11.08		
West Georgia Regional Worth County	4,169,663	467,577	8.92 10.25		4,123,853	475,537	8.67 10.48		4,443,087	483,794	9.18		
Worth County Statewide	217,159 141,959,323	21,181 10,508,057			221,628 144,177,322	21,153 10,637,029			220,160	21,104 10,766,121	10.43 13.6 6		
NOTE: In FY2017, Clayton County	141,959,323	10,508,057				10,037,029	13.55		147,011,555	10,766,121	13.66		











Total Library Operating Expenditures per Capita

(Includes Staff, Materials, and Other Operating Expenditures)

System Detail

FY2017-19

			2017	. J. Japita i	n Georgia Public	2018				2019	
	_		2017		411.0	2018		ŀ		2019	
		All Operating			All Operating				All Operating		
Library System		Expenditures	Population		Expenditures	Population	Per Capita		Expenditures	Population	
thens Regional		\$4,309,698	228,317	18.88	\$4,631,351	230,417	20.10		\$4,853,025	232,589	
ugusta-Richmond		\$3,198,001	205,246	15.58	\$3,244,699	206,057	15.75		\$3,325,583	206,620	16.
artow County		\$1,824,083	105,603	17.27	\$1,863,218	106,686	17.46		\$1,809,890	107,725	16
artram Trail Regional		\$734,283	33,464	21.94	\$790,156	33,510	23.58		\$944,524	33,522	28
rooks County		\$235,789	15,413	15.30	\$327,462	15,387	21.28		\$239,718	15,337	15
catoosa County		\$787,308	67,733	11.62	\$748,447	68,338	10.95		\$731,205	68,911	10
			236,833	32.06			34.03		\$8,128,361	239,915	33
Chattahoochee Valley		\$7,593,113			\$8,116,783	238,497					
Chattooga County		\$404,607	25,204	16.05	\$370,776	25,220	14.70		\$368,442	25,222	14
herokee Regional		\$1,047,364	85,839	12.20	\$1,199,263	86,122	13.93		\$1,229,234	86,315	
hestatee Regional		\$1,042,291	56,899	18.32	\$1,088,032	57,723	18.85		\$1,144,299	58,557	19
layton County		\$7,247,360	275,079	26.35	\$4,274,962	277,793	15.39		\$4,478,323	280,140	15
oastal Plain Regional *		\$1,697,393	95,314	17.81	\$1,812,350	95,652	18.95		\$2,102,664	113,957	18
obb County		\$11,774,752	754,461	15.61	\$13,242,092	763,778	17.34		\$13,291,982	772,544	1
onyers-Rockdale		\$1,263,790	91,679	13.78	\$1,502,371	92,869	16.18		\$1,299,326	94,077	1:
oweta County		\$2,444,588	144,098	16.96	\$2,435,164	146,828	16.59		\$2,308,491	149,702	
eKalb County		\$18,976,868	739,002	25.68	\$21,268,647	745,417	28.53		\$23,179,421	750,778	3
e Soto Trail Regional		\$650,179	36,690	17.72	\$579,245	36,630	15.81		\$606,970	36,541	16
ougherty County		\$2,751,030	93,315		\$3,032,698	93,401	32.47		\$2,823,355	93,393	30
lbert County		\$278,911	19,474	14.32	\$284,157	19,443	14.61		\$292,244	19,393	1:
tzgerald-Ben Hill County		\$425,220	17,868	23.80	\$380,453	17,956	21.19				
int River Regional		\$4,740,798	266,576	17.78	\$4,623,297	268,647	17.21		\$4,736,553	270,709	1
orsyth County		\$6,117,604	222,640	27.48	\$6,559,795	229,449	28.59		\$6,990,213	237,439	2
Ilton County *		\$27,082,590	1,052,908	25.72	\$27,887,419	1,070,062	26.06		\$26,680,156		
reater Clarks Hill Regional		\$2,587,930	185,410	13.96	\$2,642,708	188,851	13.99		\$2,944,745	192,599	
winnett County		\$19,434,951	930,553	20.89	\$18,921,153	948,365	19.95		\$20,948,682	966,881	2
all County		\$2,825,474	200,560	14.09	\$2,946,024	203,764	14.46		\$3,086,763	207,116	1
art County		\$308,240	25,809	11.94	\$298,926	25,900	11.54		\$286,774	25,967	1
enry County		\$2,887,144	228,179	12.65	\$3,075,892	232,442	13.23		\$3,341,544	237,005	
ouston County		\$1,459,506	156,768	9.31	\$1,364,254	159,046	8.58		\$1,273,296	161,245	
efferson County		\$397,969	16,251	24.49	\$469,839	16,234	28.94		\$394,055	16,212	2
nchafoonee Regional		\$853,568	30,161	28.30	\$829,273	29,983	27.66		\$949,577	29,784	3
ake Blackshear Regional		\$1,175,793	73,833	15.93	\$1,101,868	73,768	14.94		\$1,183,584	73,643	1
ee County		\$1,026,708	31,155	32.95	\$966,196	31,676	30.50		\$1,117,459	32,226	
ve Oak		\$9,771,102	419,173	23.31	\$8,775,466	424,710	20.66		\$8,716,303	429,993	2
arshes of Glynn		\$1,041,489	85,202		\$1,062,237	86,126	12.33		\$1,107,846	87,023	1
		\$4,182,468	229,977	18.19	\$4,649,150	230,542	20.17		\$4,470,196	230,861	
iddle Georgia Regional											1
loultrie-Colquitt County		\$751,773	48,195	15.60	\$709,511	48,675	14.58		\$817,359	49,120	
ountain Regional		\$1,131,812	57,399	19.72	\$1,144,138	57,725	19.82		\$648,309	58,034	1
ewton County		\$1,319,203	110,493	11.94	\$1,213,133	112,505	10.78		\$1,243,941	114,680	1
ortheast Georgia Regional		\$1,897,013	116,091	16.34	\$1,909,492	116,860	16.34		\$1,874,423	117,638	1 1
orthwest Georgia Regional		\$1,763,747	203,860	8.65	\$1,897,282	205,333	9.24		\$2,161,079	206,617	1
cmulgee Regional		\$1,068,730	79,044	13.52	\$1,071,056	79,057	13.55		\$1,086,285	79,035	1
conee Regional		\$1,472,159	89,431	16.46	\$1,467,055	89,725	16.35		\$1,502,580	89,970	
hoopee Regional		\$753,250	78,863	9.55	\$808,976	79,373	10.19		\$834,564	79,829	1
kefenokee Regional		\$1,076,485	93,448	11.52	\$1,178,062	94,036	12.53		\$1,298,460	94,603	1
each County		\$464,711	27,413	16.95	\$435,787	27,513	15.84		\$446,622	27,562	1
edmont Regional		\$2,249,550	164,982	13.64	\$1,954,910	168,500	11.60		\$2,187,364	172,304	1
ne Mountain Regional		\$1,316,887	62,378	21.11	\$984,295	62,293	15.80		\$1,010,535	62,140	
oddenbery Memorial		\$576,265	26,110	22.07	\$590,569	26,318	22.44		\$549,816	26,509	
ara Hightower Regional		\$2,139,200	139,835	15.30	\$2,033,419	140,543	14.47		\$2,172,615	141,132	1
atilla Regional		\$602,622	52,984	11.37	\$657,367	53,352	12.32		\$579,007	53,699	1
creven-Jenkins Regional		\$621,661	23,609	26.33	\$605,312	23,634	25.61		\$660,595	23,633	
equoyah Regional		\$4,113,766	307,437	13.38	\$4,248,960	313,479	13.55		\$5,023,497	320,017	1
outh Georgia Regional		\$1,707,013	134,269	12.71	\$1,396,217	135,991	10.27		\$1,718,825	137,666	
uthwest Georgia Regional		\$1,707,013	42,653	26.78	\$1,390,217	42,757	30.41		\$1,710,025	42,818	
atesboro Regional		\$2,584,516	158,190	16.34	\$2,515,306	160,486	15.67		\$2,555,429	162,951	1
omas County		\$1,195,397	46,166	25.89	\$1,270,060	46,490	27.32		\$1,161,172	46,779	
ree Rivers Regional		\$2,106,597	149,121	14.13	\$2,214,717	150,468	14.72		\$2,161,439	151,750	
oup-Harris Regional		\$1,319,766	106,324	12.41	\$1,424,969	107,476	13.26		\$1,419,075	108,684	1
vin Lakes		\$855,994	46,875		\$681,011	47,084	14.46		\$721,907	47,285	1
ncle Remus Regional		\$3,012,849	171,443	17.57	\$3,031,771	173,377	17.49		\$2,963,720	175,404	1
est Georgia Regional		\$5,664,793	467,577	12.12	\$6,050,707	475,537	12.72		\$6,480,966	483,794	
orth County		\$322,757	21,181	15.24	\$348,723	21,153	16.49		\$317,556	21,104	1
atewide		\$197,810,557.86	10,508,057	18.82	\$200,509,007.00	10,637,029	18.85		\$206,466,774	10,766,121	1 1



ABOUT GEORGIA PUBLIC LIBRARY SERVICE

Georgia Public Library Service empowers libraries to improve the lives of all Georgians.

We provide scalable library technology and services; staff training, consulting, and best practices; grant administration and more to create equity in library experience for patrons, no matter where they live.

Georgia Public Library Service is the state library administrative agency and a unit of the Board of Regents, University System of Georgia.



Key Services of GPLS for Public Libraries

- Represent and advocate for public libraries at the state and national levels
- Administer state and federal grants
- Administer the capital construction and MRR grant programs
- Provide consulting services through phone and email correspondence and on-site and virtual visits
- Provide training for library staff and trustees
- Promote and facilitate resource sharing and strategic partnerships
- Coordinate statewide programs that promote family literacy for children and parents
- Coordinate statewide library statistics
- Provide funding, support, and management of broadband networks statewide
- Provide centralized support and hosting for cloud computing for public access computers
- Provide web-hosting and email hosting
- Administer and support PINES -- The **P**ublic **I**nformation **N**etwork for **E**lectronic **S**ervices, the Georgia public library automation and lending network
- Provide Help Desk support for PINES and technology needs, available via online access and toll-free phone number
- Provide access to GALILEO, both on-site at all libraries and at home for validated patrons
- Administer GLASS, which provides library services and accessible technology for readers whose physical abilities require the use of books and magazines in audio or braille formats
- Support HomePLACE which encourages digitizing primary source collections
- Provide a professional materials collection (suspended during move of this collection)



Expenditures and Staffing of GPLS

- In Fiscal Year 2019, total state funding for Georgia Public Library Service was approximately \$39.4 million, almost 79% of which was distributed directly to public libraries under the state grants program.
- Georgia Public Library Service used 10% of its state budget to fund and coordinate the statewide initiatives of PINES, GLASS, and internet services while 10% was spent on Resource Sharing (GALILEO) and agency operations, including GPLS staff.
- In Fiscal Year 2019, GPLS also administered the IMLS-LSTA State Programs grant expenditures which totaled over \$4.4 million. Funds pay for statewide initiatives such as PINES, GLASS, GALILEO, Georgia HomePLACE, Summer Reading Program, specific grants such as PRIMETIME for early literacy, and agency operations including professional consulting.
- At the end of FY2019, a total of 54 positions were allocated for the Georgia Public Library Service. Only 52 positions were filled, by 48.125 FTEs.
 - GLASS 17.5 FTE
 - PINES, IT, and E-rate 15 FTE
 - Library Development 5.625 FTE
 - Administration and Internal Operations 10 FTE



PINES

- Continued to facilitate resource sharing, with intraPINES loans of 759,323
- Circulated 15,774,409 items in FY19
- Over 1.94 million PINES library cards in use during FY19, with 153,147 new cards issued
- Extended and continued to maintain the PINES integrated library computer system in 53 public library systems and served patrons in all 159 Georgia counties
- Contracted with a courier(book delivery) service among all public library system central
 facilities and University System of Georgia (USG) academic libraries, making the
 collections of these libraries truly a statewide resource.
- Participated in the wider Evergreen community by continuing cooperative software development efforts
- Provided quarterly scheduled training and customized on-demand sessions for the PINES member library systems

General Public Library Support

- Continued to work with libraries and local funding agencies to maintain excellence in services
- Provided continuing support to Friends of Georgia Libraries
- Continued to provide training for library staff and trustees through both instructor-led training on demand and through scholarships to training offered by outside vendors; initiated virtual training during the pandemic
- Provided local strategic planning assistance to public library systems
- Continued to administer and utilize funds provided by the federal Library Services and Technology Act toward the improvement and enhancement of library services in Georgia
- Continued to coordinate, gather, and publish public library statistics for information, decision-making, and advocacy

Planning and Construction

- Consulted with public library stakeholders in the development and implementation of public library design standards
- Continued to work with the Georgia State Financing and Investment Commission in funding for construction and with public libraries in implementation of capital outlay programs
- Coordinated Georgia's public library planning and construction program, a match program assisting in new library construction as well as renovations and additions
- Completed 77 state-funded projects since 2005 with 22 projects in the planning process awaiting awards
- Total grant funding between FY05 and FY219 has been over \$117 million

Youth Services

- In FY2019, helped public libraries strengthen local partnerships with agencies, institutions, businesses, and groups by coordinating LSTA-funded PRIME TIME Family Reading Time® programs at 18 sites in 15 library systems (Chattooga County Library, Chattahoochee Valley Libraries, Cherokee Regional Library System, Coastal Plain Regional Library, Cobb County Public Library System, DeKalb County Public Library, Forsyth County Public Library, Marshes of Glynn Libraries, Middle Georgia Regional Library System, Piedmont Regional Library, Roddenbery Memorial Library System, Southwest Georgia Regional Library System, Three Rivers Regional Library System, Twin Lakes Library System, West Georgia Regional Library)
- 3,138 children and caregivers attended these PRIME TIME programs in FY2019
- In FY19, Georgia's statewide Summer Reading Program enjoyed children's program attendance of 630,210
- Partnered with other agencies, such as Georgia Department of Education, Georgia Humanities, Voices for Georgia's Children, Bright From the Start: Georgia Department of Early Care and Learning, Get Georgia Reading: Campaign for Grade Level Reading, and the Sandra Dunagan Deal Center for Early Language and Literacy, to help strengthen Georgia libraries' youth services programs



GLASS

- Provided library services for the blind and others whose physical abilities require the use of books and magazines in audio format or in braille through Georgia Libraries for Accessible Statewide Services (GLASS), a network of libraries and a central distribution center
- GLASS provided materials to 16,121 registered users across Georgia in FY19
- GLASS circulated (mailed) 285,696 items to eligible enrolled readers in Georgia
- GLASS provided access to digital titles that were downloaded 118,813 times in FY19
- GLASS partnered with the NLS affiliate, Multistate Center East, to fill 28,018 requests for NLS titles not available in the GLASS collection
- Promoted emphasis on outreach and patron services at the local level
- Continued to assist readers with the transition from audio cassette to a digital book and magazine collection
- Recorded books by Georgia authors to be added to the BARD digital download catalog
- Continued a partnership with PINES libraries to enhance service delivery for GLASS patrons
- Continued a partnership with Benetech to provide access to Bookshare, a digital collection of 700,000 titles in accessible formats, lending 11,494 digital files
- Planned and hosted the Georgia Accessibility Conference for Georgia's public libraries to learn and discuss best practices in providing inclusive and accessible library services

Information Technology

- Provided a broadband network managed service layer on behalf of Georgia libraries. Ensured a minimum broadband speed and \$5,165,465 million in Category 1 federal funding through E-Rate application support, including management, contract negotiation, and fiscal and billing reconciliation.
- Hosted and supported over 2,658 cloud-based public access computers across 44 library systems in Georgia.
- Provided hosting and maintenance for GPLS, GDC, and GLASS Atlanta for GSuite, a cloud-based productivity suite with unlimited, fully networked and secure data-file storage.
- In the process of migrating the majority of Georgia's public library systems to GSuite which will result in over 2000 staff accounts across the state. 54 domains and 1775 accounts have been migrated. 412 mailing lists have been migrated or created.
- In the form of workshops, presentations and individual talks, provided outreach featuring technology-related services and programming in order to raise awareness of technology trends and adoptions in public libraries.
- Managed \$2.19 million in state bond funding for technology improvement and upgrades in Georgia public libraries. Assessed technology needs of the libraries and worked with vendors to secure bulk discounts. Processed technology procurement plans and reimbursement packets for payment.
- GPLS launched a new program called Library Initiatives for Funding Technology (LIFT) that supports Georgia public libraries with the planning and management of library technology grants. 7 library systems received application support as part of a pilot program. As a result, the Cherokee Regional Library System was awarded an IMLS Accelerating Promising Practices Grant for \$39,992.00.
- Circulated 7 Technology Loaner Kits, consisting of over 27 pieces of hardware, allowing staff and patron access to emerging and innovative technologies, including virtual reality and 3D printing.
- Content creation and management for clearinghouse of current IT trends and practices: galibtech.georgialibraries.org. Training and reference materials for G Suite managed at this site: gsuite.georgialibraries.org



Communications

- Library News is our agency's flagship publication and our primary vehicle for keeping legislators, county commissioners, municipal leaders, library patrons, trustees, staff and other stakeholders informed of the social, economic and civic impacts that public libraries and their programs have across the state and in their respective communities. There are 5,000 print copy subscribers. Our email marketing continues to grow, with more than 3,000 active subscribers who receive monthly marketing messages, including our Library News magazine. Our average email open rate is 34.5% and average lick rate is 23.2%.
- We increased Facebook likes from 2,900 to 3,500 in the past fiscal year, but more importantly, engagement has increase as measured by total reach of our posts. By targeted marketing on Facebook, we have been able to reach audiences beyond those who "like" our page.
- We averaged 22,000 Twitter impressions per month with spikes up to 37,000 a month during key marketing campaigns.
- Local media also picks up our Library News feature stories, and we had more than 200 local news stories this year.
- We offered two rounds of marketing grants this year, with 10 libraries applying for the first round and 16 for the second round.

Continuing Education and Training

- Hosted a free four-part interactive Leadership Development Training for 30 participants. This training focused on four points: 10 developing leadership accountability, 2) coaching in the workplace, 3) change management, and 4) addressing challenges associated with leadership.
- Awarded over \$1,250 in reimbursement scholarships to support the continuing education of librarians and library staff across the state to help defray costs of attending onsite/online conferences, workshops, and institutes
- Library staff completed at total of 883 training hours
- Collaborated with other state library agencies to provide Georgia libraries with monthly, comprehensive listings of free webinars covering a range of industry-related competencies and subject areas
- Promoted flexible training and continuing education programs in individual library systems by providing public libraries free access to online conferencing platform WebEx

Resource Sharing

- Administered the reciprocal borrowing and lending activity of more than 200 GOLD multitype member libraries resulting in lending 130,045 items and borrowing 113.539 through interlibrary loans during FY19.
- Purchased group access to OCLC Services for all public libraries, including a group catalog, that allows patrons access to resources beyond their library's holdings
- Paid GALILEO resource fees for all 62 public library systems to provide patron access to the statewide virtual library
- Expanded GALILEO resources for public libraries to include History Reference Center
- Purchased group access to the RDA Toolkit for all public libraries
- Provided a vendor-neutral e-book platform for interested libraries



HomePLACE

- In FY19, HomePLACE, a collaboration with the Digital Library of Georgia (DLG), an initiative of GALILEO, funded nearly 84,000 new and converted digitized items and associated metadata records to the DLG, including 82,625 newspaper pages.
- In an FY19 survey of Georgia public libraries that compared local digitization activities to national data gathered by OCLC, Georgia's public libraries slightly outpaced the national average for digitization readiness and completion. In that same survey, libraries reported newspapers, oral histories, and city directories were top digitization priorities.
- In FY19, DLG portals containing Georgia public library primary source content had over 3.1 million total page views, while newspaper portals containing content digitized by HomePLACE had over 4.8 million page views. The item with the most page views in the DLG in FY19 was a nurses' record book from Central State Hospital, owned by the Twin Lakes Library System and digitized through a partnership with Georgia HomePLACE. The second and third most-viewed items were also a HomePLACE-digitized projects.
- Public libraries continued to benefit from the DLG's hub relationship with the Digital Public Library of America (DPLA), with two public library collections in the top-ten most-accessed list of Georgia content in DPLA. Georgia has over 626,000 items represented in the DPLA.

Strategic Partnerships

- GPLS partners with a number of state and private organizations to provide an additional layer of support and opportunities for library communities and build awareness for the state's public libraries. Since 2015, partnership programs have educated and entertained thousands of Georgia residents saving more than \$18 million in direct expenditures and providing hundreds of hours of free programming
- During FY2019, GPLS continued providing activities and programming with many previous partners and added the Berman Museum, Chattahoochee Nature Center, Georgia Sports Hall of Fame, Fox Theatre Institute, Museum of Arts and Sciences in Macon, and the Tubman Museum to the list of partner organizations.

E-rate

- Annually, GPLS funds the internet matching portion cost for all GPLS systems, yielding a net zero cost for internet to each library system.
- In 2019, the GA E-rate Team assisted GPLS library systems in applying for over \$4.6 million in E-rate support. Of that, more than \$267,000 was used to support internal connections/infrastructure projects.
- GA E-rate team has ensured completion of the various filing components for annual E-rate processes. The deadlines for submissions/filings are not daily but they are federally mandated and non-negotiable with staged deadlines for each filing type published in advance of the filing season. The E-rate team maintains a 100% success rate for all participating GPLS systems.



Data Sources

Georgia Public Library Service (GPLS) produced this picture of the 62 public library systems in Georgia using statistical data from a variety of sources, primarily:

- Annual Reports submitted to GPLS from the public library systems for Fiscal Years 2000-2019
- The Institute of Museum and Library Services (IMLS) report, Public Libraries in the United States: Fiscal Year 2018
- Records of projects initiated and completed by GPLS staff.

NOTE: Fiscal Year 2019 data in this report was subject to IMLS review in 2020 during the Public Libraries Survey collection process.

Connect with us!



The views, findings, conclusions or recommendations expressed in this document do not necessarily represent those of the Institute of Museum and Library Services.

